PHASE I ENVIRONMENTAL SITE ASSESSMENT

Subject Property Address

Rosamond Switching Station

Rosamond, CA 93560

Odic Project Number

6364855ESAI

Report Date

5/22/2018

Prepared for

Kim Quinn

POWER Engineers, Inc.

731 E. Ball Road #100

Anaheim, CA 92805

Odic Environmental

Environmental Consulting and Real Estate Due Diligence 3255 Wilshire Blvd. Suite 1510, Los Angeles, CA 90010 888.634.2368, 888.ODICENV, Fax 213-380-0505

Odic Environmental

Environmental Consulting and Real Estate Due Diligence

3255 Wilshire Blvd. Suite 1510, Los Angeles, CA 90010 888.634.2368, 888.ODICENV, Fax 213-380-0505

5/22/2018 Kim Quinn POWER Engineers, Inc. 731 E. Ball Road #100 Anaheim CA 92805

Attached please find our PHASE I ENVIRONMENTAL SITE ASSESSMENT, ("the Report") for the above-mentioned Subject Property. This report has been prepared by Odic for the Client under the professional supervision of the principal and/or senior staff whose seal(s) and signatures appear hereon. Neither Odic, nor any staff member assigned to this investigation has any interest or contemplated interest, financial or otherwise, in the subject or surrounding properties, or in any entity which owns, leases, or occupies the subject or surrounding properties, and has no personal bias with respect to the parties involved.

The assessment was conducted in a manner consistent with the level of care and skill ordinarily exercised by members of the profession, and in accordance with generally accepted practices of other consultants currently practicing in the same locality under similar conditions. No other representation, expressed or implied, and no warranty or guarantee is included or intended. The Report speaks only as of its date, in the absence of a specific written update of the Report, signed and delivered by Odic.

There are no intended or unintended third party beneficiaries to this Report, unless specifically named. Odic is an independent contractor, not an employee of either the issuer or the borrower, and its compensation was not based on the findings or recommendations made in the Report or on the closing of any business transaction. Thank you for the opportunity to prepare this Report, and assist you with this project. Please call us if you have any questions or if we may be of further assistance.

By signing below, Odic declares that, to the best of our professional knowledge and belief, the undersigned meet the definition of an Environmental Professional as defined in §312.10 of 40 CFR 312 and have the specific qualifications based on education, training, and experience to assess a property of the nature, history, and setting of the Subject Property. Odic has developed and performed the all appropriate inquiries in conformance with the standards and practices set forth in 40 CFR Part 312.

Respectfully Submitted,

Mike Miller

Senior Consultant per §312.10 of 40 CFR 312

mutal a tril



CERTIFICATE OF LIABILITY INSURANCE

DATE (MM/DD/YYYY) 3/20/2018

THIS CERTIFICATE IS ISSUED AS A MATTER OF INFORMATION ONLY AND CONFERS NO RIGHTS UPON THE CERTIFICATE HOLDER. THIS CERTIFICATE DOES NOT AFFIRMATIVELY OR NEGATIVELY AMEND, EXTEND OR ALTER THE COVERAGE AFFORDED BY THE POLICIES BELOW. THIS CERTIFICATE OF INSURANCE DOES NOT CONSTITUTE A CONTRACT BETWEEN THE ISSUING INSURER(S), AUTHORIZED REPRESENTATIVE OR PRODUCER, AND THE CERTIFICATE HOLDER.

IMPORTANT: If the certificate holder is an ADDITIONAL INSURED, the policy(ies) must be endorsed. If SUBROGATION IS WAIVED, subject to

	terms and conditions of the policy tificate holder in lieu of such endors						ement on th	is certificate does not c	onfer ri	ghts to the
PROD	ucer Oppen & Co. 2, Inc.				CONTA NAME PHONE	Brenda To		FAX		
VOCO 2 Insurance & Risk Control Services					(A/C, No	o, Ext) 800-740	6-0048	(A/C, No)		
	. Box 793				E-MAIL ADDRESS service@vanoppenco2.com					
leto	on Village WY 83025					INS	URER(S) AFFOR	RDING COVERAGE		NAIC#
					INSURE	RA SCIF				35076
INSUE	LD	ODICE	E-1		INSURE	RB Colony I	nsurance Cor	mpany		39993
	C Environmental, Inc. 5 Wilshire Blvd #1510				INSURE	R C				
	Angeles CA 90010				INSURER D					
					INSURE	RE				
					INSURE	RF				
COV	COVERAGES CERTIFICATE NUMBER: 1167083268 REVISION NUMBER:									
INI	IS IS TO CERTIFY THAT THE POLICIES DICATED. NOTWITHSTANDING ANY RE	QUIF	REME	NT, TERM OR CONDITION	OF AN'	Y CONTRACT	OR OTHER I	DOCUMENT WITH RESPEC	CT TO V	WHICH THIS
	RTIFICATE MAY BE ISSUED OR MAY CLUSIONS AND CONDITIONS OF SUCH) ALL I	HE TERMS,
INSR LTR	TYPE OF INSURANCE		SUBR WVD	POLICY NUMBER		POLICY EFF (MM/DD/YYYY)	POLICY EXP (MM/DD/YYYY)	LIMIT	s	
В	X COMMERCIAL GENERAL LIABILITY	Υ	Υ	PACEP307621		10/21/2017	10/21/2019	EACH OCCURRENCE	\$ 1,000,0	000
	CLAIMS-MADE X OCCUR							DAMAGE TO RENTED PREMISES (Ea occurrence)	\$ 100,00	0
	X CPI (Pollution)							MED EXP (Any one person)	\$ 10 000	

LTR	TYPE OF INSURANCE		INSD	WVD	POLICY NUMBER	(MM/DD/YYYY)	(MM/DD/YYYY)	LIMIT	S
В	Х	CLAIMS-MADE X OCCUR	Y	Y	PACEP307621	10/21/2017	10/21/2019	EACH OCCURRENCE DAMAGE TO RENTED PREMISES (Ea occurrence)	\$ 1,000,000 \$ 100,000
	Х	CPL(Pollution)						MED EXP (Any one person)	\$ 10,000
								PERSONAL & ADV INJURY	\$ 1,000,000
	GEN	I'L AGGREGATE L MIT APPL ES PER:						GENERAL AGGREGATE	\$ 2,000,000
	Х	POLICY PRO- JECT LOC						PRODUCTS - COMP/OP AGG	\$ 2,000,000
		OTHER:							\$
В	AUT	OMOBILE LIABILITY	Υ	Υ	PACEP307621	10/21/2017	10/21/2019	COMBINED SINGLE LIMIT (Ea accident)	\$ 1,000,000
		ANY AUTO						BODILY INJURY (Per person)	\$
		ALL OWNED SCHEDULED AUTOS AUTOS						BODILY INJURY (Per accident)	\$
	Х	HIRED AUTOS X NON-OWNED AUTOS						PROPERTY DAMAGE (Per accident)	\$
									\$
В		UMBRELLA LIAB X OCCUR			EXC307622	10/21/2017	10/21/2018	EACH OCCURRENCE	\$ 4,000,000
	Х	EXCESS LIAB X CLAIMS-MADE						AGGREGATE	\$ 4,000,000
		DED X RETENTION \$ 0						XS GL/CPL/E&O	\$ AL/EL
A		KERS COMPENSATION EMPLOYERS' LIABILITY		Υ	9095492-18	4/1/2018	4/1/2019	X PER OTH-ER	
	ANY	PROPRIETOR/PARTNER/EXECUTIVE CER/MEMBER EXCLUDED?	N/A					E.L. EACH ACC DENT	\$ 1,000,000
	(Man	datory in NH)	,,					E.L. DISEASE - EA EMPLOYEE	\$ 1,000,000
		i, describe under CR PTION OF OPERATIONS below						E.L. DISEASE - POLICY LIMIT	\$ 1,000,000
В	"Clai	essional Liability ms Made" 00 per claim Ded			PACEP307621	10/21/2017	10/21/2019	Each Claim Aggregate Subject to GL Agg	1,000,000 2,000,000

DESCRIPTION OF OPERATIONS / LOCATIONS / VEHICLES (ACORD 101, Additional Remarks Schedule, may be attached if more space is required) **General Information Only**

CERTIFICATE HOLDER	CANCELLATION
	SHOULD ANY OF THE ABOVE DESCRIBED POLICIES BE CANCELLED BEFORE THE EXPIRATION DATE THEREOF, NOTICE WILL BE DELIVERED IN ACCORDANCE WITH THE POLICY PROVISIONS.
General Information Only	AUTHORIZED REPRESENTATIVE

TABLE OF CONTENTS

1.0 INTRODUCTION 3 2.0 PROPERTY DESCRIPTION 9 2.1 Project Information 9 2.2 Property Improvements 9 2.3 Property Cocupants & Use 10 2.4 Municipal Services & Utilities 10 2.5 Physical Setting 10 3.0 PROPERTY RECONNAISSANCE 12 3.1 Limiting Conditions 12 3.2 Property Reconnaissance 12 3.3 Detailed Description of Site Reconnaissance and Environmental Conditions 13 3.4 Current Uses of Adjacent Properties 14 3.5 Non-Scope (Non-ASTM) Considerations 14 4.1 Previous Environmental Reports 18 4.2 Sanborn Map Company Fire Insurance Maps 18 4.3 Historical Applications 18 4.4 Local Street Directories / Historical City Directories 19 4.5 City/County Building Department, Zoning/Land Use, Property Tax Records, Profiles 19 4.6 Historical Topographic Maps 19 4.7 Oil & Gas Maps 19 4.7 Oil & Gas Maps 19 4.7 Property Listing(s) 20 5.0 STANDARD Environmental Records 20 5.1 Procedure	EXECUT	VE SUMMARY	2
2.1 Project Information 9 2.2 Property Improvements 9 2.3 Property Occupants & Use 10 2.4 Municipal Services & Utilities 10 2.5 Physical Setting 10 3.0 PROPERTY RECONNAISSANCE 12 3.1 Limiting Conditions 12 3.2 Property Reconnaissance 12 3.3 Detailed Description of Site Reconnaissance and Environmental Conditions 13 3.4 Current Uses of Adjacent Properties 13 3.5 Non-Scope (Non-ASTM) Considerations 14 4.1 Previous Environmental Reports 18 4.1 Previous Environmental Reports 18 4.1 Previous Environmental Reports 18 4.2 Sanborn Map Company Fire Insurance Maps 18 4.3 Historical Records 18 4.4 Local Street Directories / Historical City Directories 19 4.5 City/County Building Department, Zoning/Land Use, Property Tax Records, Profiles 19 4.5 City County Building Department, Zoning/Land Use, Property Tax Records, Profiles 19	1.0 INTR	ODUCTION	3
2.2 Property Improvements 9 2.3 Property Occupants & Use 10 2.4 Municipal Services & Utilities 10 2.5 Physical Setting 10 3.0 PROPERTY RECONNAISSANCE 12 3.1 Limiting Conditions 12 3.2 Property Reconnaissance 12 3.3 Detailed Description of Site Reconnaissance and Environmental Conditions 13 3.4 Current Uses of Adjacent Properties 14 3.5 Non-Scope (Non-ASTM) Considerations 14 4.0 PROPERTY AND VICINITY HISTORY 18 4.1 Previous Environmental Reports 18 4.2 Sanborn Map Company Fire Insurance Maps 18 4.3 Historical Agrial Photographs 18 4.3 Historical Agrial Photographs 18 4.4 Local Street Directories / Historical City Directories 19 4.5 City/County Building Department, Zoning/Land Use, Property Tax Records, Profiles 19 4.6 Historical Topographic Maps 19 4.7 Oil & Gas Maps 19 4.8	2.0 Pro	PERTY DESCRIPTION	9
2.3 Property Occupants & Use. 10 2.4 Municipal Services & Utilities. 10 2.5 Physical Setting. 10 3.0 PROPERTY RECONNAISSANCE. 12 3.1 Limiting Conditions. 12 3.2 Property Reconnaissance. 12 3.3 Detailed Description of Site Reconnaissance and Environmental Conditions. 13 3.4 Current Uses of Adjacent Properties. 14 3.5 Non-Scope (Non-ASTM) Considerations. 14 4.0 PROPERTY AND VICINITY HISTORY. 18 4.1 Previous Environmental Reports. 18 4.2 Sanborn Map Company Fire Insurance Maps. 18 4.2 Sanborn Map Company Fire Insurance Maps. 18 4.3 Historical Aerial Photographs. 18 4.4 Local Street Directories / Historical City Directories. 19 4.5 City/County Building Department, Zoning/Land Use, Property Tax Records, Profiles. 19 4.6 Historical Topographic Maps. 19 4.7 Oil & Gas Maps. 19 4.8 Other Historical Records. 20 <	2.1	Project Information	9
2.4 Municipal Services & Utilities 10 2.5 Physical Setting 10 3.0 PROPERTY RECONNAISSANCE 12 3.1 Limiting Conditions 12 3.2 Property Reconnaissance 12 3.3 Detailed Description of Site Reconnaissance and Environmental Conditions 13 3.4 Current Uses of Adjacent Properties 14 3.5 Non-Scope (Non-ASTM) Considerations 14 4.0 PROPERTY AND VICINITY HISTORY 18 4.1 Previous Environmental Reports 18 4.2 Sanborn Map Company Fire Insurance Maps 18 4.1 Previous Environmental Reports 18 4.2 Sanborn Map Company Fire Insurance Maps 18 4.3 Historical Aerial Photographs 18 4.4 Local Street Directories / Historical City Directories 18 4.5 City/County Building Department, Zoning/Land Use, Property Tax Records, Profiles 19 4.5 City/County Building Department, Zoning/Land Use, Property Tax Records, Profiles 19 4.6 Historical Records 20 5.0 STANDARD Environmen	2.2	Property Improvements	9
2.5 Physical Setting 10 3.0 PROPERTY RECONNAISSANCE 12 3.1 Limiting Conditions 12 3.2 Property Reconnaissance 12 3.3 Detailed Description of Site Reconnaissance and Environmental Conditions 13 3.4 Current Uses of Adjacent Properties 14 3.5 Non-Scope (Non-ASTM) Considerations 14 4.0 PROPERTY AND VICINITY HISTORY 18 4.1 Previous Environmental Reports 18 4.2 Sanborn Map Company Fire Insurance Maps 18 4.2 Sanborn Map Company Fire Insurance Maps 18 4.3 Historical Aerial Photographs 18 4.4 Local Street Directories / Historical City Directories 19 4.5 City/County Building Department, Zoning/Land Use, Property Tax Records, Profiles 19 4.6 Historical Topographic Maps 19 4.7 Oil & Gas Maps 19 4.8 Other Historical Records 20 5.0 STANDARD ENVIRONMENTAL RECORDS RESEARCH 21 5.1 Procedure 21 5.2 Property Listing(s) 22	2.3		
3.0 PROPERTY RECONNAISSANCE			
3.1 Limiting Conditions 12 3.2 Property Reconnaissance 12 3.3 Detailed Description of Site Reconnaissance and Environmental Conditions 13 3.4 Current Uses of Adjacent Properties 14 3.5 Non-Scope (Non-ASTM) Considerations 14 4.0 PROPERTY AND VICINITY HISTORY 18 4.1 Previous Environmental Reports 18 4.2 Sanborn Map Company Fire Insurance Maps 18 4.3 Historical Aerial Photographs 18 4.4 Local Street Directories / Historical City Directories 19 4.5 City/County Building Department, Zoning/Land Use, Property Tax Records, Profiles 19 4.6 Historical Topographic Maps 19 4.7 Oil & Gas Maps 19 4.8 Other Historical Records 20 5.0 STANDARD Environmental Records 20 5.0 STANDARD Environmental Records 21 5.1 Procedure 21 5.2 Property Listing(s) 22 5.3 Surrounding Sites: Federal Agency Listings 22 5.4 Surrounding Sites:			
3.2 Property Reconnaissance. 12 3.3 Detailed Description of Site Reconnaissance and Environmental Conditions. 13 3.4 Current Uses of Adjacent Properties. 14 3.5 Non-Scope (Non-ASTM) Considerations. 14 4.0 PROPERTY AND VICINITY HISTORY. 18 4.1 Previous Environmental Reports. 18 4.2 Sanborn Map Company Fire Insurance Maps. 18 4.3 Historical Aerial Photographs. 18 4.4 Local Street Directories / Historical City Directories. 19 4.5 City/County Building Department, Zoning/Land Use, Property Tax Records, Profiles. 19 4.6 Historical Topographic Maps. 19 4.7 Oil & Gas Maps. 19 4.7 Oil & Gas Maps. 19 4.8 Other Historical Records. 20 5.0 STANDARD Environmental Records. 20 5.1 Procedure. 21 5.2 Property Listing(s). 21 5.3 Surrounding Sites: Federal Agency Listings. 22 5.4 Surrounding Sites: Federal Agency Listings. 22	3.0 PRO		
3.3 Defailed Description of Site Reconnaissance and Environmental Conditions 13 3.4 Current Uses of Adjacent Properties 14 3.5 Non-Scope (Non-ASTM) Considerations 14 4.0 PROPERTY AND VICINITY HISTORY 18 4.1 Previous Environmental Reports 18 4.2 Sanborn Map Company Fire Insurance Maps 18 4.3 Historical Aerial Photographs 18 4.4 Sanborn Map Company Fire Insurance Maps 18 4.3 Historical Aerial Photographs 18 4.4 Local Street Directories / Historical City Directories 18 4.5 City/County Building Department, Zoning/Land Use, Property Tax Records, Profiles 19 4.5 City/County Building Department, Zoning/Land Use, Property Tax Records, Profiles 19 4.7 Oil & Gas Maps 19 4.8 Other Historical Records 20 5.0 STANDARD Environmental Records 20 5.0 STANDARD Environmental Records 21 5.1 Procedure 21 5.2 Property Listing(s) 22 5.3 Surrounding Sites: Federal Agency Listings 22			
3.4 Current Uses of Adjacent Properties 14 3.5 Non-Scope (Non-ASTM) Considerations 14 4.0 PROPERTY AND VICINITY HISTORY 18 4.1 Previous Environmental Reports 18 4.2 Sanborn Map Company Fire Insurance Maps 18 4.3 Historical Aerial Photographs 18 4.4 Local Street Directories / Historical City Directories 19 4.5 City/County Building Department, Zoning/Land Use, Property Tax Records, Profiles 19 4.6 Historical Topographic Maps 19 4.7 Oil & Gas Maps 19 4.8 Other Historical Records 20 5.0 STANDARD ENVIRONMENTAL RECORDS RESEARCH 21 5.1 Procedure 21 5.2 Property Listing(s) 21 5.3 Surrounding Sites: Federal Agency Listings 22 5.5 Vapor Encroachment Condition 23 6.0 User Provided Information 24 6.1 User Provided Information 24 6.2 Preliminary Title Report or Land Title Records 26 6.3 Interviews 26			
3.5 Non-Scope (Non-ASTM) Considerations 14 4.0 PROPERTY AND VICINITY HISTORY 18 4.1 Previous Environmental Reports 18 4.1 Previous Environmental Reports 18 4.2 Sanborn Map Company Fire Insurance Maps 18 4.3 Historical Aerial Photographs 18 4.4 Local Street Directories / Historical City Directories 19 4.5 City/County Building Department, Zoning/Land Use, Property Tax Records, Profiles 19 4.6 Historical Topographic Maps 19 4.7 Oil & Gas Maps 19 4.7 Oil & Gas Maps 19 4.8 Other Historical Records 20 5.0 STANDARD ENVIRONMENTAL RECORDS RESEARCH 21 5.1 Procedure 21 5.2 Property Listing(s) 21 5.3 Surrounding Sites: Federal Agency Listings 22 5.4 Surrounding Sites: Federal Agency Listings 22 5.5 Vapor Encroachment Condition 23 6.0 User Provided Information 24 6.1 User Provided Information 24			
4.0 PROPERTY AND VICINITY HISTORY 18 4.1 Previous Environmental Reports 18 4.2 Sanborn Map Company Fire Insurance Maps 18 4.3 Historical Aerial Photographs 18 4.4 Local Street Directories / Historical City Directories 19 4.5 City/County Building Department, Zoning/Land Use, Property Tax Records, Profiles 19 4.6 Historical Topographic Maps 19 4.7 Oil & Gas Maps 19 4.8 Other Historical Records 20 5.0 STANDARD ENVIRONMENTAL RECORDS RESEARCH 21 5.1 Procedure 21 5.2 Property Listing(s) 21 5.3 Surrounding Sites: Federal Agency Listings 22 5.4 Surrounding Sites: State Agency Listings 22 5.5 Vapor Encroachment Condition 23 6.0 USER PROVIDED INFORMATION 24 6.1 User Provided Information 24 6.2 Preliminary Title Report or Land Title Records 26 6.3 Interviews 26 7.0 CONCLUSIONS 27 8.0 RECOMMENDATIONS AND OPINIONS 28 9.0 REFERENCES 29 APPENDIX A – PROPERTY LOCATION MAP & PLOT PLAN APPENDIX B – PROPERTY			
4.1 Previous Environmental Reports			
4.2 Sanborn Map Company Fire Insurance Maps			
4.3 Historical Aerial Photographs 4.4 Local Street Directories / Historical City Directories 4.5 City/County Building Department, Zoning/Land Use, Property Tax Records, Profiles 19 4.6 Historical Topographic Maps 4.7 Oil & Gas Maps 4.8 Other Historical Records 5.0 STANDARD ENVIRONMENTAL RECORDS RESEARCH 5.1 Procedure 5.2 Property Listing(s) 5.3 Surrounding Sites: Federal Agency Listings 5.4 Surrounding Sites: State Agency Listings 5.5 Vapor Encroachment Condition 6.0 USER PROVIDED INFORMATION 24 6.1 User Provided Information 6.2 Preliminary Title Report or Land Title Records 6.3 Interviews 7.0 CONCLUSIONS 27 8.0 RECOMMENDATIONS AND OPINIONS 28 9.0 REFERENCES 29 APPENDIX A – PROPERTY LOCATION MAP & PLOT PLAN APPENDIX B – PROPERTY & VICINITY PHOTOGRAPHS APPENDIX C – DATABASE REPORT APPENDIX C – DATABASE REPORT APPENDIX D – HISTORICAL RECORDS SEARCH APPENDIX E – PUBLIC AGENCY RECORDS / OTHER RELEVANT DOCUMENTS			
4.4 Local Street Directories / Historical City Directories 19 4.5 City/County Building Department, Zoning/Land Use, Property Tax Records, Profiles 19 4.6 Historical Topographic Maps 19 4.7 Oil & Gas Maps 19 4.8 Other Historical Records 20 5.0 STANDARD ENVIRONMENTAL RECORDS RESEARCH 21 5.1 Procedure 21 5.2 Property Listing(s) 21 5.3 Surrounding Sites: Federal Agency Listings 22 5.4 Surrounding Sites: State Agency Listings 22 5.5 Vapor Encroachment Condition 23 6.0 USER PROVIDED INFORMATION 24 6.1 User Provided Information 24 6.2 Preliminary Title Report or Land Title Records 26 6.3 Interviews 26 7.0 Conclusions 27 8.0 Recommendations and Opinions 28 9.0 References 29 APPENDIX A – PROPERTY LOCATION MAP & PLOT PLAN APPENDIX B – PROPERTY & VICINITY PHOTOGRAPHS APPENDIX C – DATABASE REPORT APPENDIX D – HISTORICAL RECORDS SEARCH </td <td></td> <td></td> <td></td>			
4.5 City/County Building Department, Zoning/Land Use, Property Tax Records, Profiles			
4.6 Historical Topographic Maps 19 4.7 Oil & Gas Maps 19 4.8 Other Historical Records 20 5.0 STANDARD ENVIRONMENTAL RECORDS RESEARCH 21 5.1 Procedure 21 5.2 Property Listing(s) 21 5.3 Surrounding Sites: Federal Agency Listings 22 5.4 Surrounding Sites: State Agency Listings 22 5.5 Vapor Encroachment Condition 23 6.0 User Provided Information 23 6.1 User Provided Information 24 6.2 Preliminary Title Report or Land Title Records 26 6.3 Interviews 26 7.0 CONCLUSIONS 27 8.0 RECOMMENDATIONS AND OPINIONS 28 9.0 REFERENCES 29 APPENDIX A – PROPERTY LOCATION MAP & PLOT PLAN APPENDIX B – PROPERTY & VICINITY PHOTOGRAPHS APPENDIX C – DATABASE REPORT APPENDIX D – HISTORICAL RECORDS SEARCH APPENDIX E – PUBLIC AGENCY RECORDS / OTHER RELEVANT DOCUMENTS		· · · · · · · · · · · · · · · · · · ·	
4.7 Oil & Gas Maps 19 4.8 Other Historical Records 20 5.0 STANDARD ENVIRONMENTAL RECORDS RESEARCH 21 5.1 Procedure 21 5.2 Property Listing(s) 21 5.3 Surrounding Sites: Federal Agency Listings 22 5.4 Surrounding Sites: State Agency Listings 22 5.5 Vapor Encroachment Condition 23 6.0 User Provided Information 23 6.1 User Provided Information 24 6.2 Preliminary Title Report or Land Title Records 26 6.3 Interviews 26 7.0 CONCLUSIONS 27 8.0 RECOMMENDATIONS AND OPINIONS 28 9.0 REFERENCES 29 APPENDIX A – PROPERTY LOCATION MAP & PLOT PLAN APPENDIX B – PROPERTY & VICINITY PHOTOGRAPHS APPENDIX C – DATABASE REPORT APPENDIX D – HISTORICAL RECORDS SEARCH APPENDIX E – PUBLIC AGENCY RECORDS / OTHER RELEVANT DOCUMENTS			
4.8 Other Historical Records 20 5.0 STANDARD ENVIRONMENTAL RECORDS RESEARCH 21 5.1 Procedure 21 5.2 Property Listing(s) 21 5.3 Surrounding Sites: Federal Agency Listings 22 5.4 Surrounding Sites: State Agency Listings 22 5.5 Vapor Encroachment Condition 23 6.0 USER PROVIDED INFORMATION 24 6.1 User Provided Information 24 6.2 Preliminary Title Report or Land Title Records 26 6.3 Interviews 26 7.0 CONCLUSIONS 27 8.0 RECOMMENDATIONS AND OPINIONS 28 9.0 REFERENCES 29 APPENDIX A – PROPERTY LOCATION MAP & PLOT PLAN APPENDIX B – PROPERTY & VICINITY PHOTOGRAPHS APPENDIX C – DATABASE REPORT APPENDIX D – HISTORICAL RECORDS SEARCH APPENDIX E – PUBLIC AGENCY RECORDS / OTHER RELEVANT DOCUMENTS			
5.0 STANDARD ENVIRONMENTAL RECORDS RESEARCH 21 5.1 Procedure 21 5.2 Property Listing(s) 21 5.3 Surrounding Sites: Federal Agency Listings 22 5.4 Surrounding Sites: State Agency Listings 22 5.5 Vapor Encroachment Condition 23 6.0 User Provided Information 24 6.1 User Provided Information 24 6.2 Preliminary Title Report or Land Title Records 26 6.3 Interviews 26 7.0 CONCLUSIONS 27 8.0 RECOMMENDATIONS AND OPINIONS 28 9.0 REFERENCES 29 APPENDIX A – PROPERTY LOCATION MAP & PLOT PLAN APPENDIX B – PROPERTY & VICINITY PHOTOGRAPHS APPENDIX C – DATABASE REPORT APPENDIX D – HISTORICAL RECORDS SEARCH APPENDIX E – PUBLIC AGENCY RECORDS / OTHER RELEVANT DOCUMENTS			
5.2 Property Listing(s) 21 5.3 Surrounding Sites: Federal Agency Listings 22 5.4 Surrounding Sites: State Agency Listings 22 5.5 Vapor Encroachment Condition 23 6.0 User Provided Information 24 6.1 User Provided Information 24 6.2 Preliminary Title Report or Land Title Records 26 6.3 Interviews 26 7.0 Conclusions 27 8.0 Recommendations and Opinions 28 9.0 References 29 APPENDIX A – Property Location Map & Plot Plan APPENDIX B – Property & Vicinity Photographs APPENDIX C – Database Report APPENDIX D – Historical Records Search APPENDIX E – Public Agency Records / Other Relevant Documents			
5.2 Property Listing(s) 21 5.3 Surrounding Sites: Federal Agency Listings 22 5.4 Surrounding Sites: State Agency Listings 22 5.5 Vapor Encroachment Condition 23 6.0 User Provided Information 24 6.1 User Provided Information 24 6.2 Preliminary Title Report or Land Title Records 26 6.3 Interviews 26 7.0 Conclusions 27 8.0 Recommendations and Opinions 28 9.0 References 29 APPENDIX A – Property Location Map & Plot Plan APPENDIX B – Property & Vicinity Photographs APPENDIX C – Database Report APPENDIX D – Historical Records Search APPENDIX E – Public Agency Records / Other Relevant Documents	5.1	Procedure	21
5.3 Surrounding Sites: Federal Agency Listings 22 5.4 Surrounding Sites: State Agency Listings 22 5.5 Vapor Encroachment Condition 23 6.0 User Provided Information 24 6.1 User Provided Information 24 6.2 Preliminary Title Report or Land Title Records 26 6.3 Interviews 26 7.0 Conclusions 27 8.0 RECOMMENDATIONS AND OPINIONS 28 9.0 REFERENCES 29 APPENDIX A – PROPERTY LOCATION MAP & PLOT PLAN APPENDIX B – PROPERTY & VICINITY PHOTOGRAPHS APPENDIX C – DATABASE REPORT APPENDIX D – HISTORICAL RECORDS SEARCH APPENDIX E – PUBLIC AGENCY RECORDS / OTHER RELEVANT DOCUMENTS			
5.4 Surrounding Sites: State Agency Listings 22 5.5 Vapor Encroachment Condition 23 6.0 USER PROVIDED INFORMATION 24 6.1 User Provided Information 24 6.2 Preliminary Title Report or Land Title Records 26 6.3 Interviews 26 7.0 CONCLUSIONS 27 8.0 RECOMMENDATIONS AND OPINIONS 28 9.0 REFERENCES 29 APPENDIX A – PROPERTY LOCATION MAP & PLOT PLAN APPENDIX B – PROPERTY & VICINITY PHOTOGRAPHS APPENDIX C – DATABASE REPORT APPENDIX D – HISTORICAL RECORDS SEARCH APPENDIX E – PUBLIC AGENCY RECORDS / OTHER RELEVANT DOCUMENTS			
6.0 USER PROVIDED INFORMATION 24 6.1 User Provided Information 24 6.2 Preliminary Title Report or Land Title Records 26 6.3 Interviews 26 7.0 CONCLUSIONS 27 8.0 RECOMMENDATIONS AND OPINIONS 28 9.0 REFERENCES 29 APPENDIX A – PROPERTY LOCATION MAP & PLOT PLAN APPENDIX B – PROPERTY & VICINITY PHOTOGRAPHS APPENDIX C – DATABASE REPORT APPENDIX D – HISTORICAL RECORDS SEARCH APPENDIX E – PUBLIC AGENCY RECORDS / OTHER RELEVANT DOCUMENTS	5.4		
6.1 User Provided Information			
6.2 Preliminary Title Report or Land Title Records 26 6.3 Interviews 26 7.0 CONCLUSIONS 27 8.0 RECOMMENDATIONS AND OPINIONS 28 9.0 REFERENCES 29 APPENDIX A – PROPERTY LOCATION MAP & PLOT PLAN APPENDIX B – PROPERTY & VICINITY PHOTOGRAPHS APPENDIX C – DATABASE REPORT APPENDIX D – HISTORICAL RECORDS SEARCH APPENDIX E – PUBLIC AGENCY RECORDS / OTHER RELEVANT DOCUMENTS	6.0 USE	R PROVIDED INFORMATION	24
6.3 Interviews			
7.0 CONCLUSIONS			
8.0 RECOMMENDATIONS AND OPINIONS 28 9.0 REFERENCES 29 APPENDIX A – PROPERTY LOCATION MAP & PLOT PLAN APPENDIX B – PROPERTY & VICINITY PHOTOGRAPHS APPENDIX C – DATABASE REPORT APPENDIX D – HISTORICAL RECORDS SEARCH APPENDIX E – PUBLIC AGENCY RECORDS / OTHER RELEVANT DOCUMENTS			
9.0 REFERENCES			
APPENDIX A – PROPERTY LOCATION MAP & PLOT PLAN APPENDIX B – PROPERTY & VICINITY PHOTOGRAPHS APPENDIX C – DATABASE REPORT APPENDIX D – HISTORICAL RECORDS SEARCH APPENDIX E – PUBLIC AGENCY RECORDS / OTHER RELEVANT DOCUMENTS	8.0 REC	OMMENDATIONS AND OPINIONS	28
APPENDIX B – PROPERTY & VICINITY PHOTOGRAPHS APPENDIX C – DATABASE REPORT APPENDIX D – HISTORICAL RECORDS SEARCH APPENDIX E – PUBLIC AGENCY RECORDS / OTHER RELEVANT DOCUMENTS	9.0 REF	ERENCES	29
APPENDIX B – PROPERTY & VICINITY PHOTOGRAPHS APPENDIX C – DATABASE REPORT APPENDIX D – HISTORICAL RECORDS SEARCH APPENDIX E – PUBLIC AGENCY RECORDS / OTHER RELEVANT DOCUMENTS			
APPENDIX B – PROPERTY & VICINITY PHOTOGRAPHS APPENDIX C – DATABASE REPORT APPENDIX D – HISTORICAL RECORDS SEARCH APPENDIX E – PUBLIC AGENCY RECORDS / OTHER RELEVANT DOCUMENTS	APPEND	IX A – PROPERTY LOCATION MAP & PLOT PLAN	
APPENDIX C – DATABASE REPORT APPENDIX D – HISTORICAL RECORDS SEARCH APPENDIX E – PUBLIC AGENCY RECORDS / OTHER RELEVANT DOCUMENTS			
APPENDIX D – HISTORICAL RECORDS SEARCH APPENDIX E – PUBLIC AGENCY RECORDS / OTHER RELEVANT DOCUMENTS			
APPENDIX E – PUBLIC AGENCY RECORDS / OTHER RELEVANT DOCUMENTS			

EXECUTIVE SUMMARY

ODIC Environmental (hereinafter referred to as ODIC) performed a *Phase I Environmental Site Assessment* (hereinafter *Phase I ESA* or *Report*) of the subject property (hereinafter referred to as the Property) in conformance with the scope and limitations of ASTM Standard Practice E1527-13. Any exceptions to or deletions from this practice are described in the individual sections of this Report. A summary of findings is provided below:

REPORT COMPONENT	SUMMARY OF FINDINGS
Current Property	The Property does not have an assigned street address. It is identified as
Address(es)	Assessor's Parcel Number (APN) 359-051-22, Kern County, California 93560.
Property Description	The Property consists of an irregular-shaped 19.3-acre parcel of undeveloped land located along the south side of Rosamond Boulevard, approximately 1,300 feet west of 100th Street West. A Los Angeles Department of Water and Power (LADWP) easement is adjacent to the west of the Property. A transmission tower is on the northern portion of the Property which is part of an overhead power transmission line that runs in a northeast-southwest direction.
Summary of	The Property is undeveloped land. Site reconnaissance revealed no evidence
Property	of underground storage tanks, sumps, hazardous materials, or other
Reconnaissance	environmental concerns.
Historical Use of	The Property has never been developed.
the Property and	
Vicinity	The vicinity has been predominantly undeveloped since the 1940s.
Federal, State, and Local Agency Records Research	The Property was not identified on any researched environmental database. No environmental concerns were identified.
Potential Off-site	No properties within the specified search distances were identified that are
Concerns	assessed to pose a significant environmental risk to the Property.
Non-Scope Items	Unless the <i>Client</i> contracted ODIC to investigate specific Non-Scope or Non-CERCLA items, evaluation of Non-Scope or Non-CERCLA items, including those addressed in Section 3.5 of this Report, is not required or relevant for compliance with the AAI Rule or ASTM Standard Practice E1527-13.
Inaccessible or Unsurveyed Portions of the Property	Full access to the entire Property was provided to ODIC, and there were no notable portions of the Property excluded from the survey and field inspection.
Significant Data Gap	No significant data gaps were identified during this Phase I Environmental Site Assessment.
Conclusion	REC identified: Yes No HREC identified: Yes No CREC identified: Yes No Significant data gap identified: Yes No For detailed discussion of Recognized Environmental Conditions (RECs), Historical Recognized Environmental Conditions (HRECs), and/or Controlled Recognized Environmental Conditions (CRECs) in connection with the
Recommendations and Opinions	Property, see Section 8.0 of this <i>Report</i> . Refer to Section 8.0 for ODIC's professional opinions and recommendations.

1.0 Introduction

ODIC Environmental (ODIC) performed a *Phase I Environmental Site Assessment Report* (hereinafter referred as "*Phase I ESA*" or "*Report*") of the Property in conformance with the scope and limitations of the *ASTM International*, formerly known as the *American Society for Testing and Materials (ASTM)*, *Standard Practice for Environmental Site Assessments: Phase I Environmental Site Assessment Process, ASTM Designation E1527-13*.

This *Report* documents the methods and findings of the *Phase I ESA* performed in general conformance with the scope and limitations of ASTM Standard Practice E1527-13 and the Environmental Protection Agency Standards and Practices for All Appropriate Inquiries (40 CFR Part 312) for the Property.

This *Report* has been prepared by ODIC for the *Client* under the professional supervision of the principal and/or senior staff whose seal(s) and signature(s) appear hereon. Neither ODIC, nor any staff member assigned to this investigation has any interest or contemplated interest, financial or otherwise, in the subject or surrounding properties, or in any entity which owns, leases, or occupies the subject or surrounding properties or which may be responsible for environmental issues identified during the course of this investigation, and has no personal bias with respect to the parties involved.

PURPOSE AND OBJECTIVE

The purpose of this practice is to define good commercial and customary practice for conducting an environmental site assessment of a parcel(s) of commercial real estate with respect to the range of contaminants within the scope of Comprehensive Environmental Response, Compensation and Liability Act (CERCLA) (42 U.S.C. §9601) and petroleum products. As such, this practice is intended to permit a User (Client, Purchaser, Lender, Owner) to satisfy one of the requirements to qualify for the innocent landowner, contiguous property owner, or bona fide prospective purchaser limitations on CERCLA liability (hereinafter, the "landowner liability protections," or "LLPs"): that is, the practice that constitutes "all appropriate inquiry into the previous ownership and uses of the Property consistent with good commercial or customary practice" as defined at 42 U.S.C. §9601(35)(B).

Another purpose of this *Phase I ESA* is to assist the *Client* in its underwriting of a proposed mortgage loan on the Property, if this *Report* is prepared as a part of a pre-financing environmental due diligence, and to identify *Recognized Environmental Conditions (RECs)* in connection with the Property described in this *Report*.

ASTM Standard Practice E1527-13 defines a Recognized Environmental Condition (REC) as the presence or likely presence of any hazardous substances or petroleum products in, on, or at a property: (1) due to release to the environment; (2) under conditions indicative of a release to the environment; or (3) under conditions that pose a material threat of a future release to the environment. Conditions determined to be de minimis generally do not present a threat to human health or the environment and that generally would not be the subject of an enforcement action if brought to the attention of appropriate governmental agencies. Conditions determined to be de minimis conditions are not Recognized Environmental Conditions.

A Controlled Recognized Environmental Condition (CREC) is a Recognized Environmental Condition resulting from a past release of hazardous substances or petroleum products that has been addressed to the satisfaction of the applicable regulatory authority (for example, as evidenced by the issuance of a no further action letter or equivalent, or meeting risk-based criteria established by regulatory authority), with hazardous substances or petroleum products allowed to remain in place subject to the implementation of required controls (for example, property use restrictions, activity and use limitations, institutional controls, or engineering controls).

A Historical Recognized Environmental Condition (HREC) is a past release of any hazardous substances or petroleum products that has occurred in connection with the Property and has been addressed to the satisfaction of the applicable regulatory authority or meeting unrestricted use criteria established by a regulatory authority, without subjecting the Property to any required controls (for example, property use restrictions, activity and use limitations, institutional controls, or engineering controls).

Referenced Documents for ASTM Standard Practice E1527-13:

- ASTM E2091 Guide for Use of Activity and Use Limitations, Including Institutional and Engineering Controls
- ASTM E2600 Guide for Vapor Encroachment Screening on Property Involved in Real Estate Transactions
- Comprehensive Environmental Response, Compensation, and Liability Act of 1980 ("CERCLA" or "Superfund"), as amended by Superfund Amendments and Reauthorization
- Act of 1986 ("SARA") and Small Business Liability Relief and Brownfields Revitalization Act of 2002 ("Brownfields Amendments"), 42 U.S.C. §§9601 et seq.
- Emergency Planning and Community Right-To-Know Act of 1986 ("EPCRA"), 42 U.S.C. §§11001 et seq.
- Freedom of Information Act, 5 U.S.C. §552, as amended by Public Law No. 104-231, 110 Stat. 3048
- Resource Conservation and Recovery Act (also referred to as the Solid Waste Disposal Act), as amended ("RCRA"), 42
- U.S.C §6901 et seq.
- "All Appropriate Inquiries" Final Rule, 40 C.F.R. Part 312 Chapter 1 EPA, Subchapter J-Superfund, Emergency
- Planning, and Community Right-To-Know Programs, 40 C.F.R Parts 300-399 National Oil and Hazardous Substances Pollution Contingency Plan, 40 C.F.R. Part 300
- OSHA Hazard Communication Regulation, 29 C.F.R. §1910.1200

SCOPE OF WORK

This *Report* was prepared for the exclusive use of the *Client or User of this Report*. The information reported was obtained through sources deemed reasonably ascertainable, as defined in ASTM Standard Practice E1527-13; a visual survey of areas readily observable, easily accessible or made accessible by the Property contact, and interviews with owners, agents, occupants, or other appropriate persons involved with the Property. Municipal information was obtained through file reviews of reasonably ascertainable standard government record sources, and interviews with the authorities having jurisdiction over the Property. Findings, conclusions, and recommendations included in the *Report* are based on our visual observations in the field, the municipal information reasonably obtained, information provided by the *Client (or User)*, and/or a review of readily available and supplied documents.

The scope of work for this *Phase I ESA* is in general accordance with the requirements of ASTM Standard Practice E 1527-13. This assessment included: 1) Property and adjacent site reconnaissance; 2) interviews with key personnel; 3) a review of standard historical sources; 4) a review of standard regulatory agency records; and 5) a review of a regulatory database report provided by a third-party company such as Environmental Data Resources (EDR).

LIMITATIONS AND EXCEPTIONS

ODIC renders no opinion as to the Property condition at un-surveyed and/or inaccessible portions of the Property, which are described below. ODIC relies completely on the information, whether written, graphic or verbal, provided by the Property contact or as shown on any documents reviewed or received from the Property contact, owner or agent, or municipal source, and assumes that information to be true and correct. The observations in this *Report* are valid on the date of the survey. Where access to portions of

the Property or to structures on the Property was unavailable or limited, ODIC renders no opinion as to the presence of petroleum products or hazardous substances in that portion of the Property or structure. In addition, ODIC renders no opinion as to the presence of, or indirect evidence relating to, petroleum products or hazardous substances where direct observation of the interior walls, floor, or ceiling of a structure was obstructed by objects or coverings on or over these surfaces.

The conclusions provided by ODIC are based on the information obtained by visual survey of the Property, and information provided by agents representing the Property, or agents of the owner. In addition, ODIC has relied on certain information provided by state and other referenced parties, and on information contained in the files of federal, state and/or local agencies available to ODIC at the time of the assessment. Although there may have been some degree of overlap in the information provided by these various sources, ODIC did not attempt to independently verify the accuracy or completeness of all information reviewed or received during the course of these Environmental Services.

CERCLA Requirements Other Than *All Appropriate Inquiry* (ASTM Standard Practice E1527-13 1.1.3) - This practice does not address whether requirements in addition to *All Appropriate Inquiries* have been met in order to qualify for the *LLPs* (specified in 42 U.S.C. §9607(b)(3)(a) and (b) including the continuing obligation not to impede the integrity and effectiveness of *Activity and Use Limitations*), or the duty to take reasonable steps to prevent releases, or the duty to comply with legally required release reporting obligations).

It is acknowledged that ODIC's judgments shall not be based on scientific or technical tests or procedures beyond the Scope of Services or beyond the time and budgetary constraints imposed by the *Client*. It is acknowledged further that ODIC's conclusions shall not rest on pure science but on such considerations as economic feasibility and available alternatives. The *Client* also acknowledges that, because geologic and soil formations are inherently random, variable, and indeterminate in nature, the conclusions and opinion of this *Report* are not guaranteed to be a representation of actual conditions on the Property, which are also subject to change with time as a result of natural or man-made processes, including water permeation.

In performing the Services, ODIC shall use that the degree of care and skill ordinarily exercised by environmental consultants or engineers performing similar services in the same or similar locality. The standard of care shall be determined solely at the time the Services are rendered and not according to standards utilized or in effect at a later date. The Services shall be rendered without any other warranty, expressed or implied, including, without limitation, the warranty of merchantability and the warranty of fitness for a particular purpose.

It should be noted that certain conditions may not have been reasonably identifiable or ascertainable from the available information during the course of this *Report*. ODIC assumes that information obtained from the record review and the interviews concerning the Property is reliable. However, ODIC cannot and does not warrant or guarantee that the information provided by these other sources is accurate or correct.

Some of the information provided in this *Report* is based upon personal interviews, and research of available documents, records, and maps held by the appropriate government and private agencies. This *Report* is subject to the limitations of historical documentation, availability, and accuracy of the pertinent records, and the personal recollections of those persons contacted. This practice does not address requirements of any state or local laws or of any federal laws other than the all appropriate inquiry provisions of the LLPs. Furthermore, this *Report* does not intend to address health and safety concerns, if any, associated with the Property.

The assessment was conducted in a manner consistent with the level of care and skill ordinarily exercised by members of the profession, and in accordance with generally accepted practices of other consultants currently practicing in the same locality under similar conditions. No other representation, expressed or implied, and no warranty or guarantee is included or intended. The *Report* speaks only as of its date, in the absence of a specific written update of the *Report*, signed and delivered by ODIC.

Controlled substances are not included within the scope of this standard. Persons conducting an *environmental site assessment* as part of an EPA Brownfields Assessment and Characterization Grant awarded under CERCLA 42 U.S.C. §9604(k)(2)(B) must include controlled substances as defined in the Controlled Substances Act (21 U.S.C. §802) within the scope of the assessment investigations to the extent directed in the terms and conditions of the specific grant or cooperative agreement. Additionally, an evaluation of *business environmental risk* associated with a parcel of *commercial real estate* may necessitate investigation beyond those identified in this practice.

SIGNIFICANT ASSUMPTIONS AND LIMITING CONDITIONS

The objective of ASTM Standard Practice E1527-13 is to help *Users* qualify for one of the CERCLA Landowner Liability Protections (LLPs). *Users* should be aware that there are other federal, state, and local environmental laws and regulations that can impose liabilities and obligations on owners and operators of real property that are outside the scope of this practice. This practice does not address all possible environmental liabilities that a *User* may need to consider in the context of a commercial real estate transaction. Therefore, *Users* may desire to expand the scope of pre-purchase or pre-finance due diligence to assess other business environmental risks that exist beyond CERCLA liability associated with the Property.

Business Environmental Risk (BER) is a risk which can have a material environmental or environmentally-driven impact on the business associated with the current or planned use of commercial real estate, and is not an issue required to be investigated under this practice. A BER may include one or more of the non-scope issues contained in Non-Scope Considerations. Evaluation of Non-Scope or Non-CERCLA items, including those addressed in this *Report*, is not required nor relevant for compliance with the AAI Rule or ASTM Standard Practice E1527-13. Inclusion of any non-scope item in a Phase I Environmental Site Assessment report is entirely within the discretion of the *User* based on its own risk tolerance. Non-Scope Consideration should not be construed as requiring the inclusion of any non-scope issues in a Phase I Environmental Site Assessment report.

Any additional services contracted for between the *User* and ODIC including a broader scope of assessment, more detailed conclusions, liability/risk evaluations, recommendation for Phase II testing or other assessment activities, remediation techniques, etc., are beyond the scope of ASTM Standard Practice E1527-13, not part of this *Report*, and should only be included in the *Report* if so specified in the terms of engagement between the *User* and ODIC. Such additional services may include *business environmental risk* issues not included within the scope of this practice (ASTM Standard Practice E1527-13).

ASTM Standard Practice E1527-13 does not encompass analytical testing to evaluate Asbestos Containing Materials (ACM), radon, lead-based paint (LBP), drinking water quality, lead in drinking water, wetlands, regulatory compliance, cultural and historical resources, industrial hygiene, health and safety, ecological resources, endangered species, indoor air quality, biological agents, mold, stored chemicals, debris, fill materials, surface water, or subsurface samples (soil and groundwater) as part of a Phase I ESA. Such additional information regarding non-ASTM Standard Practice E1527-13 issues may be provided merely for the *User's* convenience, and cannot be used to bind this *Report* as a whole to the compliance and conformance with ASTM Standard Practice E1527-13. No disassembly of systems or building components or physical or invasive testing is to be performed unless the *Client* specifically calls for such testing as an additional scope of work.

ODIC has performed this *Phase I ESA* in conformance with the scope and limitations of ASTM Standard Practice E1527-13. This *Report* may not include all environmental conditions which can materially impact the Property other than those defined as RECs in ASTM Standard Practice E1527-13.

ODIC is not contracted to perform *Environmental Liens* and *Activity and Use Limitations (AULs)* searches via title records, and such is beyond the scope of services included in this *Report*. Information pertaining to deed restrictions and environmental liens, Activity/Use Limitations, title search/report was requested from the *Report User*. This information may or may not be provided to ODIC at the time of the assessment. See pertinent sections of this *Report* for further discussion.

Interviews with past or current owners, operators and occupants may not be reasonably ascertainable and can constitute a data gap. Based on information obtained from other historical sources (as discussed in Section 4.0), this data gap may or may not be expected to alter the findings of this assessment. See Section 8.0 for further discussion.

Adjoining sites, neighboring sites, or surrounding properties mentioned in this *Report* are defined only up to one parcel immediately next to the Property, and ODIC will only check immediately adjoining properties to identify historical use of the surrounding areas via historical sources or data on such adjoining properties, and/or walk-through visual inspection along the Property's perimeters to identify obvious signs of environmental concerns.

It is often not possible (under the "reasonably ascertainable" clause of the ASTM Standard Practice E1527-13) to identify every single historical business tenant or occupant of the Property. ODIC cannot be liable for not identifying all such past tenants or occupants of the project site.

This ESA did not necessarily comply with the ASTM Standard Practice E2600-15 "Standard Guide for Vapor Encroachment Screening on Property Involved in Real Estate Transactions." For assessment of potential "vapor encroachment conditions" (VECs) and to determine if a "vapor intrusion condition" (VIC) exists on-site, additional investigation beyond ASTM Standard Practice E1527-13 is required.

For the purposes of ASTM Standard Practice E1527-13, "migrate" and "migration" refers to the movement of *hazardous substances* or *petroleum products* in any form, including, for example, solid and liquid at the surface or subsurface, and vapor in the subsurface. Vapor migration in the subsurface is described in ASTM Standard Practice E2600-15; however, nothing in this practice (ASTM Standard Practice E1527-13) should be construed to require application of ASTM Standard Practice E2600-15 standard to achieve compliance with all appropriate inquiries.

USER RELIANCE

This investigation was conducted in accordance with the *Client*'s Environmental Site Assessment scope of work for the use and benefit of the *Client* and assignees. It is based, in part, upon documents, writings, and information owned, possessed, or secured by the *Client*. Neither this *Report*, nor any information contained herein, shall be used or relied upon for any purpose by any other person or entity without the express written permission of the *Client*.

All reports, both verbal and written, are for the sole use and benefit of the *Client*. Either verbally or in writing, third parties may come into possession of this *Report* or all or part of the information generated as a result of this work. In the absence of a written agreement with ODIC granting such rights, no third parties shall have rights of recourse or recovery whatsoever under any course of action against ODIC, its officers, employees, vendors, successors or assigns. Any such unauthorized user shall be responsible to protect, indemnify and hold ODIC, the *Client* and their respective officers, employees, vendors, successors and assigns harmless from any and all claims, damages, losses, liabilities, expenses (including reasonable attorneys' fees) and costs attributable to such use. Unauthorized use of this *Report* shall constitute acceptance of and commitment to these responsibilities, which shall be irrevocable and shall apply regardless of the cause of action or legal theory pled or asserted. Additional legal penalties

may apply.

INDEPENDENT CONTRACTOR STATUS / PROFESSIONAL RESPONSIBILITY

In performing Services under the mutually agreed contractual agreement and verbal engagement, ODIC operates as, and has the status of, an independent contractor. Subject to any limitations established by the *Client* as to the degree of care and amount of time and expenses to be incurred and any other limitations contained in the mutually agreed contractual agreement and verbal engagement, ODIC performs the Services consistent with the level of care and skill ordinarily exercised by other professional consultants under similar circumstances at the time the Services are performed. *Client* hereby acknowledges that whenever a Project involves hazardous or toxic materials there are certain inherent risk factors involved (such as limitations on laboratory analytical methods, variations in subsurface conditions, economic loss to *Client* or Property owner, a potential obligation for disclosure to regulatory agencies, a potential for a decrease in market value of real property, and the like) that may adversely affect the results of the Project, even though the Services are performed with such skill and care. No other representation, warranty, or guarantee, express or implied, is included or intended by the mutually agreed contractual agreement and verbal engagement.

QUALIFICATION STATEMENT OF ENVIRONMENTAL PROFESSIONAL

ODIC states that this ESA was performed under *Environmental Professional (EP)*'s direct supervision, that he/she has prepared and/or reviewed and approved the *Report*, and that the methods and procedures utilized in the development of this *Report* conform to minimum industry standards using both the *ASTM International*, formerly known as the *American Society for Testing and Materials (ASTM)*, Standard Practice E1527-13 and the United States – Environmental Protection Agency Standards and Practices for All Appropriate Inquiries (40 CFR Part 312) as guidelines. ODIC certifies that ODIC's *Environmental Professionals* and *Subcontractors* are properly licensed, qualified and/or certified to conduct *Phase I Environmental Site Assessments*.

ODIC's EP declares that, to the best of his/her professional knowledge and belief, he/she meets the definition of *Environmental Professional* as defined in 40 CFR Part 312. ODIC's EP who prepared this assessment possesses the specific qualifications based upon education, training and experience to assess a property of the nature, history, and setting of the Property. ODIC has developed and performed the "*All Appropriate Inquiries*" in accordance with the standards and practices as defined in 40 CFR Part 312.

2.0 PROPERTY DESCRIPTION

2.1 PROJECT INFORMATION

Project Information				
ITEM				
Project Number	6364855-ESAI			
Property Address(es)	The Property does not have an assigned street address. It is identified as Assessor's Parcel Number (APN) 359-051-22, Kern County, California 93560.			
Historical/Alternate Property Address(es)	None identified.			
Tax Assessor's Parcel Numbers	359-051-22			
Property Name	None			
Property Inspection Date	May 9, 2018			
Weather Condition	Sunny, approximately 60 degrees Fahrenheit			
Site Visit Conducted by	Rodrigo Iglesias, Environmental Consultant			
Report Author	Rodrigo Iglesias, Environmental Consultant			
QA/QC Environmental Professional	Michael A. Miller, M.S., Senior Environmental Consultant			
Property Location	The Property is located along the south side of Rosamond Boulevard, approximately 1,300 feet west of 100th Street West. A Los Angeles Department of Water and Power (LADWP) easement is adjacent to the west of the Property.			
General Setting	The general setting is undeveloped land.			

2.2 PROPERTY IMPROVEMENTS

Property Improvements & Building / Land Description				
ITEM				
Property Description	The Property consists of an irregular-shaped 19.3-acre parcel of undeveloped land. A transmission tower is on the northern portion of the Property which is part of an overhead power transmission line that runs in a northeast-southwest direction. Data Source(s) for Parcel Size: Kern County Assessor Data Source(s) for Building Size(s): Not applicable.			
Estimated Year of Construction	Not applicable.			
Improvement Description	Not applicable.			
Other Improvements & Features (including description of unimproved areas)	There were none observed.			

2.3 PROPERTY OCCUPANTS & USE

Property Occupants & Use				
ITEM				
Present Occupant(s) and Detailed Description of Business Operation(s)	The Property is vacant undeveloped land that is planned for future development with an electrical switching station.			

2.4 MUNICIPAL SERVICES & UTILITIES

Municipal Services & Utilities			
ITEM			
Potable Water Supply	Not applicable.		
Natural Gas Utility Provider	Not applicable.		
Electrical Utility Provider	Not applicable.		
Sewage Disposal System	Not applicable.		
Solid Waste Disposal	Not applicable.		
Any Septic System, Cesspool, Seepage Pits	None identified.		
Private Water Well	None identified.		
Heating/Cooling System	Not applicable.		

2.5 PHYSICAL SETTING

TOPOGRAPHY

The Property's physical location was researched employing a United States Geological Survey (USGS) 7.5 Minute Topographic Quadrangle (Quad) Map relevant to the Property. The USGS 7.5 Minute Quad Map has an approximate scale of 1 inch to 2,000 feet, and may show physical features with environmental significance such as wetlands, water bodies, roadways, mines, and buildings. The elevation of the Property is approximately 2,480 feet above mean sea level. There is a regional downslope to the east-southeast.

GEOLOGY AND HYDROGEOLOGY

The Property is located in Antelope Valley Groundwater Basin which underlies an extensive alluvial valley in the western Mojave Desert. The basin is bounded by the Garlock fault zone at the base of the Tehachapi Mountains on the northwest and by the San Andreas fault zone at the base of the San Gabriel Mountains on the southwest. The basin is bounded by ridges, buttes, and low hills that form a surface and groundwater drainage divide on the east and by Fremont Valley Groundwater Basin at a groundwater divide approximated by a southeastward-trending line from the mouth of Oak Creek through Middle Butte to exposed bedrock near Gem Hill on the north, and by the Rand Mountains farther east. The primary water-bearing sediments consist of Pleistocene and Holocene age unconsolidated alluvial and lacustrine deposits that include compact gravels, sand, silt, and clay.

According to previous subsurface investigations conducted on the property located approximately 8.5 miles east of the Property, soils in the area consist primarily of poorly graded fine to coarse sand from near the surface to approximately 130 feet below ground surface (bgs). The lithology transitions from

sand to silty clay deposits at 135 feet bgs that extend to 150 feet bgs. Depth to groundwater at this site was measured at approximately 118 feet bgs with a flow direction to the south-southwest.

While groundwater flow direction at the Property cannot be confirmed without survey measurement of static groundwater level at triangulated points, it is expected to flow in the direction of surface topographical contour, or toward the wetland or nearest water body or discharge basin (percolation channel).

It is important to note that groundwater flow direction can be influenced locally and regionally by the presence of local wetland features, surface topography, recharge and discharge areas, horizontal and vertical inconsistencies in the types and location of subsurface soils, and proximity to water pumping wells. Depth and gradient of the water table can change seasonally in response to variation in precipitation and recharge, and over time, in response to urban development such as storm water controls, impervious surfaces, pumping wells, cleanup activities, dewatering, seawater intrusion barrier projects near the coast, and other factors.

SOURCE OF DATA

- Shallow Soil Confirmation Assessment Report prepared for a property at 3000 Sierra Highway by Ami Adini & Associates, Inc., dated May 21, 2013
- California Department of Water Resources (DWR) California's Groundwater Bulletin 118
- EDR Radius Map Report's GeoCheck Physical Setting Source Summary

3.0 PROPERTY RECONNAISSANCE

3.1 LIMITING CONDITIONS

The information reported herein was obtained through sources deemed reliable, a visual site survey of areas readily observable, easily accessible or made accessible by the Property contact, and interviews with owners, agents, occupants, or other appropriate persons involved with the Property.

No disassembly of systems or building components or physical or invasive testing was performed. ODIC renders no opinion as to the Property condition at un-surveyed and/or inaccessible portions of the Property. ODIC relies completely on the information, whether written, graphic or verbal, provided by the Property contact or as shown on any documents reviewed or received from the Property contact, owner or agent, or municipal source, and assumes that information to be true and correct. The observations in this *Report* are valid on the date of the survey. Note: Typically, lenders have environmental policies where due diligence reports are valid for one year from the report date. However, such policies and standards can vary from each lender or *User*. For CERCLA landowner liability protection, Phase I ESA reports are valid for 180 days, per ASTM Standard Practice E1527-13.

3.2 PROPERTY RECONNAISSANCE

ODIC conducted interior and exterior observations of the Property with the intent to identify *releases* or *material threat* of future *releases* of *hazardous substances* or *petroleum products* to the *environment*. The site reconnaissance table below lists items *visually and/or physically observed*.

Property Reconnaissance				
Ітем				
Processes involving Petroleum Products or Hazardous Substances	There were none observed.			
Underground Storage Tanks (USTs)	There were none observed.			
Aboveground Storage Tanks (ASTs)	There were none observed.			
Fuel Islands / Dispensers, or any type of fueling system/operation	There were none observed.			
Containers or Drums of Hazardous Materials and/or Petroleum Products related to the Property's operations/processes	There were none observed.			
Unidentified Substance Containers: Other containers of suspect hazardous materials in drums, barrels, or other storage, or unlabeled/unidentified containers on site	There were none observed.			
Stained or Corroded Surfaces / Stained Soil (paved or unpaved)	There were none observed.			
Unusual areas of asphalt/cement patch or surface depressions including any possible boring locations	There were none observed.			
Stockpiled soils, fill materials, or soil piles	There were none observed.			
Stressed vegetation	There were none observed.			

Property Reconnaissance				
Ітем				
Any type of heavy equipment or	There were none observed.			
machinery of environmental concern	There were none observed.			
Electrical or hydraulic equipment or	There were none observed.			
machinery of environmental concern	There were home observed.			
Drains for machinery/equipment	There were none observed.			
cleaning or flushing				
Evidence of onsite surface water				
impoundment, pits, dry wells or sensitive surface water features such	There were none cheered			
	There were none observed.			
as lagoons, ponds, and other water bodies				
Drains, sumps, wastewater treatment				
units, oil/water separators, clarifiers,	There were none observed.			
catch basins, drip pads, or sumps	There were hone observed.			
Any regulated surface-water				
discharges, illegal dumping,				
unauthorized surface runoff or	There were none observed.			
discharge to potentially impact water				
bodies				
Storm water or surface-water				
drainage system having any				
abnormal accumulation of petroleum	There were none observed.			
or chemical run-off or foreign	There were none observed.			
materials, any unusual blockage of				
the storm-water control systems				
Pools of liquid such as standing				
surface water, pools or sumps				
containing liquids likely to be	There were none observed.			
hazardous substances or petroleum				
products				
Odors (strong, pungent, or noxious odors and their sources)	There were none observed.			
Septic systems, cesspools, seepage				
pits	There were none observed.			
Wells (private water wells, irrigation				
wells, injection wells, abandoned				
wells, groundwater-monitoring wells,				
dry wells, septic wells, oil wells, gas	There were none observed.			
wells, domestic water wells, vapor				
recovery wells or other-monitoring				
wells)				
Railroad tracks or spurs	There were none observed.			
Visual evidence of improper	There were none observed.			
handling/disposal of solid wastes	Thore were home observed.			

3.3 DETAILED DESCRIPTION OF SITE RECONNAISSANCE AND ENVIRONMENTAL CONDITIONS

The Property is undeveloped land. A transmission tower is on the northern portion of the Property which is part of an overhead power transmission line that runs in a northeast-southwest direction. Site

reconnaissance revealed no evidence of underground storage tanks, sumps, hazardous materials, or other environmental concerns.

3.4 CURRENT USES OF ADJACENT PROPERTIES

For the scope of this assessment, properties are defined and categorized based upon their physical proximity to the Property. An adjoining property is defined as any real property or properties in which the border is contiguous or partially contiguous with that of the Property, or that would be contiguous or partially contiguous with that of the Property but for a street, road, or other public thoroughfare separating them.

	Adjacent Properties				
ITEM					
North	Rosamond Boulevard is to the north, followed by undeveloped land at APN 358-030-32.				
South	Undeveloped land is to the south at APN 359-051-43.				
West	Undeveloped land is to the west at APN 359-051-06. A LADWP easement is also to the west.				
East	Two undeveloped parcels are to the east at APNs 359-051-24 and 359-051-21.				
Northwest	Rosamond Boulevard is to the northwest, followed by a LADWP easement.				
Northeast	Rosamond Boulevard is to the northeast, followed by undeveloped land at APN 358-030-33.				
Southwest	Undeveloped land is to the west at APN 359-051-06.				
Southeast	Undeveloped land is to the southeast at APN 359-051-19.				

3.5 Non-Scope (Non-ASTM) Considerations

Evaluation of Non-Scope or Non-CERCLA items, including those addressed in Section 3.4 of this *Report*, is not required nor relevant for compliance with the AAI Rule or ASTM Standard Practice E1527-13. Inclusion of any non-scope item in a Phase I Environmental Site Assessment report is entirely within the discretion of the *User* based on its own risk tolerance. Non-Scope Consideration should not be construed as requiring the inclusion of any non-scope issues in a Phase I Environmental Site Assessment report.

Any additional services contracted for between the *User* and ODIC Environmental including a broader scope of assessment, more detailed conclusions, liability/risk evaluations, recommendation for Phase II testing or other assessment activities, remediation techniques, etc., are beyond the scope of Standard Practice E1527-13, are not part of this *Report*, and should only be included in the *Report* if so specified in the terms of engagement between the *User* and ODIC. Such additional services may include *business environmental risk* issues not included within the scope of this practice (ASTM Standard Practice E1527-13). No implication is intended as to the relative importance of inquiry into such non-scope considerations, and this list of non-scope considerations is not intended to be all-inclusive.

There may be environmental issues or conditions at a *Property* that parties may wish to assess in connection with *commercial real estate* that are outside the scope of this practice (the non-scope considerations). As noted by the legal analysis in Appendix X1 of ASTM Standard Practice E1527-13, some substances may be present on the Property in quantities and under conditions that may lead to contamination of the *property* or of nearby properties but are not included in CERCLA's definition of *hazardous substances* (42 U.S.C. §9601(14)) or do not otherwise present potential CERCLA liability. In any case, they are beyond the scope of this practice.

Whether or not a *User* elects to inquire into non-scope considerations in connection with this practice or any other *environmental site assessment*, no assessment of such non-scope considerations is required for appropriate inquiry as defined by this practice.

NON-SCOPE, NON-CERCLA ITEMS		
İTEM		
Suspect asbestos- containing building materials (ACBM) in damaged condition if the structure is built prior to 1978	An asbestos survey is not included in the scope of services for this Phase I ESA. Further, no buildings are on the Property.	
Suspect lead-based paint (LBP) in damaged condition if the structure is residential and was built prior to 1978	A lead-based paint survey is not included in the scope of services for this Phase I ESA. Further, no buildings are the Property.	
Lead in drinking water (LIW)	A lead in drinking water survey is not included in the current scope of services for Phase I Environmental Site Assessment. Further, no buildings or drinking water sources are on the Property.	
Radon	Radon sampling and testing was not requested by the <i>User/Client</i> as part of this Phase I ESA.	
	Radon is a naturally-occurring, odorless, invisible gas. Natural radon levels vary and are closely related to geologic formations. Radon may enter buildings through basement sumps or other openings.	
	A review of the EPA's Map of Radon Zones indicates that Kern County falls within Zone 2. Counties located within Zone 2 have a predicted average indoor radon screening level between 2 and 4 picocuries per liter (pCi/L), generally below EPA's radon action level of 4 pCi/L for residential structures. A radon survey was not included in the current scope of services.	
	Source: https://www.epa.gov/radon/find-information-about-local-radon-zones-and-radon-programs	
	It should be noted that site-specific radon levels vary greatly within the EPA radon zones and on-site radon measurements would need to be collected in order to determine the Property radon levels.	
Urea Formaldehyde	A UFFI survey was not included in the scope of services for this Phase I ESA. The sale and installation of Urea Formaldehyde Foam Insulation (UFFI) as thermal insulation began in approximately 1970, and continued until December 1980 when it was banned under the federal <i>Hazardous Products Act</i> . UFFI was installed in both new and existing buildings during this period. UFFI was not commonly used in industrial or commercial buildings.	
Suspect PCB-oil concern with hydraulic equipment, ballasts, transformers, etc.	A PCB survey is not included in the scope of services for this Phase I ESA.	

	NON-SCOPE, NON-CERCLA ITEMS	
ITEM		
Wetlands, creeks, swale, pits, ponds, lagoons, or any other water bodies	A wetland is defined as areas inundated or saturated by surface or groundwater at a frequency and duration sufficient to support, and that under normal circumstances do support, a prevalence of vegetation typically adapted for life in saturated soil conditions. Wetlands provide a number of economically and environmentally important functions such as flood control, water quality protection, groundwater recharge, spawning areas for commercially important fish, and wildlife habitat.	
	Wetlands are evaluated using three indicators: hydrology, hydrophytic vegetation, and hydric soils. Section 404 of the Clean Water Act requires a permit before dredged or fill material may be discharged into regulated wetlands (known as Jurisdictional Wetlands). The Army Corps of Engineers has primary responsibility for making wetlands jurisdictional determinations and issuing wetlands permits. A number of activities are authorized through the use of nationwide permits.	
	A wetland study or survey is not included in the current scope of services for this Phase I ESA. However, based on a review of the EDR Radius Map Report, the site is not within a mapped National Wetland Inventory location.	
Visual evidence of mold problems from wet areas, roof leaks, moisture around air conditioning or plumbing units	Not applicable. No buildings are on the Property.	
Indoor air quality unrelated to releases of hazardous substances or petroleum products into the environment (unusual smells, noxious odors, or visual emissions, air emission stacks), excluding impacts to indoor air from releases of hazardous substances into the environment	Work for this Phase I ESA.	
Flood Zone	The Federal Emergency Management Agency Flood Insurance Rate Map is typically used to determine if the Property is located within a flood zone. Such evaluation is not included in the scope of work for this Phase I ESA.	
	However, based on a review of a flood zone map contained in an EDR Radius Map Report, the Property is not located within a 100-year or 500-year flood zone.	

NON-SCOPE, NON-CERCLA ITEMS		
ITEM		
Methane Gas	Since a methane gas survey is not included in the scope of services for this Phase I ESA, ODIC did not test for methane gas at the Property.	
	In response to concern regarding the potential for methane accumulation beneath buildings, and potential methane intrusion into buildings, some cities or regulatory oversight agencies have established methane zones and/or methane buffer zones based on the proximity to oil wells, landfills, or naturally occurring methane deposits.	
Other pen scape	A methane risk assessment is not included in the scope of work for this Phase I ESA. The Property is not identified to be located within 100' to any active or abandoned oil wells or landfills. Therefore, ODIC does not anticipate a significant risk of methane gas seepage at the Property. No implication is intended as to the relative importance of inquiry into	
Other non-scope considerations discussed in Appendix X1 and Appendix X5 of ASTM Standard Practice E1527-13	such non-scope considerations, and this list of non-scope considerations is not intended to be all-inclusive. These items are not included in the current scope of services for this Phase I ESA.	
Practice E 1927-19	Endangered Species Act—Under the Endangered Species Act (ESA), the government protects endangered and threatened plants and animals (listed species) and their habitats. The presence of listed species can restrict use of the Property to ensure that the proposed activities do not adversely affect endangered or threatened species as well as their critical habitats. This includes Biological agents, Cultural and historical resources, and Ecological resources.	
	Compliance with AULs—Parties who wish to qualify for one of the LLPs will need to know whether they are in compliance with AULs, including land use restrictions that were relied upon in connection with a response action. A determination of compliance with AULs is beyond the scope of ASTM Standard Practice E1527-13.	
	Regulatory Compliance (Includes Health and Safety and Industrial Hygiene)—Properties used for industrial, commercial and even residential purposes are frequently subject to a panoply of environmental laws and regulations that relate to many aspects of operations conducted at the Property. In the context of a property transaction, noncompliance with environmental laws and regulations may create a material risk of financial loss for both building operators and owners of the properties.	
	Potential Effects of Noncompliance—Depending on the circumstances, noncompliance with various regulatory requirements could result in material costs to owners and operators of industrial, commercial or residential properties, including fines or other monetary penalties, injunctions or other equitable relief that slows or eliminates productivity, and could result in increased transaction costs associated with defending claims of noncompliance. Furthermore, even in the absence of administrative or legal enforcement proceedings, the costs to bring facilities into compliance with applicable regulatory requirements could be material in some circumstances.	

4.0 PROPERTY AND VICINITY HISTORY

The objective of consulting historical sources is to develop a history of the previous uses of the Property and surrounding area, in order to help identify the likelihood of past uses having led to Recognized Environmental Conditions (RECs), Controlled Recognized Environmental Conditions (CRECs), or Historical Recognized Environmental Conditions (HRECs) in connection with the Property. ODIC exercises professional judgment and consider the possible *releases* that might have occurred at a Property in light of the historical uses and, in concert with other relevant information gathered as part of the Phase I process, to use this information to assist in identifying RECs, CRECs, and/or HRECs in connection with the Property. Historical Records Search was conducted for the Property in conformance with the scope and limitations of ASTM Standard Practice E1527-13.

4.1 PREVIOUS ENVIRONMENTAL REPORTS

ODIC was not provided with or made aware of previous environmental site assessments or other documentation of environmental studies performed for the Property.

4.2 SANBORN MAP COMPANY FIRE INSURANCE MAPS

Sanborn Map Company maps were created for insurance underwriters from 1867 to present, and often contain information regarding the uses of individual structures, and the locations of fuel and/or chemical storage tanks that may have been on a particular property. In 1996, the entire Sanborn Map Company collection was acquired by Environmental Data Resources, Inc. (EDR). ODIC subcontracted with EDR to provide copies of Sanborn Map Company maps, if available, for the Property and vicinity.

EDR responded that Sanborn Map Company fire insurance maps were not drawn for the Property or surrounding vicinity.

4.3 HISTORICAL AERIAL PHOTOGRAPHS

ODIC reviewed aerial photographs supplied by the EDR Aerial Photo Decade Package. A summary of observations is provided below:

	Historical Aerial Photographs		
YEAR	DESCRIPTION		
1948	The Property and adjacent properties to the south, east, and west are undeveloped land. The properties to the north appear to be agricultural land.		
1956	The Property and adjacent properties appear to be relatively unchanged from the previous photograph.		
1963	The Property and adjacent properties appear to be relatively unchanged from the previous photograph.		
1968	The Property and adjacent properties appear to be relatively unchanged from the previous photograph.		
1973	The Property and adjacent properties appear to be relatively unchanged from the previous photograph.		
1977	The Property and adjacent properties appear to be relatively unchanged from the previous photograph.		
1987	The Property and adjacent properties appear to be relatively unchanged from the previous photograph.		
1990	The Property and adjacent properties appear to be relatively unchanged from the previous		

Historical Aerial Photographs		
YEAR	DESCRIPTION	
1948	The Property and adjacent properties to the south, east, and west are undeveloped land. The properties to the north appear to be agricultural land.	
	photograph with the exception that properties to the north are now shown as undeveloped land.	
1995	The Property and adjacent properties appear to be relatively unchanged from the previous photograph.	
2006	The Property and adjacent properties appear to be relatively unchanged from the previous photograph.	
2010	The Property and adjacent properties appear to be relatively unchanged from the previous photograph.	
2014	The Property and adjacent properties appear to be relatively unchanged from the previous photograph with the exception that the current transmission tower is now shown on the northern portion of the Property.	

4.4 Local Street Directories / Historical City Directories

ODIC reviewed Historical City Directories provided by EDR for the years spanning 1971-2010. However, no listings were provided as there are no street addresses available for the Property.

4.5 CITY/COUNTY BUILDING DEPARTMENT, ZONING/LAND USE, PROPERTY TAX RECORDS, PROFILES

Building Department Records:

Not applicable. No buildings are on the Property.

Property Profile:

ODIC obtained the following Property information from one or more title company property profiles:

Current Property Owner(s): Abrahimnajad Zina
Assessor Parcel Number(s): 359-051-22-00
Lot Size: 19.36 acres
Building Size: Not applicable
Construction Date: Not applicable
Site Use / Use Code: Vacant Land

4.6 HISTORICAL TOPOGRAPHIC MAPS

Development history of the Property and surrounding area was researched using historical 7.5 Minute USGS topographic maps provided by EDR for the following years: 1915, 1917, 1943, 1947, 1965, 1974, and 2012. No environmental concerns were identified.

4.7 OII & GAS MAPS

ODIC reviewed California Department of Conservation, Division of Oil, Gas & Geothermal Resources (DOGGR) maps for the Property and immediate vicinity via the DOGGR Online Mapping System

(DOMS), but found no active or abandoned oil and/or gas wells on the Property or in the immediate vicinity.

Source: http://maps.conservation.ca.gov/doggr/#close

4.8 OTHER HISTORICAL RECORDS

This category includes, but is not limited to: miscellaneous maps, newspaper archives, internet sites, community organizations, local libraries, historical societies, current *owners* or *occupants* of neighboring properties, or records in the files and/or personal knowledge of the *Property owner* and/or *occupants*.

An internet search of the Property address(es) was conducted to identify additional former Property occupants and/or uses that may not have been identified via other sources. No such occupants and/or uses were identified.

5.0 STANDARD ENVIRONMENTAL RECORDS RESEARCH

5.1 PROCEDURE

The most current databases sources maintained by state and federal offices were provided by governmental record search database suppliers, such as Environmental Data Resources (EDR). For definitions of database acronyms, review the database report in Appendix C and/or refer to ASTM Standard Practice E1527-13, Sections 3.3 and 8.2.

Database sources maintained by local offices were obtained via records requests. Databases were searched for properties with reported environmental listings within distances specified by ASTM Standard Practice E1527-13, either by using geocoding information that identified the coordinates of the properties in the databases or by checking the street addresses of practically reviewable non-geocoded "orphan" properties within the same zip code. The database report is included as an appendix to this *Report*. The database report may identify certain "orphan sites" which are those facilities that could not be mapped or geocoded due to inadequate address information. ODIC cannot be held liable for not correctly locating these orphan sites to determine their impact to the Property.

ASTM Standard Practice E1527-13 Sections 3.3 and 8.2 use terminology such as Leaking Storage Tank and Registered Storage Tank to refer to both Leaking Underground/Aboveground Storage Tanks and Underground/Aboveground Storage Tanks. For the purposes of this assessment, ODIC has used state-specific terminology to refer to Leaking Storage Tanks and/or other Registered Storage Tanks as generally defined by the state in which the Property is located.

5.2 PROPERTY LISTING(S)

FEDERAL AGENCY LISTINGS		STATE AGENCY LISTINGS	
DATABASE	PROPERTY LISTED	DATABASE	PROPERTY LISTED
NPL	No	State/Tribal Equivalent NPL	No
De-listed NPL	No	State/Tribal Equivalent CERCLIS	No
CERCLIS/SEMS	No	State/Tribal SWLF	No
CERCLIS- NFRAP/SEMS- ARCHIVE	No	State/Tribal Voluntary Cleanup Sites	No
RCRA-CORRACTS	No	State/Tribal Brownfield Sites	No
RCRA-TSDF	No	State/Tribal Leaking Storage Tank	No
RCRA-Generator	No	State/Tribal SLIC	No
ERNS	No	State/Tribal Registered Storage Tank	No
Federal IC/EC Registries	No	State/Tribal IC/EC Registries	No
Other Federal List	No	Other State List	No

OTHER ENVIRONMENTAL AGENCY LISTINGS	
AGENCY	RECORDS ON FILE FOR THE PROPERTY
State Environmental Agency(ies) with Local/Regional Offices	
California State Water Resources Control Board (SWRCB) – GeoTracker database	N/A
CA Department of Toxic Substances Control (DTSC) – ENVIROSTOR database	N/A
DTSC – Hazardous Waste Tracking System database	N/A
County/City Environmental Agency(ies)	
County of Los Angeles Department of Public Works (CLADPW)	N/A
Los Angeles County Fire Department Health Hazardous Materials Division	N/A
Air Quality Management District	
South Coast Air Quality Management District (SCAQMD)	N/A
See below for a discussion of agency records, if any, for the Property.	

No street addresses are available for the Property. Therefore, ODIC was unable to request public records or research environmental databases.

5.3 SURROUNDING SITES: FEDERAL AGENCY LISTINGS

FEDERAL AGENCY LISTING(S)		
DATABASE	MINIMUM SEARCH DISTANCE (MILES)	PROPERTIES IDENTIFIED WITHIN SEARCH
		DISTANCE
NPL	1.0	0
De-listed NPL	0.5	0
CERCLIS/SEMS	0.5	0
CERCLIS-NFRAP/SEMS-	0.5	0
ARCHIVE	0.5	
RCRA-CORRACTS	1.0	0
RCRA-TSDF	0.5	0
RCRA-Generator	Adjoining Sites	0

No properties were identified within the specified search distances.

5.4 SURROUNDING SITES: STATE AGENCY LISTINGS

STATE ENVIRONMENTAL AGENCY LISTING(S)		
DATABASE	MINIMUM SEARCH DISTANCE (MILES)	PROPERTIES IDENTIFIED WITHIN SEARCH
		DISTANCE
State/Tribal Equivalent NPL	1.0	0
State/Tribal Equivalent CERCLIS	0.5	0
State/Tribal SWLF	0.5	0
State/Tribal Leaking Storage Tank	0.5	0
State/Tribal Registered	Adjoining Sites	0

STATE ENVIRONMENTAL AGENCY LISTING(S)		
DATABASE	MINIMUM SEARCH DISTANCE (MILES)	PROPERTIES IDENTIFIED WITHIN SEARCH DISTANCE
Storage Tank		
State/Tribal IC/EC Registries	Adjoining Sites	0
State/Tribal Voluntary Cleanup Sites	0.5	0
State/Tribal Brownfield Sites	0.5	0
State/Tribal SLIC (CA only)	0.5	0
Other State List	Adjoining Sites	0

No properties were identified within the specified search distances.

5.5 VAPOR ENCROACHMENT CONDITION

ODIC performed this Phase I ESA of the Property in conformance with the scope and limitations of ASTM Standard Practice E1527-13. It should be noted that ASTM Standard Practice E1527-13 does not necessarily comply with ASTM Standard Practice E2600-15 "Standard Guide for Vapor Encroachment Screening on Property Involved in Real Estate Transactions." For assessment of potential "vapor encroachment conditions" (VECs) and to determine if a "vapor intrusion condition" (VIC) exists on-site, additional investigation beyond ASTM Practice E1527-13 is required.

For the purposes of ASTM Standard Practice E1527-13, "migrate" and "migration" refers to the movement of *hazardous substances* or *petroleum products* in any form, including, for example, solid and liquid at the surface or subsurface, and vapor in the subsurface. Vapor migration in the subsurface is described in ASTM Standard Practice E2600-15; however, nothing in this practice (ASTM Standard Practice E1527-13) should be construed to require application of the ASTM Standard Practice E2600-15 to achieve compliance with all appropriate inquiries.

ODIC did not identify any indication that a significant release of chemicals of concern (COCs) that has occurred from historical/current use of the Property or nearby sites listed in the Standard Environmental Database discussed in Sections 5.3 and 5.4 of this *Report*, currently resulting in an unacceptable or adverse risk of vapor migration at the Property.

6.0 USER PROVIDED INFORMATION

6.1 USER PROVIDED INFORMATION

The United States Environmental Protection Agency (USEPA) All Appropriate Inquiry (AAI) and ASTM Standard Practice E1527-13 Phase I Standards require that the *Report User* conduct independent research and consider certain information before purchasing a property.

The purpose of this section is to describe tasks to be performed by the *User*. The "All Appropriate Inquiries" Final Rule (40 CFR Part 312) requires that these tasks be performed by or on behalf of a party seeking to qualify for an *landowner liability protections (LLP)* to CERCLA liability. While such information is not required to be provided to the *environmental professional*, the *environmental professional* shall request that the *User* provide the results of these tasks as such information can assist the *environmental professional* in identifying Recognized Environmental Conditions.

Per ASTM Standard Practice E1527-13, the "User" is defined as follows:

User—the party seeking to use Practice E 1527-13 to complete an environmental site assessment of the property. A User may include, without limitation, a potential purchaser of property, a potential tenant of property, an owner of property, a lender, or a property manager.

In order to qualify for one of the *Landowner Liability Protections (LLPs)* offered by the Small Business Liability Relief and Brownfields Revitalization Act of 2001 (the "*Brownfields Amendments*"), the *User* must conduct the following inquiries required by 40 CFR 312.25, 312.28, 312.29, 312.30, and 312.31. These inquiries must also be conducted by EPA Brownfield Assessment and Characterization grantees. The *User* should provide the following information to the *environmental professional*. Failure to conduct these inquiries could result in a determination that "*all appropriate inquiries*" is not complete.

USER/CUSTOMER QUESTIONNAIRE		
QUESTION	USER/CUSTOMER TO ANSWER	
	The <i>User</i> has not informed ODIC of any knowledge of cleanup liens filed or recorded against the Property.	
(1.) Environmental cleanup liens that are filed or recorded against the site (40 CFR 312.25). Reasonably Ascertainable Title and Judicial Records for Environmental Liens and Activity and Use Limitations. Are you aware of any environmental cleanup liens against the Property that are filed or recorded under federal, tribal, state or local law?	An environmental cleanup lien/AUL search is not required from ODIC as part of this Phase I ESA.	
	An Environmental Lien Search was not requested by the <i>User</i> of this <i>Report</i> ; however, based on our review of the California Department of Toxic	
	Substances Control (DTSC) EnviroStor Database no Environmental Liens or Activity of Use Limitations enforced by the DTSC against the Property were identified.	
	Source: http://www.envirostor.dtsc.ca.gov/public/deed rest rictions.asp	

(2.) Activity and land use limitations (AULs) that are in place on the site or that have been filed or recorded in a registry (40 CFR 312.26).

Reasonably Ascertainable Title and Judicial Records for Environmental Liens and Activity and Use Limitations.

Are you aware of any AULs, such as engineering controls, land use restrictions or institutional controls that are in place at the site and/or have been filed or recorded in a registry under federal, tribal, state or local law?

The *User* has not informed ODIC of any knowledge of activity or land use limitations associated with the Property.

An environmental cleanup lien/AUL search is not required from ODIC as part of this Phase I ESA.

An Environmental Lien Search was not requested by the *User* of this *Report*; however, based on our review of the California Department of Toxic Substances Control (DTSC) EnviroStor Database, no Environmental Liens or Activity of Use Limitations enforced by the DTSC against the Property were identified.

Source:

http://www.envirostor.dtsc.ca.gov/public/deed_rest_rictions.asp

(3.) Specialized knowledge or experience of the person seeking to qualify for the LLP (40 CFR 312.28).

As the *User* of this *ESA* do you have any specialized knowledge or experience related to the *Property* or nearby properties? For example, are you involved in the same line of business as the current or former *occupants* of the *Property* or an adjoining *property* so that you would have specialized knowledge of the chemicals and processes used by this type of business?

The *User* has not informed ODIC of any specialized knowledge or experience related to the Property or nearby properties.

(4.) Relationship of the purchase price to the fair market value of the *Property* if it were not contaminated (40 CFR 312.29).

Does the purchase price being paid for this *Property* reasonably reflect the fair market value of the *Property*? If you conclude that there is a difference, have you considered whether the lower purchase price is because contamination is known or believed to be present at the *Property*?

The *User* has not informed ODIC of any information pertaining to the purchase price with respect to the fair market value of the Property.

(5.) Commonly known or *reasonably* ascertainable information about the *Property* (40 CFR 312.30).

Are you aware of commonly known or reasonably ascertainable information about the Property that would help the Environmental Professional(EP) to identify conditions indicative of releases or threatened releases? For example, as User,

- (a.) Do you know the past uses of the *Property*?
- (b.) Do you know of specific chemicals that are present or once were present at the *Property*?
- (c.) Do you know of spills or other chemical releases that have taken place at the *Property*?
- (d.) Do you know of any environmental cleanups that have taken place at the *Property?*

The *User* has not informed ODIC of any commonly known or reasonably ascertainable information about the Property that would identify conditions indicative of releases or threatened releases, other than as described in Section 6.3 (Interviews), if applicable.

(6.) The degree of obviousness of the presence of likely presence of contamination at the *Property*, and the ability to detect the contamination by appropriate investigation (40 CFR 312.31).

As the *User* of this *ESA*, based on your knowledge and experience related to the *Property* are there any *obvious* indicators that point to the presence or likely presence of contamination at the *Property*?

The *User* has not informed ODIC of any obvious indicators that point to the presence or likely presence of contamination at the Property, other than as described in Section 6.3 (Interviews), if applicable.

6.2 PRELIMINARY TITLE REPORT OR LAND TITLE RECORDS

No Preliminary Title Reports, recorded Land Title Records, or Historical Chain of Title was reviewed during this ESA. ODIC's scope of investigation as well as the contractual agreement between ODIC and the Client does not include obtaining and/or reviewing a Preliminary Title Reports, recorded Land Title Records, or Historical Chain of Title.

6.3 INTERVIEWS

Interview with Owner		
Interview Details		
Reason for no interview	The Property owner was not available for an interviewed during the course of this assessment.	

7.0 CONCLUSIONS

ODIC Environmental (ODIC) performed a Phase I Environmental Site Assessment of the Property in conformance with the scope and limitations of ASTM Standard Practice E1527-13. ASTM Standard Practice E1527-13 defines a *Recognized Environmental Condition (REC)* as the presence or likely presence of any *hazardous substances* or *petroleum products* in, on, or at a *Property*: (1) due to *release* to the *environment*; (2) under conditions indicative of a *release* to the *environment*; or (3) under conditions that pose a *material threat* of a future *release* to the *environment*. Conditions determined to be *de minimis* generally do not present a threat to human health or the *environment* and that generally would not be the subject of an enforcement action if brought to the attention of appropriate governmental agencies. Conditions determined to be *de minimis* conditions are not *Recognized Environmental Conditions*.

A Historical Recognized Environmental Condition (HREC) is a past release of any hazardous substances or petroleum products that has occurred in connection with the Property and has been addressed to the satisfaction of the applicable regulatory authority or meeting unrestricted use criteria established by a regulatory authority, without subjecting the Property to any required controls (for example, Property use restrictions, activity and use limitations, institutional controls, or engineering controls).

A Controlled Recognized Environmental Condition (CREC) is a Recognized Environmental Condition resulting from a past release of hazardous substances or petroleum products that has been addressed to the satisfaction of the applicable regulatory authority (for example, as evidenced by the issuance of a no further action letter or equivalent, or meeting risk-based criteria established by regulatory authority), with hazardous substances or petroleum products allowed to remain in place subject to the implementation of required controls (for example, Property use restrictions, activity and use limitations, institutional controls, or engineering controls).

Conclusions and Findings	
ODIC performed a Phase I Environmental Site Assessment of the Property in conformance with the scope and limitations of ASTM Standard Practice E1527-13. This environmental assessment has revealed the following in connection with the Property:	
REC identified: HREC identified: CREC identified: Significant data gap identified:	 Yes ⋈ No Yes ⋈ No Yes ⋈ No Yes ⋈ No
Refer to Section 8.0, Recommendations and Opinions, for further details.	

8.0 RECOMMENDATIONS AND OPINIONS

ODIC performed a Phase I Environmental Site Assessment of the Property in conformance with the scope and limitations of ASTM Standard Practice E1527-13.

This environmental assessment has revealed no Recognized Environmental Conditions (RECs), Controlled Recognized Environmental Conditions (CRECs), or Historical Recognized Environmental Conditions (HRECs) in connection with the Property. ODIC recommends No Further Investigation at this time.

9.0 REFERENCES

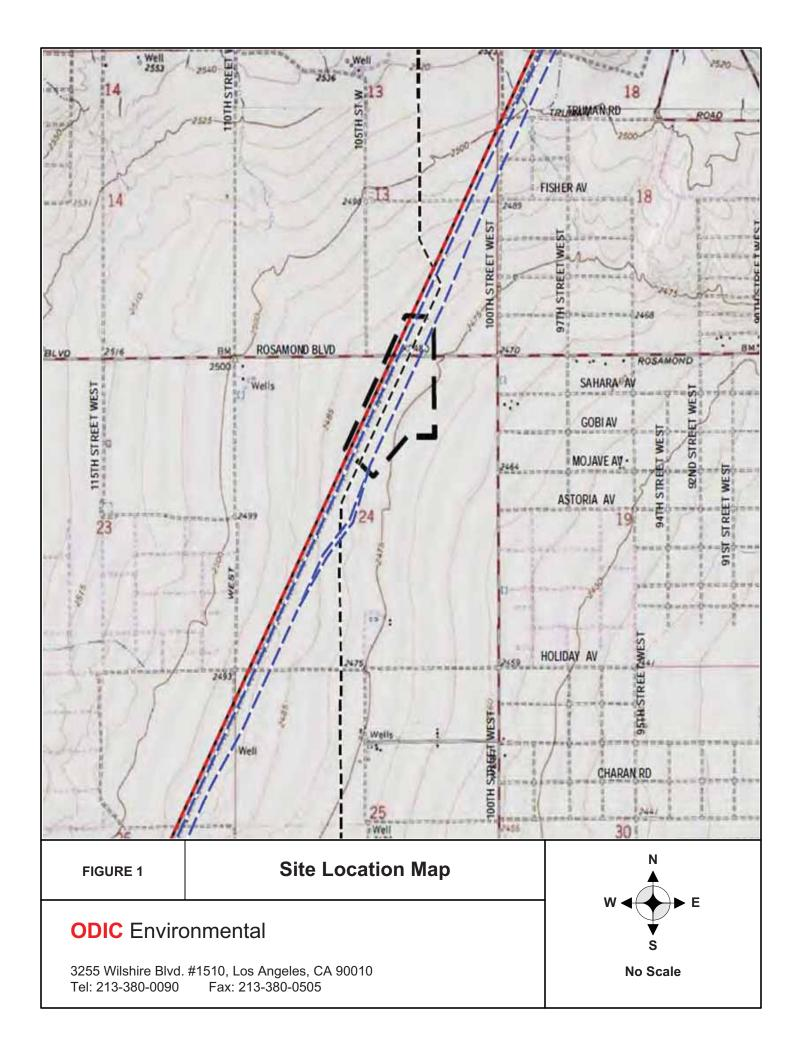
During the preparation of this *Report*, a number of sources were contacted, individuals were interviewed, and various federal, state, county or local municipal agencies were consulted. Documentation applicable to the Property in those departments and agencies was requested and reviewed when and where reasonably ascertainable, as detailed in ASTM Standard Practice E1527-13. Individuals listed without phone numbers were contacted in person or by e-mail. Reference sources for site-specific information, hydrogeologic setting, technical data, historical research data, environmental reports and other records used are identified throughout this *Report* in corresponding sections. Any additional reference sources not cited in each applicable section of this *Report*, if applicable, are disclosed in this section.

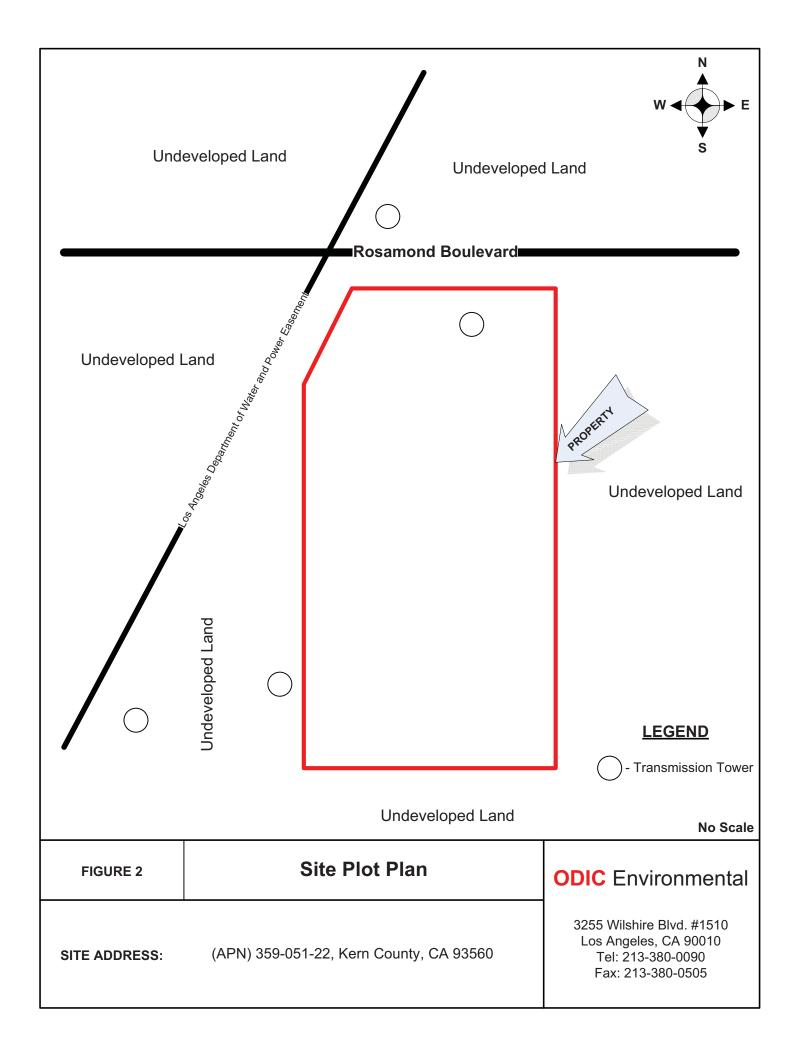
- ASTM Standard Practice for Environmental Site Assessments: Phase I Environmental Site Assessment Process, ASTM Designation E1527-13
- EDR Radius Map Report
- EDR Historical City Directories
- EDR Historical Sanborn Fire Insurance Maps
- EDR Historical Aerial Photographs
- EDR Historical Topographic Maps
- Current USGS 7.5 Minute Topographic Map
- Historical Aerial Photographs http://www.historicaerials.com/
- Google Earth
 http://earth.google.com/
- United States Environmental Protection Agency, EPA Map of Radon Zones (Document EPA-402-R-93-071)

https://www.epa.gov/radon/find-information-about-local-radon-zones-and-state-contact-information#radonmap

- California Water Resources Control Board GeoTracker online database http://geotracker.waterboards.ca.gov/default.asp
- Department of Toxic Substances Control ENVIROSTOR online database http://www.envirostor.dtsc.ca.gov/public/Default.asp
- Department of Toxic Substances Control Hazardous Waste Tracking System online database http://hwts.dtsc.ca.gov/report_search.cfm?id=5

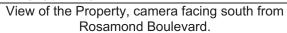
APPENDIX A PROPERTY LOCATION MAP / PLOT PLAN





APPENDIX B PROPERTY & VICINITY PHOTOGRAPHS

View of the Property, camera facing southwest from Rosamond Boulevard.







View of the Property, camera facing south form the north-central portion of the site.

View of the Property, camera facing southeast form the northern portion of the site.






View of the northern portion of the Property along Rosamond Boulevard, camera facing east.

View of the northern portion of the Property, camera facing southeast.







View of Rosamond Boulevard, camera facing View of the adjacent property to the north. east. View of the Los Angeles Department of Water and Power easement and transmission power lines. View of the adjacent property to the northwest. View of Rosamond Boulevard, camera facing east-southeast. View of the adjacent property to the east.

APPENDIX C REGULATORY DATABASE REPORT

6364855-ESAI

Rosamond Switching Station Rosamond, CA 93560

Inquiry Number: 5273715.2s

April 27, 2018

The EDR Radius Map™ Report with GeoCheck®



6 Armstrong Road, 4th floor Shelton, CT 06484 Toll Free: 800.352.0050 www.edrnet.com

TABLE OF CONTENTS

SECTION	PAGE
Executive Summary	ES1
Overview Map.	2
Detail Map.	3
Map Findings Summary	4
Map Findings	
Orphan Summary	
Government Records Searched/Data Currency Tracking	GR-1
GEOCHECK ADDENDUM	
Physical Setting Source Addendum	A-1
Physical Setting Source Summary	A-2
Physical Setting SSURGO Soil Map.	A-5
Physical Setting Source Map.	A-10
Physical Setting Source Map Findings.	A-12
Physical Setting Source Records Searched	PSGR-1

Thank you for your business.
Please contact EDR at 1-800-352-0050
with any questions or comments.

Disclaimer - Copyright and Trademark Notice

This Report contains certain information obtained from a variety of public and other sources reasonably available to Environmental Data Resources, Inc. It cannot be concluded from this Report that coverage information for the target and surrounding properties does not exist from other sources. NO WARRANTY EXPRESSED OR IMPLIED, IS MADE WHATSOEVER IN CONNECTION WITH THIS REPORT. ENVIRONMENTAL DATA RESOURCES, INC. SPECIFICALLY DISCLAIMS THE MAKING OF ANY SUCH WARRANTIES, INCLUDING WITHOUT LIMITATION, MERCHANTABILITY OR FITNESS FOR A PARTICULAR USE OR PURPOSE. ALL RISK IS ASSUMED BY THE USER. IN NO EVENT SHALL ENVIRONMENTAL DATA RESOURCES, INC. BE LIABLE TO ANYONE, WHETHER ARISING OUT OF ERRORS OR OMISSIONS, NEGLIGENCE, ACCIDENT OR ANY OTHER CAUSE, FOR ANY LOSS OF DAMAGE, INCLUDING, WITHOUT LIMITATION, SPECIAL, INCIDENTAL, CONSEQUENTIAL, OR EXEMPLARY DAMAGES. ANY LIABILITY ON THE PART OF ENVIRONMENTAL DATA RESOURCES, INC. IS STRICTLY LIMITED TO A REFUND OF THE AMOUNT PAID FOR THIS REPORT. Purchaser accepts this Report "AS IS". Any analyses, estimates, ratings, environmental risk levels or risk codes provided in this Report are provided for illustrative purposes only, and are not intended to provide, nor should they be interpreted as providing any facts regarding, or prediction or forecast of, any environmental risk for any property. Only a Phase I Environmental Site Assessment performed by an environmental professional can provide information regarding the environmental risk for any property. Additionally, the information provided in this Report is not to be construed as legal advice.

Copyright 2018 by Environmental Data Resources, Inc. All rights reserved. Reproduction in any media or format, in whole or in part, of any report or map of Environmental Data Resources, Inc., or its affiliates, is prohibited without prior written permission.

EDR and its logos (including Sanborn and Sanborn Map) are trademarks of Environmental Data Resources, Inc. or its affiliates. All other trademarks used herein are the property of their respective owners.

A search of available environmental records was conducted by Environmental Data Resources, Inc (EDR). The report was designed to assist parties seeking to meet the search requirements of EPA's Standards and Practices for All Appropriate Inquiries (40 CFR Part 312), the ASTM Standard Practice for Environmental Site Assessments (E 1527-13), the ASTM Standard Practice for Environmental Site Assessments for Forestland or Rural Property (E 2247-16), the ASTM Standard Practice for Limited Environmental Due Diligence: Transaction Screen Process (E 1528-14) or custom requirements developed for the evaluation of environmental risk associated with a parcel of real estate.

TARGET PROPERTY INFORMATION

ADDRESS

ROSAMOND SWITCHING STATION ROSAMOND, CA 93560

COORDINATES

Latitude (North): 34.8608390 - 34° 51' 39.02" Longitude (West): 118.3163330 - 118° 18' 58.79"

Universal Tranverse Mercator: Zone 11 UTM X (Meters): 379673.0 UTM Y (Meters): 3858203.8

Elevation: 2480 ft. above sea level

USGS TOPOGRAPHIC MAP ASSOCIATED WITH TARGET PROPERTY

Target Property Map: 5630793 LITTLE BUTTES, CA

Version Date: 2012

North Map: 5630781 WILLOW SPRINGS, CA

Version Date: 2012

AERIAL PHOTOGRAPHY IN THIS REPORT

Portions of Photo from: 20140705, 20140515

Source: USDA

MAPPED SITES SUMMARY

Target Property Address: ROSAMOND SWITCHING STATION ROSAMOND, CA 93560

Click on Map ID to see full detail.

MAP RELATIVE DIST (ft. & mi.)

ID SITE NAME ADDRESS DATABASE ACRONYMS ELEVATION DIRECTION

NO MAPPED SITES FOUND

TARGET PROPERTY SEARCH RESULTS

The target property was not listed in any of the databases searched by EDR.

DATABASES WITH NO MAPPED SITES

No mapped sites were found in EDR's search of available ("reasonably ascertainable ") government records either on the target property or within the search radius around the target property for the following databases:

STANDARD ENVIRONMENTAL RECORDS

Federal	NPL	site	list

NPL LIENS..... Federal Superfund Liens

Federal Delisted NPL site list

Delisted NPL...... National Priority List Deletions

Federal CERCLIS list

FEDERAL FACILITY...... Federal Facility Site Information listing SEMS...... Superfund Enterprise Management System

Federal CERCLIS NFRAP site list

SEMS-ARCHIVE...... Superfund Enterprise Management System Archive

Federal RCRA CORRACTS facilities list

CORRACTS..... Corrective Action Report

Federal RCRA non-CORRACTS TSD facilities list

RCRA-TSDF...... RCRA - Treatment, Storage and Disposal

Federal RCRA generators list

RCRA-LQG______RCRA - Large Quantity Generators RCRA-SQG______RCRA - Small Quantity Generators

RCRA-CESQG...... RCRA - Conditionally Exempt Small Quantity Generator

Federal institutional controls / engineering controls registries

LUCIS...... Land Use Control Information System US ENG CONTROLS...... Engineering Controls Sites List

US INST CONTROL..... Sites with Institutional Controls

Federal ERNS list

ERNS..... Emergency Response Notification System

State- and tribal - equivalent NPL

RESPONSE...... State Response Sites

State- and tribal - equivalent CERCLIS

ENVIROSTOR..... EnviroStor Database

State and tribal landfill and/or solid waste disposal site lists

SWF/LF..... Solid Waste Information System

State and tribal leaking storage tank lists

LUST______ Geotracker's Leaking Underground Fuel Tank Report INDIAN LUST_____ Leaking Underground Storage Tanks on Indian Land

SLIC..... Statewide SLIC Cases

State and tribal registered storage tank lists

FEMA UST...... Underground Storage Tank Listing

UST..... Active UST Facilities

AST..... Aboveground Petroleum Storage Tank Facilities INDIAN UST..... Underground Storage Tanks on Indian Land

State and tribal voluntary cleanup sites

INDIAN VCP......Voluntary Cleanup Priority Listing VCP......Voluntary Cleanup Program Properties

State and tribal Brownfields sites

BROWNFIELDS..... Considered Brownfieds Sites Listing

ADDITIONAL ENVIRONMENTAL RECORDS

Local Brownfield lists

US BROWNFIELDS..... A Listing of Brownfields Sites

Local Lists of Landfill / Solid Waste Disposal Sites

WMUDS/SWAT..... Waste Management Unit Database

SWRCY..... Recycler Database

HAULERS...... Registered Waste Tire Haulers Listing

ODI...... Open Dump Inventory

IHS OPEN DUMPS..... Open Dumps on Indian Land

Local Lists of Hazardous waste / Contaminated Sites

US HIST CDL..... Delisted National Clandestine Laboratory Register

HIST Cal-Sites_____ Historical Calsites Database

SCH......School Property Evaluation Program

US CDL...... National Clandestine Laboratory Register

Local Lists of Registered Storage Tanks

SWEEPS UST...... SWEEPS UST Listing

HIST UST..... Hazardous Substance Storage Container Database

CA FID UST..... Facility Inventory Database

Local Land Records

LIENS...... Environmental Liens Listing
LIENS 2...... CERCLA Lien Information
DEED....... Deed Restriction Listing

Records of Emergency Release Reports

HMIRS...... Hazardous Materials Information Reporting System CHMIRS..... California Hazardous Material Incident Report System

LDS...... Land Disposal Sites Listing
MCS..... Military Cleanup Sites Listing
SPILLS 90..... SPILLS 90 data from FirstSearch

Other Ascertainable Records

RCRA NonGen / NLR RCRA - Non Generators / No Longer Regulated

FUDS....... Formerly Used Defense Sites DOD...... Department of Defense Sites

SCRD DRYCLEANERS...... State Coalition for Remediation of Drycleaners Listing

US FIN ASSUR..... Financial Assurance Information

EPA WATCH LIST..... EPA WATCH LIST

2020 COR ACTION....... 2020 Corrective Action Program List

TSCA..... Toxic Substances Control Act

TRIS...... Toxic Chemical Release Inventory System

RAATS_____RCRA Administrative Action Tracking System

ICIS...... Integrated Compliance Information System

Act)/TSCA (Toxic Substances Control Act)

COAL ASH EPA...... Coal Combustion Residues Surface Impoundments List

PCB TRANSFORMER...... PCB Transformer Registration Database

RADINFO...... Radiation Information Database

HIST FTTS..... FIFRA/TSCA Tracking System Administrative Case Listing

DOT OPS...... Incident and Accident Data

CONSENT..... Superfund (CERCLA) Consent Decrees

INDIAN RESERV..... Indian Reservations

FUSRAP_____Formerly Utilized Sites Remedial Action Program

UMTRA..... Uranium Mill Tailings Sites

LEAD SMELTERS..... Lead Smelter Sites

US AIRS...... Aerometric Information Retrieval System Facility Subsystem

US MINES..... Mines Master Index File

ABANDONED MINES..... Abandoned Mines

FINDS......Facility Index System/Facility Registry System

UXO...... Unexploded Ordnance Sites

ECHO..... Enforcement & Compliance History Information DOCKET HWC..... Hazardous Waste Compliance Docket Listing

FUELS PROGRAM...... EPA Fuels Program Registered Listing CA BOND EXP. PLAN...... Bond Expenditure Plan

Cortese "Cortese" Hazardous Waste & Substances Sites List
CUPA Listings CUPA Resources List

DRYCLEANERS..... Cleaner Facilities EMI_____ Emissions Inventory Data ENF..... Enforcement Action Listing

Financial Assurance Information Listing

HAZNET..... Facility and Manifest Data

ICE.....ICE

HIST CORTESE..... Hazardous Waste & Substance Site List HWP..... EnviroStor Permitted Facilities Listing

HWT...... Registered Hazardous Waste Transporter Database

MINES..... Mines Site Location Listing

MWMP..... Medical Waste Management Program Listing

NPDES Permits Listing

PEST LIC...... Pesticide Regulation Licenses Listing PROC...... Certified Processors Database

Notify 65..... Proposition 65 Records

UIC Listing WASTEWATER PITS Oil Wastewater Pits Listing WDS..... Waste Discharge System

WIP..... Well Investigation Program Case List

EDR HIGH RISK HISTORICAL RECORDS

EDR Exclusive Records

EDR MGP..... EDR Proprietary Manufactured Gas Plants EDR Hist Auto_____ EDR Exclusive Historical Auto Stations EDR Hist Cleaner EDR Exclusive Historical Cleaners

EDR RECOVERED GOVERNMENT ARCHIVES

Exclusive Recovered Govt. Archives

RGA LUST...... Recovered Government Archive Leaking Underground Storage Tank


SURROUNDING SITES: SEARCH RESULTS

Surrounding sites were not identified.

Unmappable (orphan) sites are not considered in the foregoing analysis.

There were no unmapped sites in this report.

OVERVIEW MAP - 5273715.2S



SITE NAME: 6364855-ESAI

ADDRESS:

LAT/LONG:

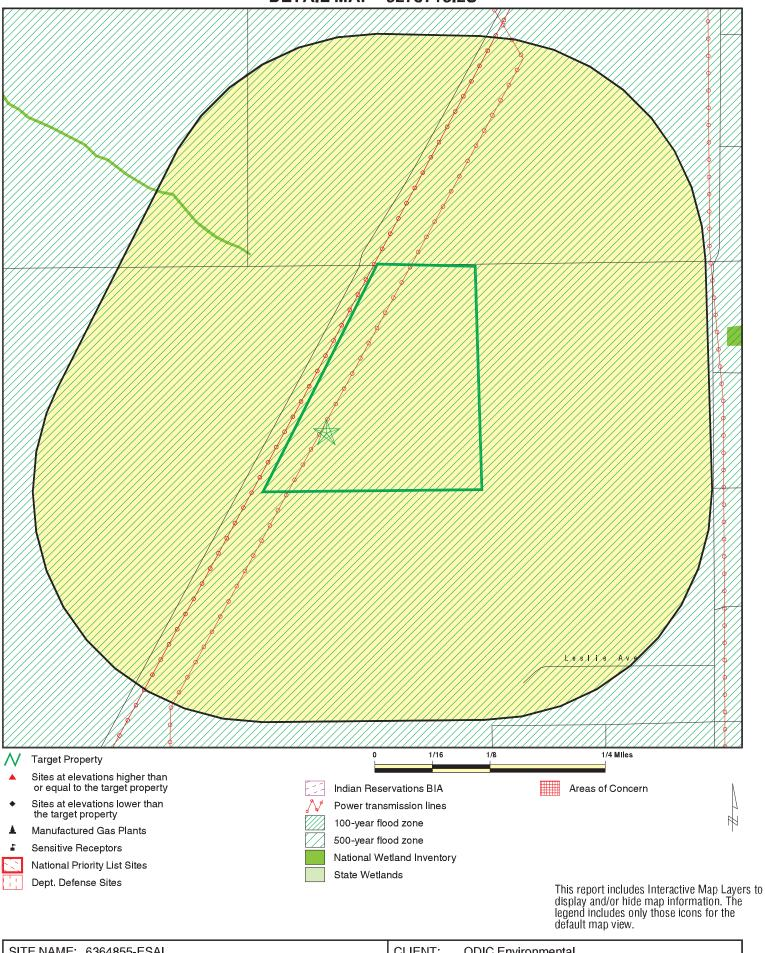
Rosamond Switching Station

Rosamond CA 93560

34.860839 / 118.316333

CLIENT: ODIC Environmental CONTACT: Frank Trinidad INQUIRY #: 5273715.2s DATE: April 27, 2018 12:55 pm

DETAIL MAP - 5273715.2S



 SITE NAME:
 6364855-ESAI
 CLIENT:
 ODIC Environmental

 ADDRESS:
 Rosamond Switching Station
 CONTACT:
 Frank Trinidad

 Rosamond CA 93560
 INQUIRY #:
 5273715.2s

 LAT/LONG:
 34.860839 / 118.316333
 DATE:
 April 27, 2018 12:58 pm

Database	Search Distance (Miles)	Target Property	< 1/8	1/8 - 1/4	1/4 - 1/2	1/2 - 1	> 1	Total Plotted
STANDARD ENVIRONMENT	TAL RECORDS							
Federal NPL site list								
NPL Proposed NPL NPL LIENS	1.000 1.000 0.001		0 0 0	0 0 NR	0 0 NR	0 0 NR	NR NR NR	0 0 0
Federal Delisted NPL sit	e list							
Delisted NPL	1.000		0	0	0	0	NR	0
Federal CERCLIS list								
FEDERAL FACILITY SEMS	0.500 0.500		0 0	0 0	0 0	NR NR	NR NR	0 0
Federal CERCLIS NFRA	P site list							
SEMS-ARCHIVE	0.500		0	0	0	NR	NR	0
Federal RCRA CORRAC	TS facilities lis	st						
CORRACTS	1.000		0	0	0	0	NR	0
Federal RCRA non-COR	RACTS TSD fa	acilities list						
RCRA-TSDF	0.500		0	0	0	NR	NR	0
Federal RCRA generator	rs list							
RCRA-LQG RCRA-SQG RCRA-CESQG	0.250 0.250 0.250		0 0 0	0 0 0	NR NR NR	NR NR NR	NR NR NR	0 0 0
Federal institutional con engineering controls reg								
LUCIS US ENG CONTROLS US INST CONTROL	0.500 0.500 0.500		0 0 0	0 0 0	0 0 0	NR NR NR	NR NR NR	0 0 0
Federal ERNS list								
ERNS	0.001		0	NR	NR	NR	NR	0
State- and tribal - equiva	lent NPL							
RESPONSE	1.000		0	0	0	0	NR	0
State- and tribal - equiva	lent CERCLIS	;						
ENVIROSTOR	1.000		0	0	0	0	NR	0
State and tribal landfill a solid waste disposal site								
SWF/LF	0.500		0	0	0	NR	NR	0
State and tribal leaking	storage tank li	ists						
LUST	0.500		0	0	0	NR	NR	0

Database	Search Distance (Miles)	Target Property	< 1/8	1/8 - 1/4	1/4 - 1/2	1/2 - 1	> 1	Total Plotted
INDIAN LUST SLIC	0.500 0.500		0	0	0	NR NR	NR NR	0
State and tribal registere	d storage taı	nk lists						
FEMA UST UST AST INDIAN UST	0.250 0.250 0.250 0.250		0 0 0 0	0 0 0	NR NR NR NR	NR NR NR NR	NR NR NR NR	0 0 0
State and tribal voluntary	cleanup site	es						
INDIAN VCP VCP	0.500 0.500		0 0	0 0	0 0	NR NR	NR NR	0 0
State and tribal Brownfie	lds sites							
BROWNFIELDS	0.500		0	0	0	NR	NR	0
ADDITIONAL ENVIRONMEN	TAL RECORD	<u>s</u>						
Local Brownfield lists								
US BROWNFIELDS	0.500		0	0	0	NR	NR	0
Local Lists of Landfill / S Waste Disposal Sites	olid							
WMUDS/SWAT SWRCY HAULERS INDIAN ODI DEBRIS REGION 9 ODI IHS OPEN DUMPS	0.500 0.500 0.001 0.500 0.500 0.500 0.500		0 0 0 0 0 0	0 0 NR 0 0 0	0 0 NR 0 0 0	NR NR NR NR NR NR	NR NR NR NR NR NR	0 0 0 0 0 0
Local Lists of Hazardous Contaminated Sites	waste /							
US HIST CDL HIST Cal-Sites SCH CDL Toxic Pits US CDL	0.001 1.000 0.250 0.001 1.000 0.001		0 0 0 0 0	NR 0 0 NR 0 NR	NR 0 NR NR 0 NR	NR 0 NR NR 0 NR	NR NR NR NR NR	0 0 0 0 0
Local Lists of Registered Storage Tanks								
SWEEPS UST HIST UST CA FID UST	0.250 0.250 0.250		0 0 0	0 0 0	NR NR NR	NR NR NR	NR NR NR	0 0 0
Local Land Records								
LIENS LIENS 2 DEED	0.001 0.001 0.500		0 0 0	NR NR 0	NR NR 0	NR NR NR	NR NR NR	0 0 0
Records of Emergency Release Reports								
HMIRS	0.001		0	NR	NR	NR	NR	0

Database	Search Distance (Miles)	Target Property	< 1/8	1/8 - 1/4	1/4 - 1/2	1/2 - 1	> 1	Total Plotted
CHMIRS LDS MCS SPILLS 90	0.001 0.001 0.001 0.001		0 0 0	NR NR NR NR	NR NR NR NR	NR NR NR NR	NR NR NR NR	0 0 0
Other Ascertainable Rec			Ü	IVIX	1417	IVIX	IVIX	O
RCRA NonGen / NLR	0.250		0	0	NR	NR	NR	0
FUDS	1.000		Ő	Ő	0	0	NR	Ő
DOD	1.000		0	0	0	0	NR	0
SCRD DRYCLEANERS	0.500		0	0	0	NR	NR	0
US FIN ASSUR EPA WATCH LIST	0.001 0.001		0 0	NR NR	NR NR	NR NR	NR NR	0 0
2020 COR ACTION	0.250		0	0	NR	NR	NR	0
TSCA	0.001		0	NR	NR	NR	NR	0
TRIS	0.001		0	NR	NR	NR	NR	0
SSTS	0.001		0	NR	NR	NR	NR	0
ROD	1.000		0	0	0	0	NR	0
RMP	0.001		0	NR	NR	NR	NR	0
RAATS PRP	0.001 0.001		0 0	NR NR	NR NR	NR NR	NR NR	0 0
PADS	0.001		0	NR	NR	NR	NR	0
ICIS	0.001		Ö	NR	NR	NR	NR	Ö
FTTS	0.001		0	NR	NR	NR	NR	0
MLTS	0.001		0	NR	NR	NR	NR	0
COAL ASH DOE	0.001		0	NR	NR	NR	NR	0
COAL ASH EPA PCB TRANSFORMER	0.500 0.001		0 0	0 NR	0 NR	NR NR	NR NR	0 0
RADINFO	0.001		0	NR	NR	NR	NR	0
HIST FTTS	0.001		0	NR	NR	NR	NR	0
DOT OPS	0.001		0	NR	NR	NR	NR	0
CONSENT	1.000		0	0	0	0	NR	0
INDIAN RESERV	0.001		0	NR	NR	NR	NR	0
FUSRAP	1.000		0	0	0	0	NR	0
UMTRA LEAD SMELTERS	0.500 0.001		0 0	0 NR	0 NR	NR NR	NR NR	0 0
US AIRS	0.001		0	NR	NR	NR	NR	0
US MINES	0.250		Ö	0	NR	NR	NR	Ö
ABANDONED MINES	0.001		0	NR	NR	NR	NR	0
FINDS	0.001		0	NR	NR	NR	NR	0
UXO	1.000		0	0	0	0	NR	0
ECHO	0.001		0	NR	NR	NR	NR	0
DOCKET HWC FUELS PROGRAM	0.001 0.250		0 0	NR 0	NR NR	NR NR	NR NR	0 0
CA BOND EXP. PLAN	1.000		0	0	0	0	NR	0
Cortese	0.500		Ö	0	Ō	NR	NR	Ö
CUPA Listings	0.250		0	0	NR	NR	NR	0
DRYCLEANERS	0.250		0	0	NR	NR	NR	0
EMI	0.001		0	NR	NR	NR	NR	0
ENF Financial Assurance	0.001 0.001		0 0	NR NR	NR NR	NR NR	NR NR	0 0
HAZNET	0.001		0	NR	NR	NR	NR	0

Search Distance Target (Miles) Property < 1/8 1/8 - 1/4 1/4 - 1	Total				
ICE 0.001 0 NR NR	NR NR 0				
HIST CORTESE 0.500 0 0	NR NR 0				
HWP 1.000 0 0	0 NR 0				
HWT 0.250 0 0 NR	NR NR 0				
MINES 0.001 0 NR NR	NR NR 0				
MWMP 0.250 0 0 NR	NR NR 0				
NPDES 0.001 0 NR NR	NR NR 0				
PEST LIC 0.001 0 NR NR PROC 0.500 0 0 0 0	NR NR 0 NR NR 0				
Notify 65 1.000 0 0 0	NR NR 0 0 NR 0				
UIC 0.001 0 NR NR	NR NR 0				
WASTEWATER PITS 0.500 0 0 0	NR NR 0				
WDS 0.001 0 NR NR	NR NR 0				
WIP 0.250 0 0 NR	NR NR 0				
EDR HIGH RISK HISTORICAL RECORDS					
EDR Exclusive Records					
EDR MGP 1.000 0 0	0 NR 0				
EDR Hist Auto 0.125 0 NR NR	NR NR 0				
EDR Hist Cleaner 0.125 0 NR NR	NR NR 0				
EDR RECOVERED GOVERNMENT ARCHIVES					
Exclusive Recovered Govt. Archives					
RGA LF 0.001 0 NR NR	NR NR 0				
RGA LUST 0.001 0 NR NR	NR NR 0				
- Totals 0 0 0 0	0 0 0				

NOTES:

TP = Target Property

NR = Not Requested at this Search Distance

Sites may be listed in more than one database

Map ID		MAP FINDINGS		
Direction				
Distance				EDR ID Number
Elevation	Site		Database(s)	EPA ID Number

NO SITES FOUND

Zip Database(s)	
Zip	
Site Address	
Site Name	NO SITES FOUND
EDR ID Sit	
City	

ORPHAN SUMMARY

Count: 0 records.

To maintain currency of the following federal and state databases, EDR contacts the appropriate governmental agency on a monthly or quarterly basis, as required.

Number of Days to Update: Provides confirmation that EDR is reporting records that have been updated within 90 days from the date the government agency made the information available to the public.

STANDARD ENVIRONMENTAL RECORDS

Federal NPL site list

NPL: National Priority List

National Priorities List (Superfund). The NPL is a subset of CERCLIS and identifies over 1,200 sites for priority cleanup under the Superfund Program. NPL sites may encompass relatively large areas. As such, EDR provides polygon coverage for over 1,000 NPL site boundaries produced by EPA's Environmental Photographic Interpretation Center (EPIC) and regional EPA offices.

Date of Government Version: 12/11/2017 Source: EPA
Date Data Arrived at EDR: 12/22/2017 Telephone: N/A

Number of Days to Update: 14 Next Scheduled EDR Contact: 07/16/2018
Data Release Frequency: Quarterly

NPL Site Boundaries

Sources

EPA's Environmental Photographic Interpretation Center (EPIC)

Telephone: 202-564-7333

EPA Region 1 EPA Region 6

Telephone 617-918-1143 Telephone: 214-655-6659

EPA Region 3 EPA Region 7

Telephone 215-814-5418 Telephone: 913-551-7247

EPA Region 4 EPA Region 8

Telephone 404-562-8033 Telephone: 303-312-6774

EPA Region 5 EPA Region 9

Telephone 312-886-6686 Telephone: 415-947-4246

EPA Region 10

Telephone 206-553-8665

Proposed NPL: Proposed National Priority List Sites

A site that has been proposed for listing on the National Priorities List through the issuance of a proposed rule in the Federal Register. EPA then accepts public comments on the site, responds to the comments, and places on the NPL those sites that continue to meet the requirements for listing.

Date of Government Version: 12/11/2017 Source: EPA
Date Data Arrived at EDR: 12/22/2017 Telephone: N/A

Number of Days to Update: 14 Next Scheduled EDR Contact: 07/16/2018
Data Release Frequency: Quarterly

NPL LIENS: Federal Superfund Liens

Federal Superfund Liens. Under the authority granted the USEPA by CERCLA of 1980, the USEPA has the authority to file liens against real property in order to recover remedial action expenditures or when the property owner received notification of potential liability. USEPA compiles a listing of filed notices of Superfund Liens.

Source: EPA

Date of Government Version: 10/15/1991 Date Data Arrived at EDR: 02/02/1994 Date Made Active in Reports: 03/30/1994

Number of Days to Update: 56

Telephone: 202-564-4267 Last EDR Contact: 08/15/2011

Next Scheduled EDR Contact: 11/28/2011 Data Release Frequency: No Update Planned

Federal Delisted NPL site list

Delisted NPL: National Priority List Deletions

The National Oil and Hazardous Substances Pollution Contingency Plan (NCP) establishes the criteria that the EPA uses to delete sites from the NPL. In accordance with 40 CFR 300.425.(e), sites may be deleted from the NPL where no further response is appropriate.

Date of Government Version: 12/11/2017 Date Data Arrived at EDR: 12/22/2017 Date Made Active in Reports: 01/05/2018

Number of Days to Update: 14

Source: EPA Telephone: N/A

Last EDR Contact: 04/06/2018

Next Scheduled EDR Contact: 07/16/2018 Data Release Frequency: Quarterly

Federal CERCLIS list

FEDERAL FACILITY: Federal Facility Site Information listing

A listing of National Priority List (NPL) and Base Realignment and Closure (BRAC) sites found in the Comprehensive Environmental Response, Compensation and Liability Information System (CERCLIS) Database where EPA Federal Facilities Restoration and Reuse Office is involved in cleanup activities.

Date of Government Version: 11/07/2016 Date Data Arrived at EDR: 01/05/2017 Date Made Active in Reports: 04/07/2017

Number of Days to Update: 92

Source: Environmental Protection Agency

Telephone: 703-603-8704 Last EDR Contact: 04/06/2018

Next Scheduled EDR Contact: 07/16/2018 Data Release Frequency: Varies

SEMS: Superfund Enterprise Management System

SEMS (Superfund Enterprise Management System) tracks hazardous waste sites, potentially hazardous waste sites, and remedial activities performed in support of EPA's Superfund Program across the United States. The list was formerly know as CERCLIS, renamed to SEMS by the EPA in 2015. The list contains data on potentially hazardous waste sites that have been reported to the USEPA by states, municipalities, private companies and private persons, pursuant to Section 103 of the Comprehensive Environmental Response, Compensation, and Liability Act (CERCLA). This dataset also contains sites which are either proposed to or on the National Priorities List (NPL) and the sites which are in the screening and assessment phase for possible inclusion on the NPL.

Date of Government Version: 01/09/2018 Date Data Arrived at EDR: 02/06/2018 Date Made Active in Reports: 04/13/2018

Number of Days to Update: 66

Source: EPA

Telephone: 800-424-9346 Last EDR Contact: 04/20/2018

Next Scheduled EDR Contact: 07/30/2018 Data Release Frequency: Quarterly

Federal CERCLIS NFRAP site list

SEMS-ARCHIVE: Superfund Enterprise Management System Archive

SEMS-ARCHIVE (Superfund Enterprise Management System Archive) tracks sites that have no further interest under the Federal Superfund Program based on available information. The list was formerly known as the CERCLIS-NFRAP, renamed to SEMS ARCHIVE by the EPA in 2015. EPA may perform a minimal level of assessment work at a site while it is archived if site conditions change and/or new information becomes available. Archived sites have been removed and archived from the inventory of SEMS sites. Archived status indicates that, to the best of EPA's knowledge, assessment at a site has been completed and that EPA has determined no further steps will be taken to list the site on the National Priorities List (NPL), unless information indicates this decision was not appropriate or other considerations require a recommendation for listing at a later time. The decision does not necessarily mean that there is no hazard associated with a given site; it only means that based upon available information, the location is not judged to be potential NPL site.

Date of Government Version: 01/09/2018 Date Data Arrived at EDR: 02/06/2018 Date Made Active in Reports: 04/13/2018

Number of Days to Update: 66

Source: EPA

Telephone: 800-424-9346 Last EDR Contact: 04/20/2018

Next Scheduled EDR Contact: 07/30/2018
Data Release Frequency: Quarterly

Federal RCRA CORRACTS facilities list

CORRACTS: Corrective Action Report

CORRACTS identifies hazardous waste handlers with RCRA corrective action activity.

Date of Government Version: 12/11/2017 Date Data Arrived at EDR: 12/26/2017 Date Made Active in Reports: 02/09/2018

Number of Days to Update: 45

Source: EPA

Telephone: 800-424-9346 Last EDR Contact: 03/28/2018

Next Scheduled EDR Contact: 07/09/2018
Data Release Frequency: Quarterly

Federal RCRA non-CORRACTS TSD facilities list

RCRA-TSDF: RCRA - Treatment, Storage and Disposal

RCRAInfo is EPA's comprehensive information system, providing access to data supporting the Resource Conservation and Recovery Act (RCRA) of 1976 and the Hazardous and Solid Waste Amendments (HSWA) of 1984. The database includes selective information on sites which generate, transport, store, treat and/or dispose of hazardous waste as defined by the Resource Conservation and Recovery Act (RCRA). Transporters are individuals or entities that move hazardous waste from the generator offsite to a facility that can recycle, treat, store, or dispose of the waste. TSDFs treat, store, or dispose of the waste.

Date of Government Version: 12/11/2017 Date Data Arrived at EDR: 12/26/2017 Date Made Active in Reports: 02/09/2018

Number of Days to Update: 45

Source: Environmental Protection Agency

Telephone: (415) 495-8895 Last EDR Contact: 03/28/2018

Next Scheduled EDR Contact: 07/09/2018 Data Release Frequency: Quarterly

Federal RCRA generators list

RCRA-LQG: RCRA - Large Quantity Generators

RCRAInfo is EPA's comprehensive information system, providing access to data supporting the Resource Conservation and Recovery Act (RCRA) of 1976 and the Hazardous and Solid Waste Amendments (HSWA) of 1984. The database includes selective information on sites which generate, transport, store, treat and/or dispose of hazardous waste as defined by the Resource Conservation and Recovery Act (RCRA). Large quantity generators (LQGs) generate over 1,000 kilograms (kg) of hazardous waste, or over 1 kg of acutely hazardous waste per month.

Date of Government Version: 12/11/2017 Date Data Arrived at EDR: 12/26/2017 Date Made Active in Reports: 02/09/2018

Number of Days to Update: 45

Source: Environmental Protection Agency

Telephone: (415) 495-8895 Last EDR Contact: 03/28/2018

Next Scheduled EDR Contact: 07/09/2018 Data Release Frequency: Quarterly

RCRA-SQG: RCRA - Small Quantity Generators

RCRAInfo is EPA's comprehensive information system, providing access to data supporting the Resource Conservation and Recovery Act (RCRA) of 1976 and the Hazardous and Solid Waste Amendments (HSWA) of 1984. The database includes selective information on sites which generate, transport, store, treat and/or dispose of hazardous waste as defined by the Resource Conservation and Recovery Act (RCRA). Small quantity generators (SQGs) generate between 100 kg and 1,000 kg of hazardous waste per month.

Date of Government Version: 12/11/2017 Date Data Arrived at EDR: 12/26/2017 Date Made Active in Reports: 02/09/2018

Number of Days to Update: 45

Source: Environmental Protection Agency

Telephone: (415) 495-8895 Last EDR Contact: 03/28/2018

Next Scheduled EDR Contact: 07/09/2018
Data Release Frequency: Quarterly

RCRA-CESQG: RCRA - Conditionally Exempt Small Quantity Generators

RCRAInfo is EPA's comprehensive information system, providing access to data supporting the Resource Conservation and Recovery Act (RCRA) of 1976 and the Hazardous and Solid Waste Amendments (HSWA) of 1984. The database includes selective information on sites which generate, transport, store, treat and/or dispose of hazardous waste as defined by the Resource Conservation and Recovery Act (RCRA). Conditionally exempt small quantity generators (CESQGs) generate less than 100 kg of hazardous waste, or less than 1 kg of acutely hazardous waste per month.

Date of Government Version: 12/11/2017 Date Data Arrived at EDR: 12/26/2017 Date Made Active in Reports: 02/09/2018

Number of Days to Update: 45

Source: Environmental Protection Agency

Telephone: (415) 495-8895 Last EDR Contact: 03/28/2018

Next Scheduled EDR Contact: 07/09/2018 Data Release Frequency: Quarterly

Federal institutional controls / engineering controls registries

LUCIS: Land Use Control Information System

LUCIS contains records of land use control information pertaining to the former Navy Base Realignment and Closure properties.

Date of Government Version: 05/22/2017 Date Data Arrived at EDR: 06/13/2017 Date Made Active in Reports: 09/15/2017

Number of Days to Update: 94

Source: Department of the Navy Telephone: 843-820-7326 Last EDR Contact: 02/09/2018

Next Scheduled EDR Contact: 05/28/2018 Data Release Frequency: Varies

US ENG CONTROLS: Engineering Controls Sites List

A listing of sites with engineering controls in place. Engineering controls include various forms of caps, building foundations, liners, and treatment methods to create pathway elimination for regulated substances to enter environmental media or effect human health.

Date of Government Version: 11/13/2017 Date Data Arrived at EDR: 11/27/2017 Date Made Active in Reports: 02/09/2018

Number of Days to Update: 74

Source: Environmental Protection Agency

Telephone: 703-603-0695 Last EDR Contact: 02/27/2018

Next Scheduled EDR Contact: 06/11/2018 Data Release Frequency: Varies

US INST CONTROL: Sites with Institutional Controls

A listing of sites with institutional controls in place. Institutional controls include administrative measures, such as groundwater use restrictions, construction restrictions, property use restrictions, and post remediation care requirements intended to prevent exposure to contaminants remaining on site. Deed restrictions are generally required as part of the institutional controls.

Date of Government Version: 11/13/2017 Date Data Arrived at EDR: 11/27/2017 Date Made Active in Reports: 02/09/2018

Number of Days to Update: 74

Source: Environmental Protection Agency

Telephone: 703-603-0695 Last EDR Contact: 02/27/2018

Next Scheduled EDR Contact: 06/11/2018

Data Release Frequency: Varies

Federal ERNS list

ERNS: Emergency Response Notification System

Emergency Response Notification System. ERNS records and stores information on reported releases of oil and hazardous substances.

Date of Government Version: 01/16/2018 Date Data Arrived at EDR: 01/19/2018 Date Made Active in Reports: 03/23/2018

Number of Days to Update: 63

Source: National Response Center, United States Coast Guard

Telephone: 202-267-2180 Last EDR Contact: 03/27/2018

Next Scheduled EDR Contact: 07/09/2018 Data Release Frequency: Quarterly

State- and tribal - equivalent NPL

RESPONSE: State Response Sites

Identifies confirmed release sites where DTSC is involved in remediation, either in a lead or oversight capacity.

These confirmed release sites are generally high-priority and high potential risk.

Date of Government Version: 01/30/2018 Date Data Arrived at EDR: 01/31/2018 Date Made Active in Reports: 03/19/2018

Number of Days to Update: 47

Source: Department of Toxic Substances Control

Telephone: 916-323-3400 Last EDR Contact: 01/31/2018

Next Scheduled EDR Contact: 05/14/2018 Data Release Frequency: Quarterly

State- and tribal - equivalent CERCLIS

ENVIROSTOR: EnviroStor Database

The Department of Toxic Substances Control's (DTSC's) Site Mitigation and Brownfields Reuse Program's (SMBRP's) EnviroStor database identifes sites that have known contamination or sites for which there may be reasons to investigate further. The database includes the following site types: Federal Superfund sites (National Priorities List (NPL)); State Response, including Military Facilities and State Superfund; Voluntary Cleanup; and School sites. EnviroStor provides similar information to the information that was available in CalSites, and provides additional site information, including, but not limited to, identification of formerly-contaminated properties that have been released for reuse, properties where environmental deed restrictions have been recorded to prevent inappropriate land uses, and risk characterization information that is used to assess potential impacts to public health and the environment at contaminated sites.

Date of Government Version: 01/30/2018 Date Data Arrived at EDR: 01/31/2018 Date Made Active in Reports: 03/19/2018

Number of Days to Update: 47

Source: Department of Toxic Substances Control

Telephone: 916-323-3400 Last EDR Contact: 01/31/2018

Next Scheduled EDR Contact: 05/14/2018 Data Release Frequency: Quarterly

State and tribal landfill and/or solid waste disposal site lists

SWF/LF (SWIS): Solid Waste Information System

Active, Closed and Inactive Landfills. SWF/LF records typically contain an inventory of solid waste disposal facilities or landfills. These may be active or inactive facilities or open dumps that failed to meet RCRA Section 4004 criteria for solid waste landfills or disposal sites.

Date of Government Version: 02/12/2018 Date Data Arrived at EDR: 02/14/2018 Date Made Active in Reports: 04/03/2018

Number of Days to Update: 48

Source: Department of Resources Recycling and Recovery

Telephone: 916-341-6320 Last EDR Contact: 02/14/2018

Next Scheduled EDR Contact: 05/28/2018 Data Release Frequency: Quarterly

State and tribal leaking storage tank lists

LUST REG 6V: Leaking Underground Storage Tank Case Listing

Leaking Underground Storage Tank locations. Inyo, Kern, Los Angeles, Mono, San Bernardino counties.

Date of Government Version: 06/07/2005 Date Data Arrived at EDR: 06/07/2005 Date Made Active in Reports: 06/29/2005

Number of Days to Update: 22

Source: California Regional Water Quality Control Board Victorville Branch Office (6)

Telephone: 760-241-7365 Last EDR Contact: 09/12/2011

Next Scheduled EDR Contact: 12/26/2011 Data Release Frequency: No Update Planned

LUST REG 9: Leaking Underground Storage Tank Report

Orange, Riverside, San Diego counties. For more current information, please refer to the State Water Resources

Control Board's LUST database.

Date of Government Version: 03/01/2001 Date Data Arrived at EDR: 04/23/2001 Date Made Active in Reports: 05/21/2001

Number of Days to Update: 28

Source: California Regional Water Quality Control Board San Diego Region (9)

Telephone: 858-637-5595 Last EDR Contact: 09/26/2011

Next Scheduled EDR Contact: 01/09/2012
Data Release Frequency: No Update Planned

LUST: Leaking Underground Fuel Tank Report (GEOTRACKER)

Leaking Underground Storage Tank (LUST) Sites included in GeoTracker. GeoTracker is the Water Boards data management system for sites that impact, or have the potential to impact, water quality in California, with emphasis on groundwater.

Date of Government Version: 03/12/2018 Date Data Arrived at EDR: 03/14/2018 Date Made Active in Reports: 03/21/2018

Number of Days to Update: 7

Source: State Water Resources Control Board

Telephone: see region list Last EDR Contact: 03/14/2018

Next Scheduled EDR Contact: 06/25/2018 Data Release Frequency: Quarterly

LUST REG 7: Leaking Underground Storage Tank Case Listing

Leaking Underground Storage Tank locations. Imperial, Riverside, San Diego, Santa Barbara counties.

Date of Government Version: 02/26/2004 Date Data Arrived at EDR: 02/26/2004 Date Made Active in Reports: 03/24/2004

Number of Days to Update: 27

Source: California Regional Water Quality Control Board Colorado River Basin Region (7)

Telephone: 760-776-8943 Last EDR Contact: 08/01/2011

Next Scheduled EDR Contact: 11/14/2011 Data Release Frequency: No Update Planned

LUST REG 8: Leaking Underground Storage Tanks

California Regional Water Quality Control Board Santa Ana Region (8). For more current information, please refer to the State Water Resources Control Board's LUST database.

Date of Government Version: 02/14/2005 Date Data Arrived at EDR: 02/15/2005 Date Made Active in Reports: 03/28/2005

Number of Days to Update: 41

Source: California Regional Water Quality Control Board Santa Ana Region (8)

Telephone: 909-782-4496 Last EDR Contact: 08/15/2011

Next Scheduled EDR Contact: 11/28/2011 Data Release Frequency: Varies

LUST REG 6L: Leaking Underground Storage Tank Case Listing

For more current information, please refer to the State Water Resources Control Board's LUST database.

Date of Government Version: 09/09/2003 Date Data Arrived at EDR: 09/10/2003 Date Made Active in Reports: 10/07/2003

Number of Days to Update: 27

Source: California Regional Water Quality Control Board Lahontan Region (6)

Telephone: 530-542-5572 Last EDR Contact: 09/12/2011

Next Scheduled EDR Contact: 12/26/2011 Data Release Frequency: No Update Planned

LUST REG 5: Leaking Underground Storage Tank Database

Leaking Underground Storage Tank locations. Alameda, Alpine, Amador, Butte, Colusa, Contra Costa, Calveras, El Dorado, Fresno, Glenn, Kern, Kings, Lake, Lassen, Madera, Mariposa, Merced, Modoc, Napa, Nevada, Placer, Plumas, Sacramento, San Joaquin, Shasta, Solano, Stanislaus, Sutter, Tehama, Tulare, Tuolumne, Yolo, Yuba counties.

Date of Government Version: 07/01/2008 Date Data Arrived at EDR: 07/22/2008 Date Made Active in Reports: 07/31/2008

Number of Days to Update: 9

Source: California Regional Water Quality Control Board Central Valley Region (5)

Telephone: 916-464-4834 Last EDR Contact: 07/01/2011

Next Scheduled EDR Contact: 10/17/2011 Data Release Frequency: No Update Planned

LUST REG 4: Underground Storage Tank Leak List

Los Angeles, Ventura counties. For more current information, please refer to the State Water Resources Control

Board's LUST database.

Date of Government Version: 09/07/2004 Date Data Arrived at EDR: 09/07/2004 Date Made Active in Reports: 10/12/2004

Number of Days to Update: 35

Source: California Regional Water Quality Control Board Los Angeles Region (4)

Source: California Regional Water Quality Control Board Central Coast Region (3)

Telephone: 213-576-6710 Last EDR Contact: 09/06/2011

Next Scheduled EDR Contact: 12/19/2011
Data Release Frequency: No Update Planned

LUST REG 3: Leaking Underground Storage Tank Database

Leaking Underground Storage Tank locations. Monterey, San Benito, San Luis Obispo, Santa Barbara, Santa Cruz counties.

Date of Government Version: 05/19/2003 Date Data Arrived at EDR: 05/19/2003 Date Made Active in Reports: 06/02/2003

Number of Days to Update: 14

Telephone: 805-542-4786 Last EDR Contact: 07/18/2011

Next Scheduled EDR Contact: 10/31/2011 Data Release Frequency: No Update Planned

LUST REG 2: Fuel Leak List

Leaking Underground Storage Tank locations. Alameda, Contra Costa, Marin, Napa, San Francisco, San Mateo, Santa

Clara, Solano, Sonoma counties.

Date of Government Version: 09/30/2004 Date Data Arrived at EDR: 10/20/2004 Date Made Active in Reports: 11/19/2004

Number of Days to Update: 30

Source: California Regional Water Quality Control Board San Francisco Bay Region (2)

Telephone: 510-622-2433 Last EDR Contact: 09/19/2011

Next Scheduled EDR Contact: 01/02/2012 Data Release Frequency: Quarterly

LUST REG 1: Active Toxic Site Investigation

Del Norte, Humboldt, Lake, Mendocino, Modoc, Siskiyou, Sonoma, Trinity counties. For more current information,

please refer to the State Water Resources Control Board's LUST database.

Date of Government Version: 02/01/2001 Date Data Arrived at EDR: 02/28/2001 Date Made Active in Reports: 03/29/2001

Number of Days to Update: 29

Source: California Regional Water Quality Control Board North Coast (1)

Telephone: 707-570-3769 Last EDR Contact: 08/01/2011

Next Scheduled EDR Contact: 11/14/2011
Data Release Frequency: No Update Planned

INDIAN LUST R8: Leaking Underground Storage Tanks on Indian Land

LUSTs on Indian land in Colorado, Montana, North Dakota, South Dakota, Utah and Wyoming.

Date of Government Version: 10/12/2017 Date Data Arrived at EDR: 01/23/2018 Date Made Active in Reports: 04/13/2018

Number of Days to Update: 80

Source: EPA Region 8 Telephone: 303-312-6271 Last EDR Contact: 01/23/2018

Next Scheduled EDR Contact: 05/07/2018 Data Release Frequency: Varies

INDIAN LUST R7: Leaking Underground Storage Tanks on Indian Land

LUSTs on Indian land in Iowa, Kansas, and Nebraska

Date of Government Version: 10/12/2017 Date Data Arrived at EDR: 01/23/2018 Date Made Active in Reports: 04/13/2018

Number of Days to Update: 80

Source: EPA Region 7 Telephone: 913-551-7003 Last EDR Contact: 01/23/2018

Next Scheduled EDR Contact: 05/07/2018 Data Release Frequency: Varies

INDIAN LUST R4: Leaking Underground Storage Tanks on Indian Land LUSTs on Indian land in Florida, Mississippi and North Carolina.

Date of Government Version: 10/14/2017 Date Data Arrived at EDR: 01/23/2018 Date Made Active in Reports: 04/13/2018

Number of Days to Update: 80

Source: EPA Region 4 Telephone: 404-562-8677 Last EDR Contact: 01/19/2018

Next Scheduled EDR Contact: 05/07/2018 Data Release Frequency: Varies

INDIAN LUST R5: Leaking Underground Storage Tanks on Indian Land

Leaking underground storage tanks located on Indian Land in Michigan, Minnesota and Wisconsin.

Date of Government Version: 10/16/2017 Date Data Arrived at EDR: 01/23/2018 Date Made Active in Reports: 04/13/2018

Number of Days to Update: 80

Source: EPA, Region 5 Telephone: 312-886-7439 Last EDR Contact: 01/23/2018

Next Scheduled EDR Contact: 05/07/2018

Data Release Frequency: Varies

INDIAN LUST R1: Leaking Underground Storage Tanks on Indian Land A listing of leaking underground storage tank locations on Indian Land.

Date of Government Version: 10/14/2017 Date Data Arrived at EDR: 01/23/2018 Date Made Active in Reports: 04/13/2018

Number of Days to Update: 80

Source: EPA Region 1 Telephone: 617-918-1313 Last EDR Contact: 01/23/2018

Next Scheduled EDR Contact: 05/07/2018 Data Release Frequency: Varies

INDIAN LUST R9: Leaking Underground Storage Tanks on Indian Land LUSTs on Indian land in Arizona, California, New Mexico and Nevada

Date of Government Version: 09/30/2017 Date Data Arrived at EDR: 01/23/2018 Date Made Active in Reports: 04/13/2018

Number of Days to Update: 80

Source: Environmental Protection Agency

Telephone: 415-972-3372 Last EDR Contact: 01/23/2018

Next Scheduled EDR Contact: 05/07/2018 Data Release Frequency: Varies

INDIAN LUST R10: Leaking Underground Storage Tanks on Indian Land LUSTs on Indian land in Alaska, Idaho, Oregon and Washington.

Date of Government Version: 10/24/2017 Date Data Arrived at EDR: 01/23/2018 Date Made Active in Reports: 04/13/2018

Number of Days to Update: 80

Source: EPA Region 10 Telephone: 206-553-2857 Last EDR Contact: 01/23/2018

Next Scheduled EDR Contact: 05/07/2018 Data Release Frequency: Varies

INDIAN LUST R6: Leaking Underground Storage Tanks on Indian Land LUSTs on Indian land in New Mexico and Oklahoma.

Date of Government Version: 01/06/2018 Date Data Arrived at EDR: 01/23/2018 Date Made Active in Reports: 04/13/2018

Number of Days to Update: 80

Source: EPA Region 6 Telephone: 214-665-6597 Last EDR Contact: 01/23/2018

Next Scheduled EDR Contact: 05/07/2018 Data Release Frequency: Varies

SLIC: Statewide SLIC Cases (GEOTRACKER)

Cleanup Program Sites (CPS; also known as Site Cleanups [SC] and formerly known as Spills, Leaks, Investigations, and Cleanups [SLIC] sites) included in GeoTracker. GeoTracker is the Water Boards data management system for sites that impact, or have the potential to impact, water quality in California, with emphasis on groundwater.

Date of Government Version: 03/12/2018 Date Data Arrived at EDR: 03/14/2018 Date Made Active in Reports: 03/21/2018

Number of Days to Update: 7

Source: State Water Resources Control Board Telephone: 866-480-1028

Last EDR Contact: 12/12/2018

Next Scheduled EDR Contact: 06/25/2018

Data Release Frequency: Varies

SLIC REG 1: Active Toxic Site Investigations

The SLIC (Spills, Leaks, Investigations and Cleanup) program is designed to protect and restore water quality

from spills, leaks, and similar discharges.

Date of Government Version: 04/03/2003 Date Data Arrived at EDR: 04/07/2003 Date Made Active in Reports: 04/25/2003

Number of Days to Update: 18

Source: California Regional Water Quality Control Board, North Coast Region (1)

Telephone: 707-576-2220 Last EDR Contact: 08/01/2011

Next Scheduled EDR Contact: 11/14/2011 Data Release Frequency: No Update Planned

SLIC REG 2: Spills, Leaks, Investigation & Cleanup Cost Recovery Listing

The SLIC (Spills, Leaks, Investigations and Cleanup) program is designed to protect and restore water quality

from spills, leaks, and similar discharges.

Date of Government Version: 09/30/2004 Date Data Arrived at EDR: 10/20/2004 Date Made Active in Reports: 11/19/2004

Number of Days to Update: 30

Source: Regional Water Quality Control Board San Francisco Bay Region (2)

Telephone: 510-286-0457 Last EDR Contact: 09/19/2011

Next Scheduled EDR Contact: 01/02/2012 Data Release Frequency: Quarterly

SLIC REG 3: Spills, Leaks, Investigation & Cleanup Cost Recovery Listing

The SLIC (Spills, Leaks, Investigations and Cleanup) program is designed to protect and restore water quality

from spills, leaks, and similar discharges.

Date of Government Version: 05/18/2006 Date Data Arrived at EDR: 05/18/2006 Date Made Active in Reports: 06/15/2006

Number of Days to Update: 28

Source: California Regional Water Quality Control Board Central Coast Region (3)

Telephone: 805-549-3147 Last EDR Contact: 07/18/2011

Next Scheduled EDR Contact: 10/31/2011 Data Release Frequency: Semi-Annually

SLIC REG 4: Spills, Leaks, Investigation & Cleanup Cost Recovery Listing

The SLIC (Spills, Leaks, Investigations and Cleanup) program is designed to protect and restore water quality

from spills, leaks, and similar discharges.

Date of Government Version: 11/17/2004 Date Data Arrived at EDR: 11/18/2004 Date Made Active in Reports: 01/04/2005

Number of Days to Update: 47

Source: Region Water Quality Control Board Los Angeles Region (4)

Telephone: 213-576-6600 Last EDR Contact: 07/01/2011

Next Scheduled EDR Contact: 10/17/2011

Data Release Frequency: Varies

SLIC REG 5: Spills, Leaks, Investigation & Cleanup Cost Recovery Listing

The SLIC (Spills, Leaks, Investigations and Cleanup) program is designed to protect and restore water quality

from spills, leaks, and similar discharges.

Date of Government Version: 04/01/2005 Date Data Arrived at EDR: 04/05/2005 Date Made Active in Reports: 04/21/2005

Number of Days to Update: 16

Source: Regional Water Quality Control Board Central Valley Region (5)

Telephone: 916-464-3291 Last EDR Contact: 09/12/2011

Next Scheduled EDR Contact: 12/26/2011 Data Release Frequency: Semi-Annually

SLIC REG 6V: Spills, Leaks, Investigation & Cleanup Cost Recovery Listing

The SLIC (Spills, Leaks, Investigations and Cleanup) program is designed to protect and restore water quality

from spills, leaks, and similar discharges.

Date of Government Version: 05/24/2005 Date Data Arrived at EDR: 05/25/2005 Date Made Active in Reports: 06/16/2005

Number of Days to Update: 22

Source: Regional Water Quality Control Board, Victorville Branch

Telephone: 619-241-6583 Last EDR Contact: 08/15/2011

Next Scheduled EDR Contact: 11/28/2011 Data Release Frequency: Semi-Annually

SLIC REG 6L: SLIC Sites

The SLIC (Spills, Leaks, Investigations and Cleanup) program is designed to protect and restore water quality

from spills, leaks, and similar discharges.

Date of Government Version: 09/07/2004 Date Data Arrived at EDR: 09/07/2004 Date Made Active in Reports: 10/12/2004

Number of Days to Update: 35

Source: California Regional Water Quality Control Board, Lahontan Region

Telephone: 530-542-5574 Last EDR Contact: 08/15/2011

Next Scheduled EDR Contact: 11/28/2011 Data Release Frequency: No Update Planned

SLIC REG 7: SLIC List

The SLIC (Spills, Leaks, Investigations and Cleanup) program is designed to protect and restore water quality

from spills, leaks, and similar discharges.

Date of Government Version: 11/24/2004 Date Data Arrived at EDR: 11/29/2004 Date Made Active in Reports: 01/04/2005

Number of Days to Update: 36

Source: California Regional Quality Control Board, Colorado River Basin Region

Telephone: 760-346-7491 Last EDR Contact: 08/01/2011

Next Scheduled EDR Contact: 11/14/2011
Data Release Frequency: No Update Planned

SLIC REG 8: Spills, Leaks, Investigation & Cleanup Cost Recovery Listing

The SLIC (Spills, Leaks, Investigations and Cleanup) program is designed to protect and restore water quality

from spills, leaks, and similar discharges.

Date of Government Version: 04/03/2008 Date Data Arrived at EDR: 04/03/2008 Date Made Active in Reports: 04/14/2008

Number of Days to Update: 11

Source: California Region Water Quality Control Board Santa Ana Region (8)

Telephone: 951-782-3298 Last EDR Contact: 09/12/2011

Next Scheduled EDR Contact: 12/26/2011 Data Release Frequency: Semi-Annually

SLIC REG 9: Spills, Leaks, Investigation & Cleanup Cost Recovery Listing

The SLIC (Spills, Leaks, Investigations and Cleanup) program is designed to protect and restore water quality

from spills, leaks, and similar discharges.

Date of Government Version: 09/10/2007 Date Data Arrived at EDR: 09/11/2007 Date Made Active in Reports: 09/28/2007

Number of Days to Update: 17

Source: California Regional Water Quality Control Board San Diego Region (9)

Telephone: 858-467-2980 Last EDR Contact: 08/08/2011

Next Scheduled EDR Contact: 11/21/2011 Data Release Frequency: Annually

State and tribal registered storage tank lists

FEMA UST: Underground Storage Tank Listing

A listing of all FEMA owned underground storage tanks.

Date of Government Version: 05/15/2017 Date Data Arrived at EDR: 05/30/2017 Date Made Active in Reports: 10/13/2017

Number of Days to Update: 136

Source: FEMA

Telephone: 202-646-5797 Last EDR Contact: 04/13/2018

Next Scheduled EDR Contact: 07/23/2018 Data Release Frequency: Varies

UST: Active UST Facilities

Active UST facilities gathered from the local regulatory agencies

Date of Government Version: 03/12/2018 Date Data Arrived at EDR: 03/14/2018 Date Made Active in Reports: 03/29/2018

Number of Days to Update: 15

Source: SWRCB Telephone: 916-341-5851 Last EDR Contact: 03/14/2018

Next Scheduled EDR Contact: 06/25/2018 Data Release Frequency: Semi-Annually

AST: Aboveground Petroleum Storage Tank Facilities

A listing of aboveground storage tank petroleum storage tank locations.

Date of Government Version: 07/06/2016 Date Data Arrived at EDR: 07/12/2016 Date Made Active in Reports: 09/19/2016

Number of Days to Update: 69

Source: California Environmental Protection Agency

Telephone: 916-327-5092 Last EDR Contact: 03/21/2018

Next Scheduled EDR Contact: 07/09/2018 Data Release Frequency: Quarterly

INDIAN UST R4: Underground Storage Tanks on Indian Land

The Indian Underground Storage Tank (UST) database provides information about underground storage tanks on Indian land in EPA Region 4 (Alabama, Florida, Georgia, Kentucky, Mississippi, North Carolina, South Carolina, Tennessee and Tribal Nations)

Date of Government Version: 10/14/2017 Date Data Arrived at EDR: 01/23/2018 Date Made Active in Reports: 04/13/2018

Number of Days to Update: 80

Source: EPA Region 4 Telephone: 404-562-9424 Last EDR Contact: 01/19/2018

Next Scheduled EDR Contact: 05/07/2018 Data Release Frequency: Varies

INDIAN UST R6: Underground Storage Tanks on Indian Land

The Indian Underground Storage Tank (UST) database provides information about underground storage tanks on Indian land in EPA Region 6 (Louisiana, Arkansas, Oklahoma, New Mexico, Texas and 65 Tr bes).

Date of Government Version: 04/24/2017 Date Data Arrived at EDR: 07/27/2017 Date Made Active in Reports: 12/08/2017

Number of Days to Update: 134

Source: EPA Region 6 Telephone: 214-665-7591 Last EDR Contact: 01/23/2018

Next Scheduled EDR Contact: 05/07/2018 Data Release Frequency: Varies

INDIAN UST R8: Underground Storage Tanks on Indian Land

The Indian Underground Storage Tank (UST) database provides information about underground storage tanks on Indian land in EPA Region 8 (Colorado, Montana, North Dakota, South Dakota, Utah, Wyoming and 27 Tribal Nations).

Date of Government Version: 10/12/2017 Date Data Arrived at EDR: 01/23/2018 Date Made Active in Reports: 04/13/2018

Number of Days to Update: 80

Source: EPA Region 8 Telephone: 303-312-6137 Last EDR Contact: 01/23/2018

Next Scheduled EDR Contact: 05/07/2018 Data Release Frequency: Varies

INDIAN UST R10: Underground Storage Tanks on Indian Land

The Indian Underground Storage Tank (UST) database provides information about underground storage tanks on Indian land in EPA Region 10 (Alaska, Idaho, Oregon, Washington, and Tribal Nations).

Date of Government Version: 10/24/2017 Date Data Arrived at EDR: 01/23/2018 Date Made Active in Reports: 04/13/2018

Number of Days to Update: 80

Source: EPA Region 10 Telephone: 206-553-2857 Last EDR Contact: 01/23/2018

Next Scheduled EDR Contact: 05/07/2018 Data Release Frequency: Varies

INDIAN UST R1: Underground Storage Tanks on Indian Land

The Indian Underground Storage Tank (UST) database provides information about underground storage tanks on Indian land in EPA Region 1 (Connecticut, Maine, Massachusetts, New Hampshire, Rhode Island, Vermont and ten Tribal Nations).

Date of Government Version: 10/14/2017 Date Data Arrived at EDR: 01/23/2018 Date Made Active in Reports: 04/13/2018

Number of Days to Update: 80

Source: EPA, Region 1 Telephone: 617-918-1313 Last EDR Contact: 01/23/2018

Next Scheduled EDR Contact: 05/07/2018 Data Release Frequency: Varies

INDIAN UST R5: Underground Storage Tanks on Indian Land

The Indian Underground Storage Tank (UST) database provides information about underground storage tanks on Indian land in EPA Region 5 (Michigan, Minnesota and Wisconsin and Tribal Nations).

Date of Government Version: 10/16/2017 Date Data Arrived at EDR: 01/23/2018 Date Made Active in Reports: 04/13/2018

Number of Days to Update: 80

Source: EPA Region 5 Telephone: 312-886-6136 Last EDR Contact: 01/23/2018

Next Scheduled EDR Contact: 05/07/2018 Data Release Frequency: Varies

INDIAN UST R7: Underground Storage Tanks on Indian Land

The Indian Underground Storage Tank (UST) database provides information about underground storage tanks on Indian land in EPA Region 7 (Iowa, Kansas, Missouri, Nebraska, and 9 Tribal Nations).

Date of Government Version: 01/13/2018 Date Data Arrived at EDR: 01/23/2018 Date Made Active in Reports: 04/13/2018

Number of Days to Update: 80

Source: EPA Region 7 Telephone: 913-551-7003 Last EDR Contact: 01/23/2018

Next Scheduled EDR Contact: 05/07/2018 Data Release Frequency: Varies

INDIAN UST R9: Underground Storage Tanks on Indian Land

The Indian Underground Storage Tank (UST) database provides information about underground storage tanks on Indian land in EPA Region 9 (Arizona, California, Hawaii, Nevada, the Pacific Islands, and Tribal Nations).

Date of Government Version: 09/30/2017 Date Data Arrived at EDR: 01/23/2018 Date Made Active in Reports: 04/13/2018

Number of Days to Update: 80

Source: EPA Region 9 Telephone: 415-972-3368 Last EDR Contact: 01/23/2018

Next Scheduled EDR Contact: 05/07/2018 Data Release Frequency: Varies

State and tribal voluntary cleanup sites

VCP: Voluntary Cleanup Program Properties

Contains low threat level properties with either confirmed or unconfirmed releases and the project proponents have request that DTSC oversee investigation and/or cleanup activities and have agreed to provide coverage for DTSC's costs.

Date of Government Version: 01/30/2018 Date Data Arrived at EDR: 01/31/2018 Date Made Active in Reports: 03/19/2018

Number of Days to Update: 47

Source: Department of Toxic Substances Control

Telephone: 916-323-3400 Last EDR Contact: 01/31/2018

Next Scheduled EDR Contact: 05/14/2018 Data Release Frequency: Quarterly

INDIAN VCP R1: Voluntary Cleanup Priority Listing

A listing of voluntary cleanup priority sites located on Indian Land located in Region 1.

Date of Government Version: 07/27/2015 Date Data Arrived at EDR: 09/29/2015 Date Made Active in Reports: 02/18/2016

Number of Days to Update: 142

Source: EPA, Region 1 Telephone: 617-918-1102 Last EDR Contact: 03/21/2018

Next Scheduled EDR Contact: 07/09/2018 Data Release Frequency: Varies

INDIAN VCP R7: Voluntary Cleanup Priority Lisitng

A listing of voluntary cleanup priority sites located on Indian Land located in Region 7.

Date of Government Version: 03/20/2008 Date Data Arrived at EDR: 04/22/2008 Date Made Active in Reports: 05/19/2008

Number of Days to Update: 27

Source: EPA, Region 7 Telephone: 913-551-7365 Last EDR Contact: 04/20/2009

Next Scheduled EDR Contact: 07/20/2009 Data Release Frequency: Varies

State and tribal Brownfields sites

BROWNFIELDS: Considered Brownfieds Sites Listing

A listing of sites the SWRCB considers to be Brownfields since these are sites have come to them through the MOA

Date of Government Version: 12/22/2017 Date Data Arrived at EDR: 12/26/2017 Date Made Active in Reports: 01/31/2018

Number of Days to Update: 36

Source: State Water Resources Control Board

Telephone: 916-323-7905 Last EDR Contact: 03/27/2018

Next Scheduled EDR Contact: 07/09/2018 Data Release Frequency: Quarterly

ADDITIONAL ENVIRONMENTAL RECORDS

Local Brownfield lists

US BROWNFIELDS: A Listing of Brownfields Sites

Brownfields are real property, the expansion, redevelopment, or reuse of which may be complicated by the presence or potential presence of a hazardous substance, pollutant, or contaminant. Cleaning up and reinvesting in these properties takes development pressures off of undeveloped, open land, and both improves and protects the environment. Assessment, Cleanup and Redevelopment Exchange System (ACRES) stores information reported by EPA Brownfields grant recipients on brownfields properties assessed or cleaned up with grant funding as well as information on Targeted Brownfields Assessments performed by EPA Regions. A listing of ACRES Brownfield sites is obtained from Cleanups in My Community. Cleanups in My Community provides information on Brownfields properties for which information is reported back to EPA, as well as areas served by Brownfields grant programs.

Date of Government Version: 01/19/2018 Date Data Arrived at EDR: 01/19/2018 Date Made Active in Reports: 02/09/2018

Number of Days to Update: 21

Source: Environmental Protection Agency Telephone: 202-566-2777

Last EDR Contact: 03/21/2018

Next Scheduled EDR Contact: 07/02/2018 Data Release Frequency: Semi-Annually

Local Lists of Landfill / Solid Waste Disposal Sites

WMUDS/SWAT: Waste Management Unit Database

Waste Management Unit Database System. WMUDS is used by the State Water Resources Control Board staff and the Regional Water Quality Control Boards for program tracking and inventory of waste management units. WMUDS is composed of the following databases: Facility Information, Scheduled Inspections Information, Waste Management Unit Information, SWAT Program Information, SWAT Report Summary Information, SWAT Report Summary Data, Chapter 15 (formerly Subchapter 15) Information, Chapter 15 Monitoring Parameters, TPCA Program Information, RCRA Program Information, Closure Information, and Interested Parties Information.

Date of Government Version: 04/01/2000 Date Data Arrived at EDR: 04/10/2000 Date Made Active in Reports: 05/10/2000

Number of Days to Update: 30

Source: State Water Resources Control Board

Telephone: 916-227-4448 Last EDR Contact: 01/31/2018

Next Scheduled EDR Contact: 05/21/2018 Data Release Frequency: No Update Planned

SWRCY: Recycler Database

A listing of recycling facilities in California.

Date of Government Version: 12/11/2017 Date Data Arrived at EDR: 12/12/2017 Date Made Active in Reports: 01/17/2018

Number of Days to Update: 36

Source: Department of Conservation Telephone: 916-323-3836 Last EDR Contact: 03/14/2018

Next Scheduled EDR Contact: 06/25/2018 Data Release Frequency: Quarterly

HAULERS: Registered Waste Tire Haulers Listing A listing of registered waste tire haulers.

Date of Government Version: 02/08/2018 Date Data Arrived at EDR: 02/09/2018 Date Made Active in Reports: 03/20/2018

Number of Days to Update: 39

Source: Integrated Waste Management Board

Telephone: 916-341-6422 Last EDR Contact: 02/09/2018

Next Scheduled EDR Contact: 02/26/2018 Data Release Frequency: Varies

INDIAN ODI: Report on the Status of Open Dumps on Indian Lands

Location of open dumps on Indian land.

Date of Government Version: 12/31/1998 Date Data Arrived at EDR: 12/03/2007 Date Made Active in Reports: 01/24/2008

Number of Days to Update: 52

Source: Environmental Protection Agency

Telephone: 703-308-8245 Last EDR Contact: 01/30/2018

Next Scheduled EDR Contact: 05/14/2018 Data Release Frequency: Varies

DEBRIS REGION 9: Torres Martinez Reservation Illegal Dump Site Locations

A listing of illegal dump sites location on the Torres Martinez Indian Reservation located in eastern Riverside County and northern Imperial County, California.

Date of Government Version: 01/12/2009 Date Data Arrived at EDR: 05/07/2009 Date Made Active in Reports: 09/21/2009

Number of Days to Update: 137

Source: EPA, Region 9 Telephone: 415-947-4219 Last EDR Contact: 04/18/2018

Next Scheduled EDR Contact: 08/06/2018

Data Release Frequency: No Update Planned

ODI: Open Dump Inventory

An open dump is defined as a disposal facility that does not comply with one or more of the Part 257 or Part 258 Subtitle D Criteria.

Date of Government Version: 06/30/1985 Date Data Arrived at EDR: 08/09/2004 Date Made Active in Reports: 09/17/2004

Number of Days to Update: 39

Source: Environmental Protection Agency

Telephone: 800-424-9346 Last EDR Contact: 06/09/2004 Next Scheduled EDR Contact: N/A

Data Release Frequency: No Update Planned

IHS OPEN DUMPS: Open Dumps on Indian Land

A listing of all open dumps located on Indian Land in the United States.

Date of Government Version: 04/01/2014 Date Data Arrived at EDR: 08/06/2014 Date Made Active in Reports: 01/29/2015

Number of Days to Update: 176

Source: Department of Health & Human Serivces, Indian Health Service

Telephone: 301-443-1452 Last EDR Contact: 02/02/2018

Next Scheduled EDR Contact: 05/14/2018 Data Release Frequency: Varies

Local Lists of Hazardous waste / Contaminated Sites

US HIST CDL: National Clandestine Laboratory Register

A listing of clandestine drug lab locations that have been removed from the DEAs National Clandestine Laboratory Register.

Date of Government Version: 01/19/2018 Date Data Arrived at EDR: 01/24/2018 Date Made Active in Reports: 02/09/2018

Number of Days to Update: 16

Source: Drug Enforcement Administration

Telephone: 202-307-1000 Last EDR Contact: 02/27/2018

Next Scheduled EDR Contact: 06/11/2018
Data Release Frequency: No Update Planned

HIST CAL-SITES: Calsites Database

The Calsites database contains potential or confirmed hazardous substance release properties. In 1996, California EPA reevaluated and significantly reduced the number of sites in the Calsites database. No longer updated by the state agency. It has been replaced by ENVIROSTOR.

Date of Government Version: 08/08/2005 Date Data Arrived at EDR: 08/03/2006 Date Made Active in Reports: 08/24/2006

Number of Days to Update: 21

Source: Department of Toxic Substance Control

Telephone: 916-323-3400 Last EDR Contact: 02/23/2009

Next Scheduled EDR Contact: 05/25/2009 Data Release Frequency: No Update Planned

SCH: School Property Evaluation Program

This category contains proposed and existing school sites that are being evaluated by DTSC for possible hazardous materials contamination. In some cases, these properties may be listed in the CalSites category depending on the level of threat to public health and safety or the environment they pose.

Date of Government Version: 01/30/2018 Date Data Arrived at EDR: 01/31/2018 Date Made Active in Reports: 03/19/2018

Number of Days to Update: 47

Source: Department of Toxic Substances Control

Telephone: 916-323-3400 Last EDR Contact: 01/31/2018

Next Scheduled EDR Contact: 05/14/2018
Data Release Frequency: Quarterly

CDL: Clandestine Drug Labs

A listing of drug lab locations. Listing of a location in this database does not indicate that any illegal drug lab materials were or were not present there, and does not constitute a determination that the location either requires or does not require additional cleanup work.

Date of Government Version: 06/30/2017 Date Data Arrived at EDR: 08/18/2017 Date Made Active in Reports: 09/21/2017

Number of Days to Update: 34

Source: Department of Toxic Substances Control

Telephone: 916-255-6504 Last EDR Contact: 04/18/2018

Next Scheduled EDR Contact: 07/23/2018 Data Release Frequency: Varies

TOXIC PITS: Toxic Pits Cleanup Act Sites

Toxic PITS Cleanup Act Sites. TOXIC PITS identifies sites suspected of containing hazardous substances where cleanup has not yet been completed.

Date of Government Version: 07/01/1995 Date Data Arrived at EDR: 08/30/1995 Date Made Active in Reports: 09/26/1995

Number of Days to Update: 27

Source: State Water Resources Control Board

Telephone: 916-227-4364 Last EDR Contact: 01/26/2009

Next Scheduled EDR Contact: 04/27/2009 Data Release Frequency: No Update Planned

US CDL: Clandestine Drug Labs

A listing of clandestine drug lab locations. The U.S. Department of Justice ("the Department") provides this web site as a public service. It contains addresses of some locations where law enforcement agencies reported they found chemicals or other items that indicated the presence of either clandestine drug laboratories or dumpsites. In most cases, the source of the entries is not the Department, and the Department has not verified the entry and does not guarantee its accuracy. Members of the public must verify the accuracy of all entries by, for example, contacting local law enforcement and local health departments.

Date of Government Version: 01/09/2018 Date Data Arrived at EDR: 01/24/2018 Date Made Active in Reports: 02/09/2018

Number of Days to Update: 16

Source: Drug Enforcement Administration

Telephone: 202-307-1000 Last EDR Contact: 02/27/2018

Next Scheduled EDR Contact: 06/11/2018
Data Release Frequency: Quarterly

Local Lists of Registered Storage Tanks

SWEEPS UST: SWEEPS UST Listing

Statewide Environmental Evaluation and Planning System. This underground storage tank listing was updated and maintained by a company contacted by the SWRCB in the early 1990's. The listing is no longer updated or maintained. The local agency is the contact for more information on a site on the SWEEPS list.

Date of Government Version: 06/01/1994 Date Data Arrived at EDR: 07/07/2005 Date Made Active in Reports: 08/11/2005

Number of Days to Update: 35

Source: State Water Resources Control Board

Telephone: N/A

Last EDR Contact: 06/03/2005 Next Scheduled EDR Contact: N/A

Data Release Frequency: No Update Planned

UST MENDOCINO: Mendocino County UST Database

A listing of underground storage tank locations in Mendocino County.

Date of Government Version: 02/28/2018 Date Data Arrived at EDR: 03/01/2018 Date Made Active in Reports: 03/28/2018

Number of Days to Update: 27

Source: Department of Public Health

Telephone: 707-463-4466 Last EDR Contact: 02/22/2018

Next Scheduled EDR Contact: 06/11/2018 Data Release Frequency: Annually

HIST UST: Hazardous Substance Storage Container Database

The Hazardous Substance Storage Container Database is a historical listing of UST sites. Refer to local/county source for current data.

Date of Government Version: 10/15/1990 Date Data Arrived at EDR: 01/25/1991

Number of Days to Update: 18

Date Made Active in Reports: 02/12/1991

Source: State Water Resources Control Board

Telephone: 916-341-5851 Last EDR Contact: 07/26/2001 Next Scheduled EDR Contact: N/A

Data Release Frequency: No Update Planned

CA FID UST: Facility Inventory Database

The Facility Inventory Database (FID) contains a historical listing of active and inactive underground storage tank locations from the State Water Resource Control Board. Refer to local/county source for current data.

Date of Government Version: 10/31/1994 Date Data Arrived at EDR: 09/05/1995 Date Made Active in Reports: 09/29/1995

Number of Days to Update: 24

Source: California Environmental Protection Agency

Telephone: 916-341-5851 Last EDR Contact: 12/28/1998 Next Scheduled EDR Contact: N/A

Data Release Frequency: No Update Planned

Local Land Records

LIENS: Environmental Liens Listing

A listing of property locations with environmental liens for California where DTSC is a lien holder.

Date of Government Version: 01/28/2018 Date Data Arrived at EDR: 03/01/2018 Date Made Active in Reports: 04/16/2018

Number of Days to Update: 46

Source: Department of Toxic Substances Control

Telephone: 916-323-3400 Last EDR Contact: 02/28/2018

Next Scheduled EDR Contact: 06/18/2018 Data Release Frequency: Varies

LIENS 2: CERCLA Lien Information

A Federal CERCLA ('Superfund') lien can exist by operation of law at any site or property at which EPA has spent Superfund monies. These monies are spent to investigate and address releases and threatened releases of contamination. CERCLIS provides information as to the identity of these sites and properties.

Date of Government Version: 12/11/2017 Date Data Arrived at EDR: 12/22/2017 Date Made Active in Reports: 01/12/2018

Number of Days to Update: 21

Source: Environmental Protection Agency

Telephone: 202-564-6023 Last EDR Contact: 02/06/2018

Next Scheduled EDR Contact: 05/21/2018 Data Release Frequency: Semi-Annually

DEED: Deed Restriction Listing

Site Mitigation and Brownfields Reuse Program Facility Sites with Deed Restrictions & Hazardous Waste Management Program Facility Sites with Deed / Land Use Restriction. The DTSC Site Mitigation and Brownfields Reuse Program (SMBRP) list includes sites cleaned up under the program's oversight and generally does not include current or former hazardous waste facilities that required a hazardous waste facility permit. The list represents deed restrictions that are active. Some sites have multiple deed restrictions. The DTSC Hazardous Waste Management Program (HWMP) has developed a list of current or former hazardous waste facilities that have a recorded land use restriction at the local county recorder's office. The land use restrictions on this list were required by the DTSC HWMP as a result of the presence of hazardous substances that remain on site after the facility (or part of the facility) has been closed or cleaned up. The types of land use restriction include deed notice, deed restriction, or a land use restriction that binds current and future owners.

Date of Government Version: 02/08/2018 Date Data Arrived at EDR: 02/08/2018 Date Made Active in Reports: 02/08/2018

Number of Days to Update: 0

Source: DTSC and SWRCB Telephone: 916-323-3400 Last EDR Contact: 03/06/2018

Next Scheduled EDR Contact: 06/18/2018 Data Release Frequency: Semi-Annually

Records of Emergency Release Reports

HMIRS: Hazardous Materials Information Reporting System

Hazardous Materials Incident Report System. HMIRS contains hazardous material spill incidents reported to DOT.

Date of Government Version: 01/19/2018 Date Data Arrived at EDR: 01/19/2018 Date Made Active in Reports: 03/23/2018

Number of Days to Update: 63

Source: U.S. Department of Transportation

Telephone: 202-366-4555 Last EDR Contact: 03/27/2018

Next Scheduled EDR Contact: 07/09/2018
Data Release Frequency: Quarterly

CHMIRS: California Hazardous Material Incident Report System

California Hazardous Material Incident Reporting System. CHMIRS contains information on reported hazardous material incidents (accidental releases or spills).

Date of Government Version: 02/15/2018 Date Data Arrived at EDR: 02/20/2018 Date Made Active in Reports: 04/03/2018

Number of Days to Update: 42

Source: Office of Emergency Services

Telephone: 916-845-8400 Last EDR Contact: 04/24/2018

Next Scheduled EDR Contact: 08/06/2018 Data Release Frequency: Semi-Annually

LDS: Land Disposal Sites Listing (GEOTRACKER)

Land Disposal sites (Landfills) included in GeoTracker. GeoTracker is the Water Boards data management system for sites that impact, or have the potential to impact, water quality in California, with emphasis on groundwater.

Date of Government Version: 03/12/2018 Date Data Arrived at EDR: 03/14/2018 Date Made Active in Reports: 03/21/2018

Number of Days to Update: 7

Source: State Water Qualilty Control Board

Telephone: 866-480-1028 Last EDR Contact: 12/12/2018

Next Scheduled EDR Contact: 06/25/2018 Data Release Frequency: Quarterly

MCS: Military Cleanup Sites Listing (GEOTRACKER)

Military sites (consisting of: Military UST sites; Military Privatized sites; and Military Cleanup sites [formerly known as DoD non UST]) included in GeoTracker. GeoTracker is the Water Boards data management system for sites that impact, or have the potential to impact, water quality in California, with emphasis on groundwater.

Date of Government Version: 03/12/2018 Date Data Arrived at EDR: 03/14/2018 Date Made Active in Reports: 03/21/2018

Number of Days to Update: 7

Source: State Water Resources Control Board

Telephone: 866-480-1028 Last EDR Contact: 12/12/2018

Next Scheduled EDR Contact: 06/25/2018 Data Release Frequency: Quarterly

SPILLS 90: SPILLS90 data from FirstSearch

Spills 90 includes those spill and release records available exclusively from FirstSearch databases. Typically, they may include chemical, oil and/or hazardous substance spills recorded after 1990. Duplicate records that are already included in EDR incident and release records are not included in Spills 90.

Date of Government Version: 06/06/2012 Date Data Arrived at EDR: 01/03/2013 Date Made Active in Reports: 02/22/2013

Number of Days to Update: 50

Source: FirstSearch Telephone: N/A

Last EDR Contact: 01/03/2013
Next Scheduled EDR Contact: N/A

Data Release Frequency: No Update Planned

Other Ascertainable Records

RCRA NonGen / NLR: RCRA - Non Generators / No Longer Regulated

RCRAInfo is EPA's comprehensive information system, providing access to data supporting the Resource Conservation and Recovery Act (RCRA) of 1976 and the Hazardous and Solid Waste Amendments (HSWA) of 1984. The database includes selective information on sites which generate, transport, store, treat and/or dispose of hazardous waste as defined by the Resource Conservation and Recovery Act (RCRA). Non-Generators do not presently generate hazardous waste.

Date of Government Version: 12/11/2017 Date Data Arrived at EDR: 12/26/2017 Date Made Active in Reports: 02/09/2018

Number of Days to Update: 45

Source: Environmental Protection Agency

Telephone: (415) 495-8895 Last EDR Contact: 03/28/2018

Next Scheduled EDR Contact: 07/09/2018 Data Release Frequency: Quarterly

FUDS: Formerly Used Defense Sites

The listing includes locations of Formerly Used Defense Sites properties where the US Army Corps of Engineers is actively working or will take necessary cleanup actions.

Date of Government Version: 01/31/2015 Date Data Arrived at EDR: 07/08/2015 Date Made Active in Reports: 10/13/2015

Number of Days to Update: 97

Source: U.S. Army Corps of Engineers

Telephone: 202-528-4285 Last EDR Contact: 02/21/2018

Next Scheduled EDR Contact: 06/04/2018
Data Release Frequency: Varies

DOD: Department of Defense Sites

This data set consists of federally owned or administered lands, administered by the Department of Defense, that have any area equal to or greater than 640 acres of the United States, Puerto Rico, and the U.S. Virgin Islands.

Date of Government Version: 12/31/2005 Date Data Arrived at EDR: 11/10/2006 Date Made Active in Reports: 01/11/2007

Number of Days to Update: 62

Source: USGS

Telephone: 888-275-8747 Last EDR Contact: 04/13/2018

Next Scheduled EDR Contact: 07/23/2018 Data Release Frequency: Semi-Annually

FEDLAND: Federal and Indian Lands

Federally and Indian administrated lands of the United States. Lands included are administrated by: Army Corps of Engineers, Bureau of Reclamation, National Wild and Scenic River, National Wildlife Refuge, Public Domain Land, Wilderness, Wilderness Study Area, Wildlife Management Area, Bureau of Indian Affairs, Bureau of Land Management, Department of Justice, Forest Service, Fish and Wildlife Service, National Park Service.

Date of Government Version: 12/31/2005 Date Data Arrived at EDR: 02/06/2006 Date Made Active in Reports: 01/11/2007

Number of Days to Update: 339

Source: U.S. Geological Survey Telephone: 888-275-8747 Last EDR Contact: 04/11/2018

Next Scheduled EDR Contact: 07/23/2018

Data Release Frequency: N/A

SCRD DRYCLEANERS: State Coalition for Remediation of Drycleaners Listing

The State Coalition for Remediation of Drycleaners was established in 1998, with support from the U.S. EPA Office of Superfund Remediation and Technology Innovation. It is comprised of representatives of states with established drycleaner remediation programs. Currently the member states are Alabama, Connecticut, Florida, Illinois, Kansas, Minnesota, Missouri, North Carolina, Oregon, South Carolina, Tennessee, Texas, and Wisconsin.

Date of Government Version: 01/01/2017 Date Data Arrived at EDR: 02/03/2017 Date Made Active in Reports: 04/07/2017

Number of Days to Update: 63

Source: Environmental Protection Agency

Telephone: 615-532-8599 Last EDR Contact: 02/16/2018

Next Scheduled EDR Contact: 05/28/2018
Data Release Frequency: Varies

US FIN ASSUR: Financial Assurance Information

All owners and operators of facilities that treat, store, or dispose of hazardous waste are required to provide proof that they will have sufficient funds to pay for the clean up, closure, and post-closure care of their facilities.

Date of Government Version: 01/11/2018
Date Data Arrived at EDR: 01/19/2018
Date Made Active in Reports: 03/02/2018

Number of Days to Update: 42

Source: Environmental Protection Agency

Telephone: 202-566-1917 Last EDR Contact: 03/27/2018

Next Scheduled EDR Contact: 07/09/2018
Data Release Frequency: Quarterly

EPA WATCH LIST: EPA WATCH LIST

EPA maintains a "Watch List" to facilitate dialogue between EPA, state and local environmental agencies on enforcement matters relating to facilities with alleged violations identified as either significant or high priority. Being on the Watch List does not mean that the facility has actually violated the law only that an investigation by EPA or a state or local environmental agency has led those organizations to allege that an unproven violation has in fact occurred. Being on the Watch List does not represent a higher level of concern regarding the alleged violations that were detected, but instead indicates cases requiring additional dialogue between EPA, state and local agencies - primarily because of the length of time the alleged violation has gone unaddressed or unresolved.

Date of Government Version: 08/30/2013 Date Data Arrived at EDR: 03/21/2014 Date Made Active in Reports: 06/17/2014

Number of Days to Update: 88

Source: Environmental Protection Agency

Telephone: 617-520-3000 Last EDR Contact: 01/31/2018

Next Scheduled EDR Contact: 05/21/2018
Data Release Frequency: Quarterly

2020 COR ACTION: 2020 Corrective Action Program List

The EPA has set ambitious goals for the RCRA Corrective Action program by creating the 2020 Corrective Action Universe. This RCRA cleanup baseline includes facilities expected to need corrective action. The 2020 universe contains a wide variety of sites. Some properties are heavily contaminated while others were contaminated but have since been cleaned up. Still others have not been fully investigated yet, and may require little or no remediation. Inclusion in the 2020 Universe does not necessarily imply failure on the part of a facility to meet its RCRA obligations.

Date of Government Version: 04/22/2013 Date Data Arrived at EDR: 03/03/2015 Date Made Active in Reports: 03/09/2015

Number of Days to Update: 6

Source: Environmental Protection Agency Telephone: 703-308-4044

Last EDR Contact: 02/08/2018

Next Scheduled EDR Contact: 05/21/2018

Data Release Frequency: Varies

TSCA: Toxic Substances Control Act

Toxic Substances Control Act. TSCA identifies manufacturers and importers of chemical substances included on the TSCA Chemical Substance Inventory list. It includes data on the production volume of these substances by plant site.

Date of Government Version: 12/31/2016 Date Data Arrived at EDR: 06/21/2017 Date Made Active in Reports: 01/05/2018

Number of Days to Update: 198

Source: EPA

Telephone: 202-260-5521 Last EDR Contact: 03/23/2018

Next Scheduled EDR Contact: 07/02/2018 Data Release Frequency: Every 4 Years

TRIS: Toxic Chemical Release Inventory System

Toxic Release Inventory System. TRIS identifies facilities which release toxic chemicals to the air, water and land in reportable quantities under SARA Title III Section 313.

Date of Government Version: 12/31/2016 Date Data Arrived at EDR: 01/10/2018 Date Made Active in Reports: 01/12/2018

Number of Days to Update: 2

Source: EPA

Telephone: 202-566-0250 Last EDR Contact: 02/23/2018

Next Scheduled EDR Contact: 06/04/2018 Data Release Frequency: Annually

SSTS: Section 7 Tracking Systems

Section 7 of the Federal Insecticide, Fungicide and Rodenticide Act, as amended (92 Stat. 829) requires all registered pesticide-producing establishments to submit a report to the Environmental Protection Agency by March 1st each year. Each establishment must report the types and amounts of pesticides, active ingredients and devices being produced, and those having been produced and sold or distributed in the past year.

Date of Government Version: 12/31/2009 Date Data Arrived at EDR: 12/10/2010 Date Made Active in Reports: 02/25/2011

Number of Days to Update: 77

Source: EPA Telephone: 202-564-4203

Last EDR Contact: 04/09/2018

Next Scheduled EDR Contact: 08/06/2018 Data Release Frequency: Annually

ROD: Records Of Decision

Record of Decision. ROD documents mandate a permanent remedy at an NPL (Superfund) site containing technical and health information to aid in the cleanup.

Date of Government Version: 12/11/2017 Date Data Arrived at EDR: 12/22/2017 Date Made Active in Reports: 01/12/2018

Number of Days to Update: 21

Source: EPA

Telephone: 703-416-0223 Last EDR Contact: 03/09/2018

Next Scheduled EDR Contact: 06/18/2018 Data Release Frequency: Annually

RMP: Risk Management Plans

When Congress passed the Clean Air Act Amendments of 1990, it required EPA to publish regulations and guidance for chemical accident prevention at facilities using extremely hazardous substances. The Risk Management Program Rule (RMP Rule) was written to implement Section 112(r) of these amendments. The rule, which built upon existing industry codes and standards, requires companies of all sizes that use certain flammable and toxic substances to develop a Risk Management Program, which includes a(n): Hazard assessment that details the potential effects of an accidental release, an accident history of the last five years, and an evaluation of worst-case and alternative accidental releases; Prevention program that includes safety precautions and maintenance, monitoring, and employee training measures; and Emergency response program that spells out emergency health care, employee training measures and procedures for informing the public and response agencies (e.g the fire department) should an accident occur.

Date of Government Version: 11/02/2017 Date Data Arrived at EDR: 11/17/2017 Date Made Active in Reports: 12/08/2017

Number of Days to Update: 21

Source: Environmental Protection Agency Telephone: 202-564-8600

Last EDR Contact: 04/20/2018

Next Scheduled EDR Contact: 08/06/2018
Data Release Frequency: Varies

RAATS: RCRA Administrative Action Tracking System

RCRA Administration Action Tracking System. RAATS contains records based on enforcement actions issued under RCRA pertaining to major violators and includes administrative and civil actions brought by the EPA. For administration actions after September 30, 1995, data entry in the RAATS database was discontinued. EPA will retain a copy of the database for historical records. It was necessary to terminate RAATS because a decrease in agency resources made it impossible to continue to update the information contained in the database.

Date of Government Version: 04/17/1995 Date Data Arrived at EDR: 07/03/1995 Date Made Active in Reports: 08/07/1995

Number of Days to Update: 35

Source: EPA

Telephone: 202-564-4104 Last EDR Contact: 06/02/2008

Next Scheduled EDR Contact: 09/01/2008
Data Release Frequency: No Update Planned

PRP: Potentially Responsible Parties

A listing of verified Potentially Responsible Parties

Date of Government Version: 10/25/2013 Date Data Arrived at EDR: 10/17/2014 Date Made Active in Reports: 10/20/2014

Number of Days to Update: 3

Source: EPA

Telephone: 202-564-6023 Last EDR Contact: 02/06/2018

Next Scheduled EDR Contact: 05/21/2018 Data Release Frequency: Quarterly

PADS: PCB Activity Database System

PCB Activity Database. PADS Identifies generators, transporters, commercial storers and/or brokers and disposers of PCB's who are required to notify the EPA of such activities.

Date of Government Version: 06/01/2017 Date Data Arrived at EDR: 06/09/2017 Date Made Active in Reports: 10/13/2017

Number of Days to Update: 126

Source: EPA

Telephone: 202-566-0500 Last EDR Contact: 04/13/2018

Next Scheduled EDR Contact: 07/23/2018
Data Release Frequency: Annually

ICIS: Integrated Compliance Information System

The Integrated Compliance Information System (ICIS) supports the information needs of the national enforcement and compliance program as well as the unique needs of the National Pollutant Discharge Elimination System (NPDES) program.

Date of Government Version: 11/18/2016 Date Data Arrived at EDR: 11/23/2016 Date Made Active in Reports: 02/10/2017

Number of Days to Update: 79

Source: Environmental Protection Agency

Telephone: 202-564-2501 Last EDR Contact: 04/09/2018

Next Scheduled EDR Contact: 07/23/2018
Data Release Frequency: Quarterly

FTTS: FIFRA/ TSCA Tracking System - FIFRA (Federal Insecticide, Fungicide, & Rodenticide Act)/TSCA (Toxic Substances Control Act) FTTS tracks administrative cases and pesticide enforcement actions and compliance activities related to FIFRA,

TSCA and EPCRA (Emergency Planning and Community Right-to-Know Act). To maintain currency, EDR contacts the

Agency on a quarterly basis.

Date of Government Version: 04/09/2009 Date Data Arrived at EDR: 04/16/2009 Date Made Active in Reports: 05/11/2009

Number of Days to Update: 25

Source: EPA/Office of Prevention, Pesticides and Toxic Substances

Telephone: 202-566-1667 Last EDR Contact: 08/18/2017

Next Scheduled EDR Contact: 12/04/2017 Data Release Frequency: Quarterly

FTTS INSP: FIFRA/ TSCA Tracking System - FIFRA (Federal Insecticide, Fungicide, & Rodenticide Act)/TSCA (Toxic Substances Control Act) A listing of FIFRA/TSCA Tracking System (FTTS) inspections and enforcements.

Date of Government Version: 04/09/2009 Date Data Arrived at EDR: 04/16/2009 Date Made Active in Reports: 05/11/2009

Number of Days to Update: 25

Source: EPA

Telephone: 202-566-1667 Last EDR Contact: 08/18/2017

Next Scheduled EDR Contact: 12/04/2017 Data Release Frequency: Quarterly

MLTS: Material Licensing Tracking System

MLTS is maintained by the Nuclear Regulatory Commission and contains a list of approximately 8,100 sites which possess or use radioactive materials and which are subject to NRC licensing requirements. To maintain currency, EDR contacts the Agency on a quarterly basis.

Date of Government Version: 08/30/2016 Date Data Arrived at EDR: 09/08/2016 Date Made Active in Reports: 10/21/2016

Number of Days to Update: 43

Source: Nuclear Regulatory Commission Telephone: 301-415-7169

Last EDR Contact: 01/19/2018
Next Scheduled EDR Contact:

Next Scheduled EDR Contact: 05/21/2018 Data Release Frequency: Quarterly

COAL ASH DOE: Steam-Electric Plant Operation Data
A listing of power plants that store ash in surface ponds.

Date of Government Version: 12/31/2005 Date Data Arrived at EDR: 08/07/2009 Date Made Active in Reports: 10/22/2009

Number of Days to Update: 76

Source: Department of Energy Telephone: 202-586-8719 Last EDR Contact: 03/09/2018

Next Scheduled EDR Contact: 06/18/2018 Data Release Frequency: Varies

COAL ASH EPA: Coal Combustion Residues Surface Impoundments List

A listing of coal combustion residues surface impoundments with high hazard potential ratings.

Date of Government Version: 07/01/2014 Date Data Arrived at EDR: 09/10/2014 Date Made Active in Reports: 10/20/2014

Number of Days to Update: 40

Source: Environmental Protection Agency

Telephone: N/A

Last EDR Contact: 03/06/2018

Next Scheduled EDR Contact: 06/18/2018 Data Release Frequency: Varies

PCB TRANSFORMER: PCB Transformer Registration Database

The database of PCB transformer registrations that includes all PCB registration submittals.

Date of Government Version: 05/24/2017 Date Data Arrived at EDR: 11/30/2017 Date Made Active in Reports: 12/15/2017

Number of Days to Update: 15

Source: Environmental Protection Agency

Telephone: 202-566-0517 Last EDR Contact: 01/26/2018

Next Scheduled EDR Contact: 05/07/2018

Data Release Frequency: Varies

RADINFO: Radiation Information Database

The Radiation Information Database (RADINFO) contains information about facilities that are regulated by U.S. Environmental Protection Agency (EPA) regulations for radiation and radioactivity.

Date of Government Version: 01/03/2018 Date Data Arrived at EDR: 01/04/2018 Date Made Active in Reports: 04/13/2018

Number of Days to Update: 99

Source: Environmental Protection Agency

Telephone: 202-343-9775 Last EDR Contact: 04/05/2018

Next Scheduled EDR Contact: 07/16/2018
Data Release Frequency: Quarterly

HIST FTTS: FIFRA/TSCA Tracking System Administrative Case Listing

A complete administrative case listing from the FIFRA/TSCA Tracking System (FTTS) for all ten EPA regions. The information was obtained from the National Compliance Database (NCDB). NCDB supports the implementation of FIFRA (Federal Insecticide, Fungicide, and Rodenticide Act) and TSCA (Toxic Substances Control Act). Some EPA regions are now closing out records. Because of that, and the fact that some EPA regions are not providing EPA Headquarters with updated records, it was decided to create a HIST FTTS database. It included records that may not be included in the newer FTTS database updates. This database is no longer updated.

Date of Government Version: 10/19/2006 Date Data Arrived at EDR: 03/01/2007 Date Made Active in Reports: 04/10/2007

Number of Days to Update: 40

Source: Environmental Protection Agency

Telephone: 202-564-2501 Last EDR Contact: 12/17/2007

Next Scheduled EDR Contact: 03/17/2008

Data Release Frequency: No Update Planned

HIST FTTS INSP: FIFRA/TSCA Tracking System Inspection & Enforcement Case Listing

A complete inspection and enforcement case listing from the FIFRA/TSCA Tracking System (FTTS) for all ten EPA regions. The information was obtained from the National Compliance Database (NCDB). NCDB supports the implementation of FIFRA (Federal Insecticide, Fungicide, and Rodenticide Act) and TSCA (Toxic Substances Control Act). Some EPA regions are now closing out records. Because of that, and the fact that some EPA regions are not providing EPA Headquarters with updated records, it was decided to create a HIST FTTS database. It included records that may not be included in the newer FTTS database updates. This database is no longer updated.

Date of Government Version: 10/19/2006 Date Data Arrived at EDR: 03/01/2007 Date Made Active in Reports: 04/10/2007

Number of Days to Update: 40

Source: Environmental Protection Agency

Telephone: 202-564-2501 Last EDR Contact: 12/17/2008

Next Scheduled EDR Contact: 03/17/2008 Data Release Frequency: No Update Planned

DOT OPS: Incident and Accident Data

Department of Transporation, Office of Pipeline Safety Incident and Accident data.

Date of Government Version: 07/31/2012 Date Data Arrived at EDR: 08/07/2012 Date Made Active in Reports: 09/18/2012

Number of Days to Update: 42

Source: Department of Transporation, Office of Pipeline Safety

Telephone: 202-366-4595 Last EDR Contact: 01/19/2018

Next Scheduled EDR Contact: 05/14/2018 Data Release Frequency: Varies

CONSENT: Superfund (CERCLA) Consent Decrees

Major legal settlements that establish responsibility and standards for cleanup at NPL (Superfund) sites. Released periodically by United States District Courts after settlement by parties to litigation matters.

Date of Government Version: 12/31/2017 Date Data Arrived at EDR: 01/24/2018 Date Made Active in Reports: 04/13/2018

Number of Days to Update: 79

Source: Department of Justice, Consent Decree Library

Telephone: Varies

Last EDR Contact: 04/06/2018

Next Scheduled EDR Contact: 07/02/2018 Data Release Frequency: Varies

BRS: Biennial Reporting System

The Biennial Reporting System is a national system administered by the EPA that collects data on the generation and management of hazardous waste. BRS captures detailed data from two groups: Large Quantity Generators (LQG) and Treatment, Storage, and Disposal Facilities.

Date of Government Version: 12/31/2015 Date Data Arrived at EDR: 02/22/2017 Date Made Active in Reports: 09/28/2017

Number of Days to Update: 218

Source: EPA/NTIS Telephone: 800-424-9346 Last EDR Contact: 02/23/2018

Next Scheduled EDR Contact: 06/04/2018 Data Release Frequency: Biennially

INDIAN RESERV: Indian Reservations

This map layer portrays Indian administered lands of the United States that have any area equal to or greater than 640 acres.

Date of Government Version: 12/31/2014 Date Data Arrived at EDR: 07/14/2015 Date Made Active in Reports: 01/10/2017

Number of Days to Update: 546

Source: USGS

Telephone: 202-208-3710 Last EDR Contact: 04/11/2018

Next Scheduled EDR Contact: 07/23/2018 Data Release Frequency: Semi-Annually

FUSRAP: Formerly Utilized Sites Remedial Action Program

DOE established the Formerly Utilized Sites Remedial Action Program (FUSRAP) in 1974 to remediate sites where radioactive contamination remained from Manhattan Project and early U.S. Atomic Energy Commission (AEC) operations.

Date of Government Version: 12/23/2016 Date Data Arrived at EDR: 12/27/2016 Date Made Active in Reports: 02/17/2017

Number of Days to Update: 52

Source: Department of Energy Telephone: 202-586-3559 Last EDR Contact: 01/19/2018

Next Scheduled EDR Contact: 05/21/2018 Data Release Frequency: Varies

UMTRA: Uranium Mill Tailings Sites

Uranium ore was mined by private companies for federal government use in national defense programs. When the mills shut down, large piles of the sand-I ke material (mill tailings) remain after uranium has been extracted from the ore. Levels of human exposure to radioactive materials from the piles are low; however, in some cases tailings were used as construction materials before the potential health hazards of the tailings were recognized.

Date of Government Version: 06/23/2017 Date Data Arrived at EDR: 10/11/2017 Date Made Active in Reports: 11/03/2017

Number of Days to Update: 23

Source: Department of Energy Telephone: 505-845-0011 Last EDR Contact: 02/23/2018

Next Scheduled EDR Contact: 06/04/2018 Data Release Frequency: Varies

LEAD SMELTER 1: Lead Smelter Sites

A listing of former lead smelter site locations.

Date of Government Version: 01/09/2018 Date Data Arrived at EDR: 02/06/2018 Date Made Active in Reports: 03/02/2018

Number of Days to Update: 24

Source: Environmental Protection Agency

Telephone: 703-603-8787 Last EDR Contact: 04/06/2018

Next Scheduled EDR Contact: 07/16/2018 Data Release Frequency: Varies

LEAD SMELTER 2: Lead Smelter Sites

A list of several hundred sites in the U.S. where secondary lead smelting was done from 1931and 1964. These sites

may pose a threat to public health through ingestion or inhalation of contaminated soil or dust

Date of Government Version: 04/05/2001 Date Data Arrived at EDR: 10/27/2010 Date Made Active in Reports: 12/02/2010

Number of Days to Update: 36

Source: American Journal of Public Health

Telephone: 703-305-6451 Last EDR Contact: 12/02/2009 Next Scheduled EDR Contact: N/A

Data Release Frequency: No Update Planned

US AIRS (AFS): Aerometric Information Retrieval System Facility Subsystem (AFS)

The database is a sub-system of Aerometric Information Retrieval System (AIRS). AFS contains compliance data on air pollution point sources regulated by the U.S. EPA and/or state and local air regulatory agencies. This information comes from source reports by various stationary sources of air pollution, such as electric power plants, steel mills, factories, and universities, and provides information about the air pollutants they produce. Action, air program, air program pollutant, and general level plant data. It is used to track emissions and compliance data from industrial plants.

Date of Government Version: 10/12/2016 Date Data Arrived at EDR: 10/26/2016 Date Made Active in Reports: 02/03/2017

Number of Days to Update: 100

Source: EPA

Telephone: 202-564-2496 Last EDR Contact: 09/26/2017

Next Scheduled EDR Contact: 01/08/2018 Data Release Frequency: Annually

US AIRS MINOR: Air Facility System Data A listing of minor source facilities.

> Date of Government Version: 10/12/2016 Date Data Arrived at EDR: 10/26/2016 Date Made Active in Reports: 02/03/2017

Number of Days to Update: 100

Source: EPA

Telephone: 202-564-2496 Last EDR Contact: 09/26/2017

Next Scheduled EDR Contact: 01/08/2018 Data Release Frequency: Annually

US MINES: Mines Master Index File

Contains all mine identification numbers issued for mines active or opened since 1971. The data also includes violation information.

Date of Government Version: 10/29/2017 Date Data Arrived at EDR: 11/28/2017 Date Made Active in Reports: 01/12/2018

Number of Days to Update: 45

Source: Department of Labor, Mine Safety and Health Administration

Telephone: 303-231-5959 Last EDR Contact: 02/28/2018

Next Scheduled EDR Contact: 06/11/2018 Data Release Frequency: Semi-Annually

US MINES 2: Ferrous and Nonferrous Metal Mines Database Listing

This map layer includes ferrous (ferrous metal mines are facilities that extract ferrous metals, such as iron ore or molybdenum) and nonferrous (Nonferrous metal mines are facilities that extract nonferrous metals, such as gold, silver, copper, zinc, and lead) metal mines in the United States.

Date of Government Version: 12/05/2005 Date Data Arrived at EDR: 02/29/2008 Date Made Active in Reports: 04/18/2008

Number of Days to Update: 49

Source: USGS

Telephone: 703-648-7709 Last EDR Contact: 03/02/2018

Next Scheduled EDR Contact: 06/11/2018
Data Release Frequency: Varies

US MINES 3: Active Mines & Mineral Plants Database Listing

Active Mines and Mineral Processing Plant operations for commodities monitored by the Minerals Information Team of the USGS.

Date of Government Version: 04/14/2011 Date Data Arrived at EDR: 06/08/2011 Date Made Active in Reports: 09/13/2011

Number of Days to Update: 97

Source: USGS

Telephone: 703-648-7709 Last EDR Contact: 03/02/2018

Next Scheduled EDR Contact: 06/11/2018 Data Release Frequency: Varies

ABANDONED MINES: Abandoned Mines

An inventory of land and water impacted by past mining (primarily coal mining) is maintained by OSMRE to provide information needed to implement the Surface Mining Control and Reclamation Act of 1977 (SMCRA). The inventory contains information on the location, type, and extent of AML impacts, as well as, information on the cost associated with the reclamation of those problems. The inventory is based upon field surveys by State, Tribal, and OSMRE program officials. It is dynamic to the extent that it is modified as new problems are identified and existing problems are reclaimed.

Date of Government Version: 12/20/2017 Date Data Arrived at EDR: 12/21/2017 Date Made Active in Reports: 03/23/2018

Number of Days to Update: 92

Source: Department of Interior Telephone: 202-208-2609 Last EDR Contact: 03/07/2018

Next Scheduled EDR Contact: 06/25/2018
Data Release Frequency: Quarterly

FINDS: Facility Index System/Facility Registry System

Facility Index System. FINDS contains both facility information and 'pointers' to other sources that contain more detail. EDR includes the following FINDS databases in this report: PCS (Permit Compliance System), AIRS (Aerometric Information Retrieval System), DOCKET (Enforcement Docket used to manage and track information on civil judicial enforcement cases for all environmental statutes), FURS (Federal Underground Injection Control), C-DOCKET (Criminal Docket System used to track criminal enforcement actions for all environmental statutes), FFIS (Federal Facilities Information System), STATE (State Environmental Laws and Statutes), and PADS (PCB Activity Data System).

Date of Government Version: 02/21/2018 Date Data Arrived at EDR: 02/23/2018 Date Made Active in Reports: 03/23/2018

Number of Days to Update: 28

Source: EPA

Telephone: (415) 947-8000 Last EDR Contact: 02/23/2018

Next Scheduled EDR Contact: 06/18/2018 Data Release Frequency: Quarterly

ECHO: Enforcement & Compliance History Information

ECHO provides integrated compliance and enforcement information for about 800,000 regulated facilities nationwide.

Date of Government Version: 01/13/2018 Date Data Arrived at EDR: 01/19/2018 Date Made Active in Reports: 03/02/2018

Number of Days to Update: 42

Source: Environmental Protection Agency

Telephone: 202-564-2280 Last EDR Contact: 03/07/2018

Next Scheduled EDR Contact: 06/18/2018 Data Release Frequency: Quarterly

UXO: Unexploded Ordnance Sites

A listing of unexploded ordnance site locations

Date of Government Version: 09/30/2016 Date Data Arrived at EDR: 10/31/2017 Date Made Active in Reports: 01/12/2018

Number of Days to Update: 73

Source: Department of Defense Telephone: 703-704-1564 Last EDR Contact: 04/13/2018

Next Scheduled EDR Contact: 07/30/2018 Data Release Frequency: Varies

DOCKET HWC: Hazardous Waste Compliance Docket Listing

A complete list of the Federal Agency Hazardous Waste Compliance Docket Facilities.

Date of Government Version: 01/04/2018 Date Data Arrived at EDR: 01/19/2018 Date Made Active in Reports: 04/13/2018

Number of Days to Update: 84

Source: Environmental Protection Agency

Telephone: 202-564-0527 Last EDR Contact: 03/02/2018

Next Scheduled EDR Contact: 06/11/2018 Data Release Frequency: Varies

FUELS PROGRAM: EPA Fuels Program Registered Listing

This listing includes facilities that are registered under the Part 80 (Code of Federal Regulations) EPA Fuels

Programs. All companies now are required to submit new and updated registrations.

Date of Government Version: 02/20/2018 Date Data Arrived at EDR: 02/21/2018 Date Made Active in Reports: 03/23/2018

Number of Days to Update: 30

Source: EPA

Telephone: 800-385-6164 Last EDR Contact: 02/21/2018

Next Scheduled EDR Contact: 06/04/2018 Data Release Frequency: Quarterly

CA BOND EXP. PLAN: Bond Expenditure Plan

Department of Health Services developed a site-specific expenditure plan as the basis for an appropriation of

Hazardous Substance Cleanup Bond Act funds. It is not updated.

Date of Government Version: 01/01/1989 Date Data Arrived at EDR: 07/27/1994 Date Made Active in Reports: 08/02/1994

Number of Days to Update: 6

Source: Department of Health Services

Telephone: 916-255-2118 Last EDR Contact: 05/31/1994 Next Scheduled EDR Contact: N/A

Data Release Frequency: No Update Planned

CORTESE: "Cortese" Hazardous Waste & Substances Sites List

The sites for the list are designated by the State Water Resource Control Board (LUST), the Integrated Waste

Board (SWF/LS), and the Department of Toxic Substances Control (Cal-Sites).

Date of Government Version: 02/08/2018 Date Data Arrived at EDR: 02/08/2018 Date Made Active in Reports: 02/08/2018

Number of Days to Update: 0

Source: CAL EPA/Office of Emergency Information

Telephone: 916-323-3400 Last EDR Contact: 03/27/2018

Next Scheduled EDR Contact: 07/09/2018 Data Release Frequency: Quarterly

DRYCLEANERS: Cleaner Facilities

A list of drycleaner related facilities that have EPA ID numbers. These are facilities with certain SIC codes: power laundries, family and commercial; garment pressing and cleaner's agents; linen supply; coin-operated laundries and cleaning; drycleaning plants, except rugs; carpet and upholster cleaning; industrial launderers; laundry and garment services.

Date of Government Version: 12/01/2017 Date Data Arrived at EDR: 02/02/2018 Date Made Active in Reports: 03/16/2018

Number of Days to Update: 42

Source: Department of Toxic Substance Control

Telephone: 916-327-4498 Last EDR Contact: 02/28/2018

Next Scheduled EDR Contact: 06/18/2018 Data Release Frequency: Annually

EMI: Emissions Inventory Data

Toxics and criteria pollutant emissions data collected by the ARB and local air pollution agencies.

Date of Government Version: 12/31/2015 Date Data Arrived at EDR: 03/21/2017 Date Made Active in Reports: 08/15/2017

Number of Days to Update: 147

Source: California Air Resources Board

Telephone: 916-322-2990 Last EDR Contact: 03/23/2018

Next Scheduled EDR Contact: 07/02/2018

Data Release Frequency: Varies

ENF: Enforcement Action Listing

A listing of Water Board Enforcement Actions. Formal is everything except Oral/Verbal Communication, Notice of Violation, Expedited Payment Letter, and Staff Enforcement Letter.

Date of Government Version: 01/22/2018 Date Data Arrived at EDR: 01/24/2018 Date Made Active in Reports: 03/19/2018

Number of Days to Update: 54

Source: State Water Resoruces Control Board

Telephone: 916-445-9379 Last EDR Contact: 04/18/2018

Next Scheduled EDR Contact: 08/06/2018 Data Release Frequency: Varies

Financial Assurance 1: Financial Assurance Information Listing

Financial Assurance information

Date of Government Version: 01/22/2018 Date Data Arrived at EDR: 01/24/2018 Date Made Active in Reports: 03/20/2018

Number of Days to Update: 55

Source: Department of Toxic Substances Control

Telephone: 916-255-3628 Last EDR Contact: 04/18/2018

Next Scheduled EDR Contact: 08/06/2018 Data Release Frequency: Varies

Financial Assurance 2: Financial Assurance Information Listing

A listing of financial assurance information for solid waste facilities. Financial assurance is intended to ensure that resources are available to pay for the cost of closure, post-closure care, and corrective measures if the owner or operator of a regulated facility is unable or unwilling to pay.

Date of Government Version: 02/14/2018 Date Data Arrived at EDR: 02/16/2018 Date Made Active in Reports: 04/03/2018

Number of Days to Update: 46

Source: California Integrated Waste Management Board

Telephone: 916-341-6066 Last EDR Contact: 02/08/2018

Next Scheduled EDR Contact: 05/28/2018 Data Release Frequency: Varies

HAZNET: Facility and Manifest Data

Facility and Manifest Data. The data is extracted from the copies of hazardous waste manifests received each year by the DTSC. The annual volume of manifests is typically 700,000 - 1,000,000 annually, representing approximately 350,000 - 500,000 shipments. Data are from the manifests submitted without correction, and therefore many contain some invalid values for data elements such as generator ID, TSD ID, waste category, and disposal method. This database begins with calendar year 1993.

Date of Government Version: 12/31/2016 Date Data Arrived at EDR: 07/12/2017 Date Made Active in Reports: 10/17/2017

Number of Days to Update: 97

Source: California Environmental Protection Agency

Telephone: 916-255-1136 Last EDR Contact: 04/12/2018

Next Scheduled EDR Contact: 07/23/2018 Data Release Frequency: Annually

ICE: ICE

Contains data pertaining to the Permitted Facilities with Inspections / Enforcements sites tracked in Envirostor.

Date of Government Version: 02/20/2018 Date Data Arrived at EDR: 02/21/2018 Date Made Active in Reports: 04/03/2018

Number of Days to Update: 41

Source: Department of Toxic Subsances Control

Telephone: 877-786-9427 Last EDR Contact: 02/21/2018

Next Scheduled EDR Contact: 06/04/2018 Data Release Frequency: Quarterly

HIST CORTESE: Hazardous Waste & Substance Site List

The sites for the list are designated by the State Water Resource Control Board [LUST], the Integrated Waste Board [SWF/LS], and the Department of Toxic Substances Control [CALSITES]. This listing is no longer updated by the state agency.

Date of Government Version: 04/01/2001 Date Data Arrived at EDR: 01/22/2009 Date Made Active in Reports: 04/08/2009

Number of Days to Update: 76

Source: Department of Toxic Substances Control

Telephone: 916-323-3400 Last EDR Contact: 01/22/2009 Next Scheduled EDR Contact: N/A

Data Release Frequency: No Update Planned

HWP: EnviroStor Permitted Facilities Listing

Detailed information on permitted hazardous waste facilities and corrective action ("cleanups") tracked in EnviroStor.

Date of Government Version: 02/20/2018 Date Data Arrived at EDR: 02/21/2018 Date Made Active in Reports: 04/03/2018

Number of Days to Update: 41

Source: Department of Toxic Substances Control

Telephone: 916-323-3400 Last EDR Contact: 02/21/2018

Next Scheduled EDR Contact: 06/04/2018 Data Release Frequency: Quarterly

HWT: Registered Hazardous Waste Transporter Database

A listing of hazardous waste transporters. In California, unless specifically exempted, it is unlawful for any person to transport hazardous wastes unless the person holds a valid registration issued by DTSC. A hazardous waste transporter registration is valid for one year and is assigned a unique registration number.

Date of Government Version: 01/08/2018 Date Data Arrived at EDR: 01/09/2018 Date Made Active in Reports: 02/06/2018

Number of Days to Update: 28

Source: Department of Toxic Substances Control

Telephone: 916-440-7145 Last EDR Contact: 04/11/2018

Next Scheduled EDR Contact: 07/23/2018 Data Release Frequency: Quarterly

MINES: Mines Site Location Listing

A listing of mine site locations from the Office of Mine Reclamation.

Date of Government Version: 12/11/2017 Date Data Arrived at EDR: 12/12/2017 Date Made Active in Reports: 01/12/2018

Number of Days to Update: 31

Source: Department of Conservation Telephone: 916-322-1080

Last EDR Contact: 03/14/2018

Next Scheduled EDR Contact: 06/25/2018 Data Release Frequency: Quarterly

MWMP: Medical Waste Management Program Listing

The Medical Waste Management Program (MWMP) ensures the proper handling and disposal of medical waste by permitting and inspecting medical waste Offsite Treatment Facilities (PDF) and Transfer Stations (PDF) throughout the state. MWMP also oversees all Medical Waste Transporters.

Date of Government Version: 02/27/2018 Date Data Arrived at EDR: 03/05/2018 Date Made Active in Reports: 04/16/2018

Number of Days to Update: 42

Source: Department of Public Health Telephone: 916-558-1784

Last EDR Contact: 03/06/2018

Next Scheduled EDR Contact: 06/18/2018 Data Release Frequency: Varies

NPDES: NPDES Permits Listing

A listing of NPDES permits, including stormwater.

Date of Government Version: 02/14/2018 Date Data Arrived at EDR: 02/14/2018 Date Made Active in Reports: 03/15/2018

Number of Days to Update: 29

Source: State Water Resources Control Board

Telephone: 916-445-9379 Last EDR Contact: 03/14/2018

Next Scheduled EDR Contact: 05/28/2018 Data Release Frequency: Quarterly

PEST LIC: Pesticide Regulation Licenses Listing

A listing of licenses and certificates issued by the Department of Pesticide Regulation. The DPR issues licenses and/or certificates to: Persons and businesses that apply or sell pesticides; Pest control dealers and brokers; Persons who advise on agricultural pesticide applications.

Date of Government Version: 03/05/2018 Date Data Arrived at EDR: 03/05/2018 Date Made Active in Reports: 04/19/2018

Number of Days to Update: 45

Source: Department of Pesticide Regulation

Telephone: 916-445-4038 Last EDR Contact: 03/05/2018

Next Scheduled EDR Contact: 06/18/2018 Data Release Frequency: Quarterly

PROC: Certified Processors Database A listing of certified processors

> Date of Government Version: 12/11/2017 Date Data Arrived at EDR: 12/12/2017 Date Made Active in Reports: 01/16/2018

Number of Days to Update: 35

Source: Department of Conservation

Telephone: 916-323-3836 Last EDR Contact: 03/14/2018

Next Scheduled EDR Contact: 06/25/2018 Data Release Frequency: Quarterly

NOTIFY 65: Proposition 65 Records

Listings of all Proposition 65 incidents reported to counties by the State Water Resources Control Board and the Regional Water Quality Control Board. This database is no longer updated by the reporting agency.

Date of Government Version: 12/14/2017 Date Data Arrived at EDR: 12/15/2017 Date Made Active in Reports: 01/16/2018

Number of Days to Update: 32

Source: State Water Resources Control Board

Telephone: 916-445-3846 Last EDR Contact: 03/14/2018

Next Scheduled EDR Contact: 07/02/2018 Data Release Frequency: No Update Planned

UIC: UIC Listing

A listing of wells identified as underground injection wells, in the California Oil and Gas Wells database.

Date of Government Version: 12/11/2017 Date Data Arrived at EDR: 12/12/2017 Date Made Active in Reports: 01/17/2018

Number of Days to Update: 36

Source: Deaprtment of Conservation Telephone: 916-445-2408 Last EDR Contact: 03/14/2018

Next Scheduled EDR Contact: 06/25/2018 Data Release Frequency: Varies

WASTEWATER PITS: Oil Wastewater Pits Listing

Water officials discovered that oil producers have been dumping chemical-laden wastewater into hundreds of unlined pits that are operating without proper permits. Inspections completed by the Central Valley Regional Water Quality Control Board revealed the existence of previously unidentified waste sites. The water board?s review found that more than one-third of the region?s active disposal pits are operating without permission.

Date of Government Version: 04/15/2015 Date Data Arrived at EDR: 04/17/2015 Date Made Active in Reports: 06/23/2015

Number of Days to Update: 67

Source: RWQCB, Central Valley Region

Telephone: 559-445-5577 Last EDR Contact: 04/13/2018

Next Scheduled EDR Contact: 07/23/2018 Data Release Frequency: Varies

WDS: Waste Discharge System

Sites which have been issued waste discharge requirements.

Date of Government Version: 06/19/2007 Date Data Arrived at EDR: 06/20/2007 Date Made Active in Reports: 06/29/2007

Number of Days to Update: 9

Source: State Water Resources Control Board

Telephone: 916-341-5227 Last EDR Contact: 02/15/2018

Next Scheduled EDR Contact: 06/04/2018 Data Release Frequency: Quarterly

WIP: Well Investigation Program Case List

Well Investigation Program case in the San Gabriel and San Fernando Valley area.

Date of Government Version: 07/03/2009 Date Data Arrived at EDR: 07/21/2009 Date Made Active in Reports: 08/03/2009

Number of Days to Update: 13

Source: Los Angeles Water Quality Control Board

Telephone: 213-576-6726 Last EDR Contact: 03/21/2018

Next Scheduled EDR Contact: 07/09/2018

Data Release Frequency: Varies

EDR HIGH RISK HISTORICAL RECORDS

EDR Exclusive Records

EDR MGP: EDR Proprietary Manufactured Gas Plants

The EDR Proprietary Manufactured Gas Plant Database includes records of coal gas plants (manufactured gas plants) compiled by EDR's researchers. Manufactured gas sites were used in the United States from the 1800's to 1950's to produce a gas that could be distributed and used as fuel. These plants used whale oil, rosin, coal, or a mixture of coal, oil, and water that also produced a significant amount of waste. Many of the byproducts of the gas production, such as coal tar (oily waste containing volatile and non-volatile chemicals), sludges, oils and other compounds are potentially hazardous to human health and the environment. The byproduct from this process was frequently disposed of directly at the plant site and can remain or spread slowly, serving as a continuous source of soil and groundwater contamination.

Date of Government Version: N/A Source: EDR, Inc.

Date Data Arrived at EDR: N/A Telephone: N/A

Date Made Active in Reports: N/A Last EDR Contact: N/A

Number of Days to Update: N/A

Next Scheduled EDR Contact: N/A

Data Release Frequency: No Update Planned

EDR Hist Auto: EDR Exclusive Historical Auto Stations

EDR has searched selected national collections of business directories and has collected listings of potential gas station/filling station/service station sites that were available to EDR researchers. EDR's review was limited to those categories of sources that might, in EDR's opinion, include gas station/filling station/service station establishments. The categories reviewed included, but were not limited to gas, gas station, gasoline station, filling station, auto, automobile repair, auto service station, service station, etc. This database falls within a category of information EDR classifies as "High Risk Historical Records", or HRHR. EDR's HRHR effort presents unique and sometimes proprietary data about past sites and operations that typically create environmental concerns, but may not show up in current government records searches.

Date of Government Version: N/A Source: EDR, Inc.
Date Data Arrived at EDR: N/A Telephone: N/A
Date Made Active in Reports: N/A Last EDR Contact: N/A

Number of Days to Update: N/A Next Scheduled EDR Contact: N/A

Data Release Frequency: Varies

EDR Hist Cleaner: EDR Exclusive Historical Cleaners

EDR has searched selected national collections of business directories and has collected listings of potential dry cleaner sites that were available to EDR researchers. EDR's review was limited to those categories of sources that might, in EDR's opinion, include dry cleaning establishments. The categories reviewed included, but were not limited to dry cleaners, cleaners, laundry, laundromat, cleaning/laundry, wash & dry etc. This database falls within a category of information EDR classifies as "High Risk Historical Records", or HRHR. EDR's HRHR effort presents unique and sometimes proprietary data about past sites and operations that typically create environmental concerns, but may not show up in current government records searches.

Date of Government Version: N/A Source: EDR, Inc.

Date Data Arrived at EDR: N/A Telephone: N/A

Date Made Active in Reports: N/A Last EDR Contact: N/A

Number of Days to Update: N/A Next Scheduled EDR Contact: N/A Data Release Frequency: Varies

EDR RECOVERED GOVERNMENT ARCHIVES

Exclusive Recovered Govt. Archives

RGA LF: Recovered Government Archive Solid Waste Facilities List

The EDR Recovered Government Archive Landfill database provides a list of landfills derived from historical databases and includes many records that no longer appear in current government lists. Compiled from Records formerly available from the Department of Resources Recycling and Recovery in California.

Date of Government Version: N/A Date Data Arrived at EDR: 07/01/2013 Date Made Active in Reports: 01/13/2014 Number of Days to Update: 196

Source: Department of Resources Recycling and Recovery Telephone: N/A Last EDR Contact: 06/01/2012 Next Scheduled EDR Contact: N/A Data Release Frequency: Varies

RGA LUST: Recovered Government Archive Leaking Underground Storage Tank

The EDR Recovered Government Archive Leaking Underground Storage Tank database provides a list of LUST incidents derived from historical databases and includes many records that no longer appear in current government lists. Compiled from Records formerly available from the State Water Resources Control Board in California.

Date of Government Version: N/A Date Data Arrived at EDR: 07/01/2013 Date Made Active in Reports: 12/30/2013 Number of Days to Update: 182

Source: State Water Resources Control Board Telephone: N/A Last EDR Contact: 06/01/2012 Next Scheduled EDR Contact: N/A Data Release Frequency: Varies

COUNTY RECORDS

ALAMEDA COUNTY:

Contaminated Sites

A listing of contaminated sites overseen by the Toxic Release Program (oil and groundwater contamination from chemical releases and spills) and the Leaking Underground Storage Tank Program (soil and ground water contamination from leaking petroleum USTs).

Date of Government Version: 01/09/2018 Date Data Arrived at EDR: 01/11/2018 Date Made Active in Reports: 02/22/2018

Number of Days to Update: 42

Source: Alameda County Environmental Health Services

Telephone: 510-567-6700 Last EDR Contact: 04/05/2018

Next Scheduled EDR Contact: 07/23/2018 Data Release Frequency: Semi-Annually

Underground Tanks

Underground storage tank sites located in Alameda county.

Date of Government Version: 01/22/2018 Date Data Arrived at EDR: 01/24/2018 Date Made Active in Reports: 03/28/2018

Number of Days to Update: 63

Source: Alameda County Environmental Health Services

Telephone: 510-567-6700 Last EDR Contact: 04/05/2018

Next Scheduled EDR Contact: 04/24/2047 Data Release Frequency: Semi-Annually

AMADOR COUNTY:

CUPA Facility List Cupa Facility List

> Date of Government Version: 03/01/2018 Date Data Arrived at EDR: 03/05/2018 Date Made Active in Reports: 03/15/2018

Number of Days to Update: 10

Source: Amador County Environmental Health

Telephone: 209-223-6439 Last EDR Contact: 02/28/2018

Next Scheduled EDR Contact: 06/18/2018 Data Release Frequency: Varies

BUTTE COUNTY:

CUPA Facility Listing Cupa facility list.

Date of Government Version: 04/21/2017 Date Data Arrived at EDR: 04/25/2017 Date Made Active in Reports: 08/09/2017

Number of Days to Update: 106

Source: Public Health Department Telephone: 530-538-7149 Last EDR Contact: 04/05/2018

Next Scheduled EDR Contact: 07/23/2018

Data Release Frequency: No Update Planned

CALVERAS COUNTY:

CUPA Facility Listing
Cupa Facility Listing

Date of Government Version: 01/25/2018 Date Data Arrived at EDR: 01/26/2018 Date Made Active in Reports: 03/14/2018

Number of Days to Update: 47

Source: Calveras County Environmental Health

Telephone: 209-754-6399 Last EDR Contact: 03/26/2018

Next Scheduled EDR Contact: 07/09/2018
Data Release Frequency: Quarterly

COLUSA COUNTY:

CUPA Facility List

Cupa facility list.

Date of Government Version: 02/26/2018 Date Data Arrived at EDR: 03/01/2018 Date Made Active in Reports: 03/15/2018

Number of Days to Update: 14

Source: Health & Human Services Telephone: 530-458-0396 Last EDR Contact: 02/14/2018

Next Scheduled EDR Contact: 05/21/2018
Data Release Frequency: Semi-Annually

CONTRA COSTA COUNTY:

Site List

List includes sites from the underground tank, hazardous waste generator and business plan/2185 programs.

Date of Government Version: 02/22/2018 Date Data Arrived at EDR: 02/27/2018 Date Made Active in Reports: 04/16/2018

Number of Days to Update: 48

Source: Contra Costa Health Services Department

Telephone: 925-646-2286 Last EDR Contact: 01/29/2018

Next Scheduled EDR Contact: 05/14/2018 Data Release Frequency: Semi-Annually

DEL NORTE COUNTY:

CUPA Facility List Cupa Facility list

> Date of Government Version: 01/05/2018 Date Data Arrived at EDR: 02/02/2018 Date Made Active in Reports: 03/14/2018

Number of Days to Update: 40

Source: Del Norte County Environmental Health Division

Telephone: 707-465-0426 Last EDR Contact: 04/25/2018

Next Scheduled EDR Contact: 08/13/2018

Data Release Frequency: Varies

EL DORADO COUNTY:

CUPA Facility List
CUPA facility list.

Date of Government Version: 03/05/2018 Date Data Arrived at EDR: 03/08/2018 Date Made Active in Reports: 04/16/2018

Number of Days to Update: 39

Source: El Dorado County Environmental Management Department

Telephone: 530-621-6623 Last EDR Contact: 01/29/2018

Next Scheduled EDR Contact: 05/14/2018 Data Release Frequency: Varies

FRESNO COUNTY:

CUPA Resources List

Certified Unified Program Agency. CUPA's are respons ble for implementing a unified hazardous materials and hazardous waste management regulatory program. The agency provides oversight of businesses that deal with hazardous materials, operate underground storage tanks or aboveground storage tanks.

Date of Government Version: 03/01/2018 Date Data Arrived at EDR: 03/05/2018 Date Made Active in Reports: 03/14/2018

Number of Days to Update: 9

Source: Dept. of Community Health Telephone: 559-445-3271 Last EDR Contact: 03/06/2018

Next Scheduled EDR Contact: 07/16/2018 Data Release Frequency: Semi-Annually

GLENN COUNTY:

CUPA Facility List Cupa facility list

> Date of Government Version: 01/22/2018 Date Data Arrived at EDR: 01/24/2018 Date Made Active in Reports: 03/14/2018

Number of Days to Update: 49

Source: Glenn County Air Pollution Control District

Telephone: 830-934-6500 Last EDR Contact: 04/18/2018

Next Scheduled EDR Contact: 08/06/2018 Data Release Frequency: Varies

HUMBOLDT COUNTY:

CUPA Facility List CUPA facility list.

> Date of Government Version: 08/03/2017 Date Data Arrived at EDR: 08/08/2017 Date Made Active in Reports: 10/16/2017

Number of Days to Update: 69

Source: Humboldt County Environmental Health

Telephone: N/A

Last EDR Contact: 02/05/2018

Next Scheduled EDR Contact: 06/04/2018 Data Release Frequency: Semi-Annually

IMPERIAL COUNTY:

CUPA Facility List

Cupa facility list.

Date of Government Version: 01/22/2018 Date Data Arrived at EDR: 01/26/2018 Date Made Active in Reports: 03/14/2018

Number of Days to Update: 47

Source: San Diego Border Field Office Telephone: 760-339-2777 Last EDR Contact: 04/18/2018

Next Scheduled EDR Contact: 08/06/2018 Data Release Frequency: Varies

INYO COUNTY:

CUPA Facility List

Cupa facility list.

Date of Government Version: 06/08/2017 Date Data Arrived at EDR: 06/09/2017 Date Made Active in Reports: 08/04/2017

Number of Days to Update: 56

Source: Inyo County Environmental Health Services

Telephone: 760-878-0238 Last EDR Contact: 03/28/2018

Next Scheduled EDR Contact: 06/04/2018

Data Release Frequency: Varies

KERN COUNTY:

Underground Storage Tank Sites & Tank Listing Kern County Sites and Tanks Listing.

Date of Government Version: 02/02/2018 Date Data Arrived at EDR: 02/02/2018 Date Made Active in Reports: 03/28/2018

Number of Days to Update: 54

Source: Kern County Environment Health Services Department

Telephone: 661-862-8700 Last EDR Contact: 02/01/2018

Next Scheduled EDR Contact: 05/21/2018 Data Release Frequency: Quarterly

KINGS COUNTY:

CUPA Facility List

A listing of sites included in the county's Certified Unified Program Agency database. California's Secretary for Environmental Protection established the unified hazardous materials and hazardous waste regulatory program as required by chapter 6.11 of the California Health and Safety Code. The Unified Program consolidates the administration, permits, inspections, and enforcement activities.

Date of Government Version: 11/14/2017 Date Data Arrived at EDR: 11/17/2017 Date Made Active in Reports: 12/15/2017

Number of Days to Update: 28

Source: Kings County Department of Public Health

Telephone: 559-584-1411 Last EDR Contact: 03/14/2018

Next Scheduled EDR Contact: 06/04/2018
Data Release Frequency: Varies

LAKE COUNTY:

CUPA Facility List Cupa facility list

> Date of Government Version: 02/06/2018 Date Data Arrived at EDR: 02/09/2018 Date Made Active in Reports: 03/14/2018

Number of Days to Update: 33

Source: Lake County Environmental Health

Telephone: 707-263-1164 Last EDR Contact: 04/16/2018

Next Scheduled EDR Contact: 07/30/2018 Data Release Frequency: Varies

LASSEN COUNTY:

CUPA Facility List Cupa facility list

> Date of Government Version: 01/22/2018 Date Data Arrived at EDR: 01/24/2018 Date Made Active in Reports: 03/14/2018

Number of Days to Update: 49

Source: Lassen County Environmental Health

Telephone: 530-251-8528 Last EDR Contact: 04/18/2018

Next Scheduled EDR Contact: 08/06/2018

Data Release Frequency: Varies

LOS ANGELES COUNTY:

San Gabriel Valley Areas of Concern

San Gabriel Valley areas where VOC contamination is at or above the MCL as designated by region 9 EPA office.

Date of Government Version: 03/30/2009 Date Data Arrived at EDR: 03/31/2009 Date Made Active in Reports: 10/23/2009

Number of Days to Update: 206

Source: EPA Region 9 Telephone: 415-972-3178 Last EDR Contact: 03/14/2018

Next Scheduled EDR Contact: 07/02/2018
Data Release Frequency: No Update Planned

HMS: Street Number List

Industrial Waste and Underground Storage Tank Sites.

Date of Government Version: 01/16/2018 Date Data Arrived at EDR: 01/23/2018 Date Made Active in Reports: 03/20/2018

Number of Days to Update: 56

Source: Department of Public Works

Telephone: 626-458-3517 Last EDR Contact: 04/05/2018

Next Scheduled EDR Contact: 07/23/2018 Data Release Frequency: Semi-Annually

List of Solid Waste Facilities

Solid Waste Facilities in Los Angeles County.

Date of Government Version: 01/16/2018 Date Data Arrived at EDR: 01/16/2018 Date Made Active in Reports: 02/14/2018

Number of Days to Update: 29

Source: La County Department of Public Works

Telephone: 818-458-5185 Last EDR Contact: 04/17/2018

Next Scheduled EDR Contact: 07/30/2018 Data Release Frequency: Varies

City of Los Angeles Landfills

Landfills owned and maintained by the City of Los Angeles.

Date of Government Version: 01/01/2017 Date Data Arrived at EDR: 04/21/2017 Date Made Active in Reports: 10/09/2017

Number of Days to Update: 171

Source: Engineering & Construction Division

Telephone: 213-473-7869 Last EDR Contact: 04/11/2018

Next Scheduled EDR Contact: 07/30/2018
Data Release Frequency: Varies

Site Mitigation List

Industrial sites that have had some sort of spill or complaint.

Date of Government Version: 01/01/2018 Date Data Arrived at EDR: 01/17/2018 Date Made Active in Reports: 02/14/2018

Number of Days to Update: 28

Source: Community Health Services Telephone: 323-890-7806 Last EDR Contact: 04/17/2018

Next Scheduled EDR Contact: 07/30/2018 Data Release Frequency: Annually

City of El Segundo Underground Storage Tank

Underground storage tank sites located in El Segundo city.

Date of Government Version: 01/21/2017 Date Data Arrived at EDR: 04/19/2017 Date Made Active in Reports: 05/10/2017

Number of Days to Update: 21

Source: City of El Segundo Fire Department

Telephone: 310-524-2236 Last EDR Contact: 04/11/2018

Next Scheduled EDR Contact: 07/30/2018 Data Release Frequency: Semi-Annually

City of Long Beach Underground Storage Tank

Underground storage tank sites located in the city of Long Beach.

Date of Government Version: 03/09/2017 Date Data Arrived at EDR: 03/10/2017 Date Made Active in Reports: 05/03/2017

Number of Days to Update: 54

Source: City of Long Beach Fire Department

Telephone: 562-570-2563 Last EDR Contact: 04/18/2018

Next Scheduled EDR Contact: 08/06/2018 Data Release Frequency: Annually

City of Torrance Underground Storage Tank

Underground storage tank sites located in the city of Torrance.

Date of Government Version: 01/04/2018 Date Data Arrived at EDR: 01/05/2018 Date Made Active in Reports: 01/18/2018

Number of Days to Update: 13

Source: City of Torrance Fire Department

Telephone: 310-618-2973 Last EDR Contact: 04/05/2018

Next Scheduled EDR Contact: 07/23/2018 Data Release Frequency: Semi-Annually

MADERA COUNTY:

CUPA Facility List

A listing of sites included in the county's Certified Unified Program Agency database. California's Secretary for Environmental Protection established the unified hazardous materials and hazardous waste regulatory program as required by chapter 6.11 of the California Health and Safety Code. The Unified Program consolidates the administration, permits, inspections, and enforcement activities.

Date of Government Version: 02/21/2018 Date Data Arrived at EDR: 02/22/2018 Date Made Active in Reports: 04/03/2018

Number of Days to Update: 40

Source: Madera County Environmental Health

Telephone: 559-675-7823 Last EDR Contact: 02/14/2018

Next Scheduled EDR Contact: 06/04/2018 Data Release Frequency: Varies

MARIN COUNTY:

Underground Storage Tank Sites

Currently permitted USTs in Marin County.

Date of Government Version: 01/02/2018 Date Data Arrived at EDR: 01/05/2018 Date Made Active in Reports: 01/17/2018

Number of Days to Update: 12

Source: Public Works Department Waste Management

Telephone: 415-473-6647 Last EDR Contact: 03/29/2018

Next Scheduled EDR Contact: 07/16/2018 Data Release Frequency: Semi-Annually

MERCED COUNTY:

CUPA Facility List CUPA facility list.

> Date of Government Version: 01/11/2018 Date Data Arrived at EDR: 01/12/2018 Date Made Active in Reports: 02/08/2018

Number of Days to Update: 27

Source: Merced County Environmental Health

Telephone: 209-381-1094 Last EDR Contact: 02/14/2018

Next Scheduled EDR Contact: 06/04/2018 Data Release Frequency: Varies

MONO COUNTY:

CUPA Facility List CUPA Facility List

> Date of Government Version: 02/22/2018 Date Data Arrived at EDR: 02/27/2018 Date Made Active in Reports: 03/14/2018

Number of Days to Update: 15

Source: Mono County Health Department

Telephone: 760-932-5580 Last EDR Contact: 02/22/2018

Next Scheduled EDR Contact: 06/11/2018 Data Release Frequency: Varies

MONTEREY COUNTY:

CUPA Facility Listing

CUPA Program listing from the Environmental Health Division.

Date of Government Version: 03/27/2018 Date Data Arrived at EDR: 03/29/2018 Date Made Active in Reports: 04/16/2018

Number of Days to Update: 18

Source: Monterey County Health Department

Telephone: 831-796-1297 Last EDR Contact: 02/20/2018

Next Scheduled EDR Contact: 06/04/2018 Data Release Frequency: Varies

NAPA COUNTY:

Sites With Reported Contamination

A listing of leaking underground storage tank sites located in Napa county.

Date of Government Version: 01/09/2017 Date Data Arrived at EDR: 01/11/2017 Date Made Active in Reports: 03/02/2017

Number of Days to Update: 50

Source: Napa County Department of Environmental Management

Telephone: 707-253-4269 Last EDR Contact: 02/22/2018

Next Scheduled EDR Contact: 06/11/2018 Data Release Frequency: No Update Planned

Closed and Operating Underground Storage Tank Sites

Underground storage tank sites located in Napa county.

Date of Government Version: 02/22/2018 Date Data Arrived at EDR: 02/27/2018 Date Made Active in Reports: 03/29/2018

Number of Days to Update: 30

Source: Napa County Department of Environmental Management

Telephone: 707-253-4269 Last EDR Contact: 02/22/2018

Next Scheduled EDR Contact: 06/11/2018 Data Release Frequency: No Update Planned

NEVADA COUNTY:

CUPA Facility List

CUPA facility list.

Date of Government Version: 01/31/2018 Date Data Arrived at EDR: 02/01/2018 Date Made Active in Reports: 03/14/2018

Number of Days to Update: 41

Source: Community Development Agency

Telephone: 530-265-1467 Last EDR Contact: 04/25/2018

Next Scheduled EDR Contact: 08/13/2018 Data Release Frequency: Varies

ORANGE COUNTY:

List of Industrial Site Cleanups

Petroleum and non-petroleum spills.

Date of Government Version: 02/05/2018 Date Data Arrived at EDR: 02/13/2018 Date Made Active in Reports: 04/03/2018

Number of Days to Update: 49

Source: Health Care Agency Telephone: 714-834-3446 Last EDR Contact: 02/05/2018

Next Scheduled EDR Contact: 05/21/2018 Data Release Frequency: Annually

List of Underground Storage Tank Cleanups

Orange County Underground Storage Tank Cleanups (LUST).

Date of Government Version: 02/05/2018 Date Data Arrived at EDR: 02/13/2018 Date Made Active in Reports: 03/20/2018

Number of Days to Update: 35

Source: Health Care Agency Telephone: 714-834-3446 Last EDR Contact: 02/05/2018

Next Scheduled EDR Contact: 05/21/2018 Data Release Frequency: Quarterly

List of Underground Storage Tank Facilities

Orange County Underground Storage Tank Facilities (UST).

Date of Government Version: 01/02/2018 Date Data Arrived at EDR: 02/07/2018 Date Made Active in Reports: 03/28/2018

Number of Days to Update: 49

Source: Health Care Agency Telephone: 714-834-3446 Last EDR Contact: 02/07/2018

Next Scheduled EDR Contact: 05/21/2018 Data Release Frequency: Quarterly

PLACER COUNTY:

Master List of Facilities

List includes aboveground tanks, underground tanks and cleanup sites.

Date of Government Version: 12/08/2017 Date Data Arrived at EDR: 12/12/2017 Date Made Active in Reports: 01/31/2018

Number of Days to Update: 50

Source: Placer County Health and Human Services

Telephone: 530-745-2363 Last EDR Contact: 03/15/2018

Next Scheduled EDR Contact: 06/18/2018 Data Release Frequency: Semi-Annually

PLUMAS COUNTY:

CUPA Facility List

Plumas County CUPA Program facilities.

Date of Government Version: 01/22/2018 Date Data Arrived at EDR: 01/24/2018 Date Made Active in Reports: 03/15/2018

Number of Days to Update: 50

Source: Plumas County Environmental Health

Telephone: 530-283-6355 Last EDR Contact: 04/18/2018

Next Scheduled EDR Contact: 08/06/2018

Data Release Frequency: Varies

RIVERSIDE COUNTY:

Listing of Underground Tank Cleanup Sites

Riverside County Underground Storage Tank Cleanup Sites (LUST).

Date of Government Version: 01/18/2018 Date Data Arrived at EDR: 01/23/2018 Date Made Active in Reports: 03/20/2018

Number of Days to Update: 56

Source: Department of Environmental Health

Telephone: 951-358-5055 Last EDR Contact: 03/19/2018

Next Scheduled EDR Contact: 07/02/2018 Data Release Frequency: Quarterly

Underground Storage Tank Tank List

Underground storage tank sites located in Riverside county.

Date of Government Version: 01/18/2018 Date Data Arrived at EDR: 01/23/2018 Date Made Active in Reports: 03/28/2018

Number of Days to Update: 64

Source: Department of Environmental Health

Telephone: 951-358-5055 Last EDR Contact: 03/19/2018

Next Scheduled EDR Contact: 07/02/2018 Data Release Frequency: Quarterly

SACRAMENTO COUNTY:

Toxic Site Clean-Up List

List of sites where unauthorized releases of potentially hazardous materials have occurred.

Date of Government Version: 11/02/2017 Date Data Arrived at EDR: 01/03/2018 Date Made Active in Reports: 02/05/2018

Number of Days to Update: 33

Source: Sacramento County Environmental Management

Telephone: 916-875-8406 Last EDR Contact: 04/04/2018

Next Scheduled EDR Contact: 07/16/2018 Data Release Frequency: Quarterly

Master Hazardous Materials Facility List

Any business that has hazardous materials on site - hazardous material storage sites, underground storage tanks, waste generators.

Date of Government Version: 11/02/2017 Date Data Arrived at EDR: 01/03/2018 Date Made Active in Reports: 02/14/2018

Number of Days to Update: 42

Source: Sacramento County Environmental Management

Telephone: 916-875-8406 Last EDR Contact: 04/04/2018

Next Scheduled EDR Contact: 07/16/2018
Data Release Frequency: Quarterly

SAN BENITO COUNTY:

CUPA Facility List Cupa facility list

> Date of Government Version: 11/01/2017 Date Data Arrived at EDR: 11/03/2017 Date Made Active in Reports: 11/17/2017

Number of Days to Update: 14

Source: San Benito County Environmental Health

Telephone: N/A

Last EDR Contact: 02/15/2018

Next Scheduled EDR Contact: 05/21/2018

Data Release Frequency: Varies

SAN BERNARDINO COUNTY:

Hazardous Material Permits

This listing includes underground storage tanks, medical waste handlers/generators, hazardous materials handlers, hazardous waste generators, and waste oil generators/handlers.

Date of Government Version: 11/30/2017 Date Data Arrived at EDR: 12/01/2017 Date Made Active in Reports: 01/16/2018

Number of Days to Update: 46

Source: San Bernardino County Fire Department Hazardous Materials Division

Telephone: 909-387-3041 Last EDR Contact: 04/06/2018

Next Scheduled EDR Contact: 05/21/2018 Data Release Frequency: Quarterly

SAN DIEGO COUNTY:

Hazardous Materials Management Division Database

The database includes: HE58 - This report contains the business name, site address, business phone number, establishment 'H' permit number, type of permit, and the business status. HE17 - In addition to providing the same information provided in the HE58 listing, HE17 provides inspection dates, violations received by the establishment, hazardous waste generated, the quantity, method of storage, treatment/disposal of waste and the hauler, and information on underground storage tanks. Unauthorized Release List - Includes a summary of environmental contamination cases in San Diego County (underground tank cases, non-tank cases, groundwater contamination, and soil contamination are included.)

Date of Government Version: 03/05/2018 Date Data Arrived at EDR: 03/07/2018 Date Made Active in Reports: 04/16/2018

Number of Days to Update: 40

Source: Hazardous Materials Management Division

Telephone: 619-338-2268 Last EDR Contact: 03/07/2018

Next Scheduled EDR Contact: 06/18/2018 Data Release Frequency: Quarterly

Solid Waste Facilities

San Diego County Solid Waste Facilities.

Date of Government Version: 10/31/2015 Date Data Arrived at EDR: 11/07/2015 Date Made Active in Reports: 01/04/2016

Number of Days to Update: 58

Source: Department of Health Services

Telephone: 619-338-2209 Last EDR Contact: 04/18/2018

Next Scheduled EDR Contact: 08/06/2018 Data Release Frequency: Varies

Environmental Case Listing

The listing contains all underground tank release cases and projects pertaining to properties contaminated with hazardous substances that are actively under review by the Site Assessment and Mitigation Program.

Date of Government Version: 03/23/2010 Date Data Arrived at EDR: 06/15/2010 Date Made Active in Reports: 07/09/2010

Number of Days to Update: 24

Source: San Diego County Department of Environmental Health

Telephone: 619-338-2371 Last EDR Contact: 02/28/2018

Next Scheduled EDR Contact: 06/18/2018

Data Release Frequency: No Update Planned

SAN FRANCISCO COUNTY:

Local Oversite Facilities

A listing of leaking underground storage tank sites located in San Francisco county.

Date of Government Version: 09/19/2008 Date Data Arrived at EDR: 09/19/2008 Date Made Active in Reports: 09/29/2008

Number of Days to Update: 10

Source: Department Of Public Health San Francisco County

Telephone: 415-252-3920 Last EDR Contact: 02/01/2018

Next Scheduled EDR Contact: 05/21/2018 Data Release Frequency: Quarterly

Underground Storage Tank Information

Underground storage tank sites located in San Francisco county.

Date of Government Version: 11/02/2017 Date Data Arrived at EDR: 11/07/2017 Date Made Active in Reports: 12/19/2017

Number of Days to Update: 42

Source: Department of Public Health Telephone: 415-252-3920 Last EDR Contact: 04/02/2018

Next Scheduled EDR Contact: 05/21/2018
Data Release Frequency: Quarterly

SAN JOAQUIN COUNTY:

San Joaquin Co. UST

A listing of underground storage tank locations in San Joaquin county.

Date of Government Version: 12/20/2017 Date Data Arrived at EDR: 12/21/2017 Date Made Active in Reports: 02/01/2018

Number of Days to Update: 42

Source: Environmental Health Department

Telephone: N/A

Last EDR Contact: 03/14/2018

Next Scheduled EDR Contact: 07/02/2018 Data Release Frequency: Semi-Annually

SAN LUIS OBISPO COUNTY:

CUPA Facility List

Cupa Facility List.

Date of Government Version: 11/16/2017 Date Data Arrived at EDR: 11/17/2017 Date Made Active in Reports: 12/18/2017

Number of Days to Update: 31

Source: San Luis Obispo County Public Health Department

Telephone: 805-781-5596 Last EDR Contact: 02/15/2018

Next Scheduled EDR Contact: 06/04/2018 Data Release Frequency: Varies

SAN MATEO COUNTY:

Business Inventory

List includes Hazardous Materials Business Plan, hazardous waste generators, and underground storage tanks.

Date of Government Version: 12/12/2017 Date Data Arrived at EDR: 12/14/2017 Date Made Active in Reports: 01/11/2018

Number of Days to Update: 28

Source: San Mateo County Environmental Health Services Division

Telephone: 650-363-1921 Last EDR Contact: 03/07/2018

Next Scheduled EDR Contact: 06/25/2018 Data Release Frequency: Annually

Fuel Leak List

A listing of leaking underground storage tank sites located in San Mateo county.

Date of Government Version: 01/22/2018 Date Data Arrived at EDR: 01/23/2018 Date Made Active in Reports: 04/11/2018

Number of Days to Update: 78

Source: San Mateo County Environmental Health Services Division

Telephone: 650-363-1921 Last EDR Contact: 03/07/2018

Next Scheduled EDR Contact: 06/25/2018 Data Release Frequency: Semi-Annually

SANTA BARBARA COUNTY:

CUPA Facility Listing

CUPA Program Listing from the Environmental Health Services division.

Date of Government Version: 09/08/2011 Date Data Arrived at EDR: 09/09/2011 Date Made Active in Reports: 10/07/2011

Number of Days to Update: 28

Source: Santa Barbara County Public Health Department

Telephone: 805-686-8167 Last EDR Contact: 02/15/2018

Next Scheduled EDR Contact: 06/04/2018 Data Release Frequency: Varies

SANTA CLARA COUNTY:

Cupa Facility List

Cupa facility list

Date of Government Version: 02/20/2018 Date Data Arrived at EDR: 02/20/2018 Date Made Active in Reports: 03/19/2018

Number of Days to Update: 27

Source: Department of Environmental Health

Telephone: 408-918-1973 Last EDR Contact: 02/15/2018

Next Scheduled EDR Contact: 06/04/2018 Data Release Frequency: Varies

HIST LUST - Fuel Leak Site Activity Report

A listing of open and closed leaking underground storage tanks. This listing is no longer updated by the county. Leaking underground storage tanks are now handled by the Department of Environmental Health.

Date of Government Version: 03/29/2005 Date Data Arrived at EDR: 03/30/2005 Date Made Active in Reports: 04/21/2005

Number of Days to Update: 22

Source: Santa Clara Valley Water District

Telephone: 408-265-2600 Last EDR Contact: 03/23/2009

Next Scheduled EDR Contact: 06/22/2009 Data Release Frequency: No Update Planned

LOP Listing

A listing of leaking underground storage tanks located in Santa Clara county.

Date of Government Version: 03/03/2014 Date Data Arrived at EDR: 03/05/2014 Date Made Active in Reports: 03/18/2014

Number of Days to Update: 13

Source: Department of Environmental Health

Telephone: 408-918-3417 Last EDR Contact: 02/22/2018

Next Scheduled EDR Contact: 06/11/2018 Data Release Frequency: Annually

Hazardous Material Facilities

Hazardous material facilities, including underground storage tank sites.

Date of Government Version: 02/04/2018 Date Data Arrived at EDR: 02/06/2018 Date Made Active in Reports: 03/20/2018

Number of Days to Update: 42

Source: City of San Jose Fire Department

Telephone: 408-535-7694 Last EDR Contact: 02/01/2018

Next Scheduled EDR Contact: 05/21/2018 Data Release Frequency: Annually

SANTA CRUZ COUNTY:

CUPA Facility List

CUPA facility listing.

Date of Government Version: 01/21/2017 Date Data Arrived at EDR: 02/22/2017 Date Made Active in Reports: 05/23/2017

Number of Days to Update: 90

Source: Santa Cruz County Environmental Health

Telephone: 831-464-2761 Last EDR Contact: 02/15/2018

Next Scheduled EDR Contact: 06/04/2018

Data Release Frequency: Varies

SHASTA COUNTY:

CUPA Facility List

Cupa Facility List.

Date of Government Version: 06/15/2017 Date Data Arrived at EDR: 06/19/2017 Date Made Active in Reports: 08/09/2017

Number of Days to Update: 51

Source: Shasta County Department of Resource Management

Telephone: 530-225-5789 Last EDR Contact: 02/15/2018

Next Scheduled EDR Contact: 06/04/2018

Data Release Frequency: Varies

SOLANO COUNTY:

Leaking Underground Storage Tanks

A listing of leaking underground storage tank sites located in Solano county.

Date of Government Version: 12/14/2017 Date Data Arrived at EDR: 12/15/2017 Date Made Active in Reports: 01/12/2018

Number of Days to Update: 28

Source: Solano County Department of Environmental Management

Telephone: 707-784-6770 Last EDR Contact: 02/28/2018

Next Scheduled EDR Contact: 06/18/2018 Data Release Frequency: Quarterly

Underground Storage Tanks

Underground storage tank sites located in Solano county.

Date of Government Version: 03/08/2018 Date Data Arrived at EDR: 03/13/2018 Date Made Active in Reports: 03/29/2018

Number of Days to Update: 16

Source: Solano County Department of Environmental Management

Telephone: 707-784-6770 Last EDR Contact: 02/28/2018

Next Scheduled EDR Contact: 06/18/2018 Data Release Frequency: Quarterly

SONOMA COUNTY:

Cupa Facility List Cupa Facility list

Date of Government Version: 03/01/2018 Date Data Arrived at EDR: 03/27/2018 Date Made Active in Reports: 04/16/2018

Number of Days to Update: 20

Source: County of Sonoma Fire & Emergency Services Department

Telephone: 707-565-1174 Last EDR Contact: 03/22/2018

Next Scheduled EDR Contact: 07/09/2018
Data Release Frequency: Varies

Leaking Underground Storage Tank Sites

A listing of leaking underground storage tank sites located in Sonoma county.

Date of Government Version: 01/04/2018 Date Data Arrived at EDR: 01/09/2018 Date Made Active in Reports: 02/06/2018

Number of Days to Update: 28

Source: Department of Health Services

Telephone: 707-565-6565 Last EDR Contact: 03/22/2018

Next Scheduled EDR Contact: 07/09/2018
Data Release Frequency: Quarterly

STANISLAUS COUNTY:

CUPA Facility List Cupa facility list

> Date of Government Version: 02/06/2018 Date Data Arrived at EDR: 02/07/2018 Date Made Active in Reports: 03/16/2018

Number of Days to Update: 37

Source: Stanislaus County Department of Ennvironmental Protection

Telephone: 209-525-6751 Last EDR Contact: 04/16/2018

Next Scheduled EDR Contact: 07/30/2018

Data Release Frequency: Varies

SUTTER COUNTY:

Underground Storage Tanks

Underground storage tank sites located in Sutter county.

Date of Government Version: 01/08/2018 Date Data Arrived at EDR: 03/01/2018 Date Made Active in Reports: 03/30/2018

Number of Days to Update: 29

Source: Sutter County Department of Agriculture

Telephone: 530-822-7500 Last EDR Contact: 02/28/2018

Next Scheduled EDR Contact: 06/18/2018 Data Release Frequency: Semi-Annually

TEHAMA COUNTY:

CUPA Facility List
Cupa facilities

Date of Government Version: 01/26/2018 Date Data Arrived at EDR: 02/02/2018 Date Made Active in Reports: 03/21/2018

Number of Days to Update: 47

Source: Tehama County Department of Environmental Health

Telephone: 530-527-8020 Last EDR Contact: 02/01/2018

Next Scheduled EDR Contact: 05/21/2018 Data Release Frequency: Varies

TRINITY COUNTY:

CUPA Facility List Cupa facility list

> Date of Government Version: 01/22/2018 Date Data Arrived at EDR: 01/25/2018 Date Made Active in Reports: 03/19/2018

Number of Days to Update: 53

Source: Department of Toxic Substances Control

Telephone: 760-352-0381 Last EDR Contact: 04/18/2018

Next Scheduled EDR Contact: 08/06/2018

Data Release Frequency: Varies

TULARE COUNTY:

CUPA Facility List

Cupa program facilities

Date of Government Version: 03/19/2018 Date Data Arrived at EDR: 03/22/2018 Date Made Active in Reports: 04/17/2018

Number of Days to Update: 26

Source: Tulare County Environmental Health Services Division

Telephone: 559-624-7400 Last EDR Contact: 03/06/2018

Next Scheduled EDR Contact: 05/21/2018

Data Release Frequency: Varies

TUOLUMNE COUNTY:

CUPA Facility List Cupa facility list

> Date of Government Version: 01/22/2018 Date Data Arrived at EDR: 01/25/2018 Date Made Active in Reports: 03/16/2018

Number of Days to Update: 50

Source: Divison of Environmental Health

Telephone: 209-533-5633 Last EDR Contact: 04/18/2018

Next Scheduled EDR Contact: 08/06/2018 Data Release Frequency: Varies

VENTURA COUNTY:

Business Plan, Hazardous Waste Producers, and Operating Underground Tanks

The BWT list indicates by site address whether the Environmental Health Division has Business Plan (B), Waste Producer (W), and/or Underground Tank (T) information.

Date of Government Version: 12/26/2017 Date Data Arrived at EDR: 01/25/2018 Date Made Active in Reports: 03/14/2018

Number of Days to Update: 48

Source: Ventura County Environmental Health Division

Telephone: 805-654-2813 Last EDR Contact: 04/23/2018

Next Scheduled EDR Contact: 08/06/2018 Data Release Frequency: Quarterly

Inventory of Illegal Abandoned and Inactive Sites

Ventura County Inventory of Closed, Illegal Abandoned, and Inactive Sites.

Date of Government Version: 12/01/2011 Date Data Arrived at EDR: 12/01/2011 Date Made Active in Reports: 01/19/2012

Number of Days to Update: 49

Source: Environmental Health Division

Telephone: 805-654-2813 Last EDR Contact: 03/29/2018

Next Scheduled EDR Contact: 07/16/2018 Data Release Frequency: Annually

Listing of Underground Tank Cleanup Sites

Ventura County Underground Storage Tank Cleanup Sites (LUST).

Date of Government Version: 05/29/2008 Date Data Arrived at EDR: 06/24/2008 Date Made Active in Reports: 07/31/2008

Number of Days to Update: 37

Source: Environmental Health Division

Telephone: 805-654-2813 Last EDR Contact: 02/08/2018

Next Scheduled EDR Contact: 05/28/2018
Data Release Frequency: Quarterly

Medical Waste Program List

To protect public health and safety and the environment from potential exposure to disease causing agents, the Environmental Health Division Medical Waste Program regulates the generation, handling, storage, treatment and disposal of medical waste throughout the County.

Date of Government Version: 12/26/2017 Date Data Arrived at EDR: 01/25/2018 Date Made Active in Reports: 03/20/2018

Number of Days to Update: 54

Source: Ventura County Resource Management Agency

Telephone: 805-654-2813 Last EDR Contact: 04/23/2018

Next Scheduled EDR Contact: 08/06/2018 Data Release Frequency: Quarterly

Underground Tank Closed Sites List

Ventura County Operating Underground Storage Tank Sites (UST)/Underground Tank Closed Sites List.

Date of Government Version: 02/28/2018 Date Data Arrived at EDR: 03/14/2018 Date Made Active in Reports: 03/30/2018

Number of Days to Update: 16

Source: Environmental Health Division

Telephone: 805-654-2813 Last EDR Contact: 03/14/2018

Next Scheduled EDR Contact: 06/25/2018 Data Release Frequency: Quarterly

YOLO COUNTY:

Underground Storage Tank Comprehensive Facility Report Underground storage tank sites located in Yolo county.

Date of Government Version: 01/02/2018 Date Data Arrived at EDR: 01/09/2018 Date Made Active in Reports: 01/19/2018

Number of Days to Update: 10

Source: Yolo County Department of Health

Telephone: 530-666-8646 Last EDR Contact: 03/29/2018

Next Scheduled EDR Contact: 07/16/2018 Data Release Frequency: Annually

YUBA COUNTY:

CUPA Facility List

CUPA facility listing for Yuba County.

Date of Government Version: 02/01/2018 Date Data Arrived at EDR: 02/02/2018 Date Made Active in Reports: 03/21/2018

Number of Days to Update: 47

Source: Yuba County Environmental Health Department

Telephone: 530-749-7523 Last EDR Contact: 04/25/2018

Next Scheduled EDR Contact: 08/13/2018

Data Release Frequency: Varies

OTHER DATABASE(S)

Depending on the geographic area covered by this report, the data provided in these specialty databases may or may not be complete. For example, the existence of wetlands information data in a specific report does not mean that all wetlands in the area covered by the report are included. Moreover, the absence of any reported wetlands information does not necessarily mean that wetlands do not exist in the area covered by the report.

CT MANIFEST: Hazardous Waste Manifest Data

Facility and manifest data. Manifest is a document that lists and tracks hazardous waste from the generator through transporters to a tsd facility.

Date of Government Version: 01/03/2018 Date Data Arrived at EDR: 02/14/2018 Date Made Active in Reports: 03/22/2018

Number of Days to Update: 36

Source: Department of Energy & Environmental Protection

Telephone: 860-424-3375 Last EDR Contact: 02/14/2018

Next Scheduled EDR Contact: 05/28/2018

Data Release Frequency: No Update Planned

NJ MANIFEST: Manifest Information

Hazardous waste manifest information.

Date of Government Version: 12/31/2016 Date Data Arrived at EDR: 04/11/2017 Date Made Active in Reports: 07/27/2017

Number of Days to Update: 107

Source: Department of Environmental Protection

Telephone: N/A

Last EDR Contact: 04/23/2018

Next Scheduled EDR Contact: 07/23/2018 Data Release Frequency: Annually

NY MANIFEST: Facility and Manifest Data

Manifest is a document that lists and tracks hazardous waste from the generator through transporters to a TSD

acility.

Date of Government Version: 12/31/2017 Date Data Arrived at EDR: 01/31/2018 Date Made Active in Reports: 03/09/2018

Number of Days to Update: 37

Source: Department of Environmental Conservation

Telephone: 518-402-8651 Last EDR Contact: 01/31/2018

Next Scheduled EDR Contact: 05/14/2018 Data Release Frequency: Quarterly

PA MANIFEST: Manifest Information
Hazardous waste manifest information.

Date of Government Version: 12/31/2016 Date Data Arrived at EDR: 07/25/2017 Date Made Active in Reports: 09/25/2017

Number of Days to Update: 62

Source: Department of Environmental Protection

Telephone: 717-783-8990 Last EDR Contact: 04/12/2018

Next Scheduled EDR Contact: 07/30/2018 Data Release Frequency: Annually

RI MANIFEST: Manifest information Hazardous waste manifest information

> Date of Government Version: 12/31/2017 Date Data Arrived at EDR: 02/23/2018 Date Made Active in Reports: 04/09/2018

Number of Days to Update: 45

Source: Department of Environmental Management

Telephone: 401-222-2797 Last EDR Contact: 02/21/2018

Next Scheduled EDR Contact: 06/04/2018 Data Release Frequency: Annually

WI MANIFEST: Manifest Information
Hazardous waste manifest information.

Date of Government Version: 12/31/2016 Date Data Arrived at EDR: 04/13/2017 Date Made Active in Reports: 07/14/2017

Number of Days to Update: 92

Source: Department of Natural Resources

Telephone: N/A

Last EDR Contact: 03/08/2018

Next Scheduled EDR Contact: 06/25/2018 Data Release Frequency: Annually

Oil/Gas Pipelines

Source: PennWell Corporation

Petroleum Bundle (Crude Oil, Refined Products, Petrochemicals, Gas Liquids (LPG/NGL), and Specialty Gases (Miscellaneous)) N = Natural Gas Bundle (Natural Gas, Gas Liquids (LPG/NGL), and Specialty Gases (Miscellaneous)). This map includes information copyrighted by PennWell Corporation. This information is provided on a best effort basis and PennWell Corporation does not guarantee its accuracy nor warrant its fitness for any particular purpose. Such information has been reprinted with the permission of PennWell.

Electric Power Transmission Line Data

Source: PennWell Corporation

This map includes information copyrighted by PennWell Corporation. This information is provided on a best effort basis and PennWell Corporation does not guarantee its accuracy nor warrant its fitness for any particular purpose. Such information has been reprinted with the permission of PennWell.

Sensitive Receptors: There are individuals deemed sensitive receptors due to their fragile immune systems and special sensitivity to environmental discharges. These sensitive receptors typically include the elderly, the sick, and children. While the location of all sensitive receptors cannot be determined, EDR indicates those buildings and facilities - schools, daycares, hospitals, medical centers, and nursing homes - where individuals who are sensitive receptors are likely to be located.

AHA Hospitals:

Source: American Hospital Association, Inc.

Telephone: 312-280-5991

The database includes a listing of hospitals based on the American Hospital Association's annual survey of hospitals.

Medical Centers: Provider of Services Listing

Source: Centers for Medicare & Medicaid Services

Telephone: 410-786-3000

A listing of hospitals with Medicare provider number, produced by Centers of Medicare & Medicaid Services,

a federal agency within the U.S. Department of Health and Human Services.

Nursing Homes

Source: National Institutes of Health

Telephone: 301-594-6248

Information on Medicare and Medicaid certified nursing homes in the United States.

Public Schools

Source: National Center for Education Statistics

Telephone: 202-502-7300

The National Center for Education Statistics' primary database on elementary

and secondary public education in the United States. It is a comprehensive, annual, national statistical database of all public elementary and secondary schools and school districts, which contains data that are comparable across all states.

Private Schools

Source: National Center for Education Statistics

Telephone: 202-502-7300

The National Center for Education Statistics' primary database on private school locations in the United States.

Daycare Centers: Licensed Facilities
Source: Department of Social Services

Telephone: 916-657-4041

Flood Zone Data: This data was obtained from the Federal Emergency Management Agency (FEMA). It depicts 100-year and 500-year flood zones as defined by FEMA. It includes the National Flood Hazard Layer (NFHL) which incorporates Flood Insurance Rate Map (FIRM) data and Q3 data from FEMA in areas not covered by NFHL.

Source: FEMA

Telephone: 877-336-2627

Date of Government Version: 2003, 2015

NWI: National Wetlands Inventory. This data, available in select counties across the country, was obtained by EDR in 2002, 2005 and 2010 from the U.S. Fish and Wildlife Service.

State Wetlands Data: Wetland Inventory Source: Department of Fish & Game

Telephone: 916-445-0411

Current USGS 7.5 Minute Topographic Map Source: U.S. Geological Survey

STREET AND ADDRESS INFORMATION

© 2015 TomTom North America, Inc. All rights reserved. This material is proprietary and the subject of copyright protection and other intellectual property rights owned by or licensed to Tele Atlas North America, Inc. The use of this material is subject to the terms of a license agreement. You will be held liable for any unauthorized copying or disclosure of this material.

GEOCHECK®-PHYSICAL SETTING SOURCE ADDENDUM

TARGET PROPERTY ADDRESS

6364855-ESAI ROSAMOND SWITCHING STATION ROSAMOND, CA 93560

TARGET PROPERTY COORDINATES

Latitude (North): 34.860839 - 34° 51' 39.02" Longitude (West): 118.316333 - 118° 18' 58.80"

Universal Tranverse Mercator: Zone 11 UTM X (Meters): 379673.0 UTM Y (Meters): 3858203.8

Elevation: 2480 ft. above sea level

USGS TOPOGRAPHIC MAP

Target Property Map: 5630793 LITTLE BUTTES, CA

Version Date: 2012

North Map: 5630781 WILLOW SPRINGS, CA

Version Date: 2012

EDR's GeoCheck Physical Setting Source Addendum is provided to assist the environmental professional in forming an opinion about the impact of potential contaminant migration.

Assessment of the impact of contaminant migration generally has two principal investigative components:

- 1. Groundwater flow direction, and
- 2. Groundwater flow velocity.

Groundwater flow direction may be impacted by surface topography, hydrology, hydrogeology, characteristics of the soil, and nearby wells. Groundwater flow velocity is generally impacted by the nature of the geologic strata.

GEOCHECK® - PHYSICAL SETTING SOURCE SUMMARY

GROUNDWATER FLOW DIRECTION INFORMATION

Groundwater flow direction for a particular site is best determined by a qualified environmental professional using site-specific well data. If such data is not reasonably ascertainable, it may be necessary to rely on other sources of information, such as surface topographic information, hydrologic information, hydrogeologic data collected on nearby properties, and regional groundwater flow information (from deep aquifers).

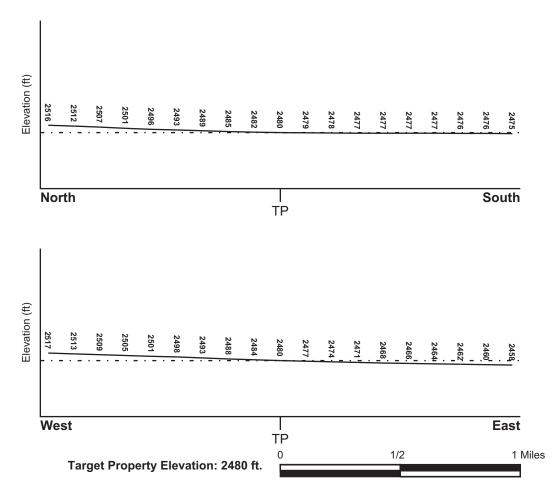
TOPOGRAPHIC INFORMATION

Surface topography may be indicative of the direction of surficial groundwater flow. This information can be used to assist the environmental professional in forming an opinion about the impact of nearby contaminated properties or, should contamination exist on the target property, what downgradient sites might be impacted.

TARGET PROPERTY TOPOGRAPHY

General Topographic Gradient: General ESE

SURROUNDING TOPOGRAPHY: ELEVATION PROFILES



Source: Topography has been determined from the USGS 7.5' Digital Elevation Model and should be evaluated on a relative (not an absolute) basis. Relative elevation information between sites of close proximity should be field verified.

GEOCHECK® - PHYSICAL SETTING SOURCE SUMMARY

HYDROLOGIC INFORMATION

Surface water can act as a hydrologic barrier to groundwater flow. Such hydrologic information can be used to assist the environmental professional in forming an opinion about the impact of nearby contaminated properties or, should contamination exist on the target property, what downgradient sites might be impacted.

Refer to the Physical Setting Source Map following this summary for hydrologic information (major waterways and bodies of water).

FEMA FLOOD ZONE

Flood Plain Panel at Target Property FEMA Source Type

06029C4000E FEMA FIRM Flood data

Additional Panels in search area: FEMA Source Type

06029C3650E FEMA FIRM Flood data

NATIONAL WETLAND INVENTORY

NWI Quad at Target Property Data Coverage

LITTLE BUTTES YES - refer to the Overview Map and Detail Map

HYDROGEOLOGIC INFORMATION

Hydrogeologic information obtained by installation of wells on a specific site can often be an indicator of groundwater flow direction in the immediate area. Such hydrogeologic information can be used to assist the environmental professional in forming an opinion about the impact of nearby contaminated properties or, should contamination exist on the target property, what downgradient sites might be impacted.

Site-Specific Hydrogeological Data*:

Search Radius: 1.25 miles Status: Not found

AQUIFLOW®

Search Radius: 1.000 Mile.

EDR has developed the AQUIFLOW Information System to provide data on the general direction of groundwater flow at specific points. EDR has reviewed reports submitted by environmental professionals to regulatory authorities at select sites and has extracted the date of the report, groundwater flow direction as determined hydrogeologically, and the depth to water table.

LOCATION GENERAL DIRECTION
MAP ID FROM TP GROUNDWATER FLOW
Not Reported

GEOCHECK® - PHYSICAL SETTING SOURCE SUMMARY

GROUNDWATER FLOW VELOCITY INFORMATION

Groundwater flow velocity information for a particular site is best determined by a qualified environmental professional using site specific geologic and soil strata data. If such data are not reasonably ascertainable, it may be necessary to rely on other sources of information, including geologic age identification, rock stratigraphic unit and soil characteristics data collected on nearby properties and regional soil information. In general, contaminant plumes move more quickly through sandy-gravelly types of soils than silty-clayey types of soils.

GEOLOGIC INFORMATION IN GENERAL AREA OF TARGET PROPERTY

Geologic information can be used by the environmental professional in forming an opinion about the relative speed at which contaminant migration may be occurring.

ROCK STRATIGRAPHIC UNIT

GEOLOGIC AGE IDENTIFICATION

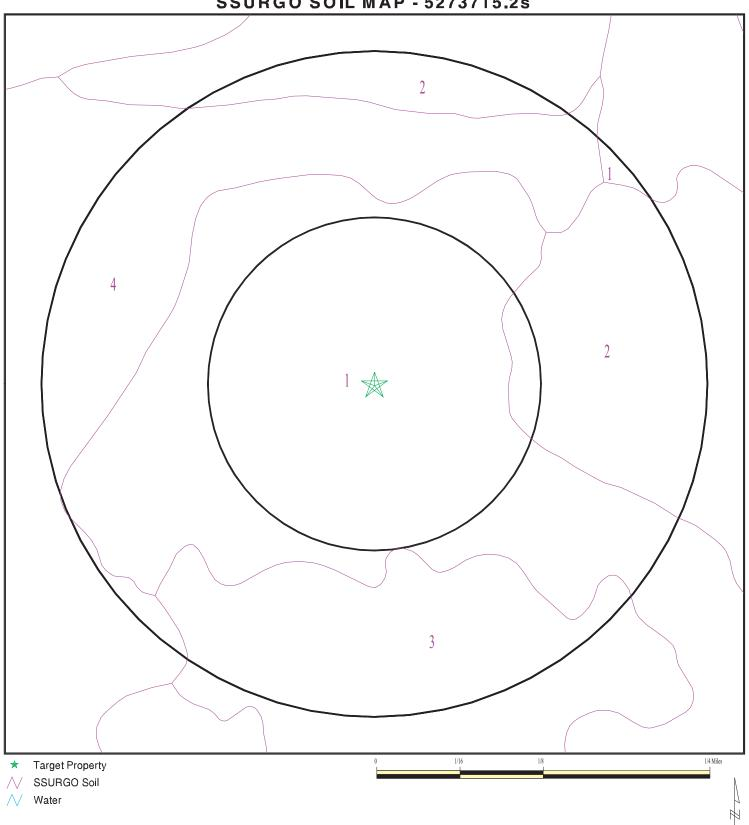
Era: Cenozoic Category: Stratifed Sequence

System: Quaternary Series: Quaternary

Code: Q (decoded above as Era, System & Series)

Geologic Age and Rock Stratigraphic Unit Source: P.G. Schruben, R.E. Arndt and W.J. Bawiec, Geology of the Conterminous U.S. at 1:2,500,000 Scale - a digital representation of the 1974 P.B. King and H.M. Beikman Map, USGS Digital Data Series DDS - 11 (1994).

SSURGO SOIL MAP - 5273715.2s



SITE NAME: 6364855-ESAI
ADDRESS: Rosamond Switching Station
Rosamond CA 93560
LAT/LONG: 34.860839 / 118.316333

CLIENT: ODIC Environn CONTACT: Frank Trinidad ODIC Environmental

INQUIRY#: 5273715.2s

DATE: April 27, 2018 12:59 pm

DOMINANT SOIL COMPOSITION IN GENERAL AREA OF TARGET PROPERTY

The U.S. Department of Agriculture's (USDA) Soil Conservation Service (SCS) leads the National Cooperative Soil Survey (NCSS) and is responsible for collecting, storing, maintaining and distributing soil survey information for privately owned lands in the United States. A soil map in a soil survey is a representation of soil patterns in a landscape. The following information is based on Soil Conservation Service SSURGO data.

Soil Map ID: 1

Soil Component Name: Rosamond

Soil Surface Texture: loam

Hydrologic Group: Class B - Moderate infiltration rates. Deep and moderately deep,

moderately well and well drained soils with moderately coarse

textures.

Soil Drainage Class: Well drained

Hydric Status: Partially hydric

Corrosion Potential - Uncoated Steel: High

Depth to Bedrock Min: > 0 inches

Depth to Watertable Min: > 0 inches

	Воц	ındary		Classi	fication	Saturated hydraulic	
Layer	Upper	Lower	Soil Texture Class	AASHTO Group	Unified Soil	conductivity micro m/sec	Soil Reaction (pH)
1	0 inches	7 inches	loam	Silt-Clay Materials (more than 35 pct. passing No. 200), Silty Soils.	FINE-GRAINED SOILS, Silts and Clays (liquid limit less than 50%), silt.	Max: 14 Min: 4	Max: 8.4 Min: 7.9
2	7 inches	59 inches	stratified loam to silty clay loam	Silt-Clay Materials (more than 35 pct. passing No. 200), Clayey Soils.	FINE-GRAINED SOILS, Silts and Clays (liquid limit less than 50%), Lean Clay	Max: 14 Min: 4	Max: 8.4 Min: 7.9

Soil Map ID: 2

Soil Component Name: Rosamond

Soil Surface Texture: fine sandy loam

Hydrologic Group: Class B - Moderate infiltration rates. Deep and moderately deep,

moderately well and well drained soils with moderately coarse

textures.

Soil Drainage Class: Well drained

Hydric Status: Partially hydric

Corrosion Potential - Uncoated Steel: High

Depth to Bedrock Min: > 0 inches

Depth to Watertable Min: > 0 inches

	Soil Layer Information						
	Воц	ındary		Classi	Classification		
Layer	Upper	Lower	Soil Texture Class	AASHTO Group	Unified Soil	hydraulic conductivity micro m/sec	Soil Reaction (pH)
1	0 inches	7 inches	fine sandy loam	Silt-Clay Materials (more than 35 pct. passing No. 200), Silty Soils.	COARSE-GRAINED SOILS, Sands, Sands with fines, Silty Sand.	Max: 42 Min: 14	Max: 8.4 Min: 7.4
2	7 inches	59 inches	stratified loam to silty clay loam	Silt-Clay Materials (more than 35 pct. passing No. 200), Clayey Soils.	FINE-GRAINED SOILS, Silts and Clays (liquid limit less than 50%), Lean Clay	Max: 14 Min: 4	Max: 8.4 Min: 7.9

Soil Map ID: 3

Soil Component Name: Sunrise

Soil Surface Texture: sandy loam

Class C - Slow infiltration rates. Soils with layers impeding downward movement of water, or soils with moderately fine or fine textures. Hydrologic Group:

Soil Drainage Class: Moderately well drained

Hydric Status: Partially hydric

Corrosion Potential - Uncoated Steel: High

Depth to Bedrock Min: > 0 inches

Depth to Watertable Min: > 0 inches

	Soil Layer Information						
Boundary		ındary		Classification	fication	Saturated hydraulic	
Layer	Upper	Lower	Soil Texture Class	AASHTO Group	Unified Soil	conductivity micro m/sec	Soil Reaction (pH)
1	0 inches	18 inches	sandy loam	Granular materials (35 pct. or less passing No. 200), Silty, or Clayey Gravel and Sand.	COARSE-GRAINED SOILS, Sands, Sands with fines, Silty Sand.	Max: 42 Min: 14	Max: 8.4 Min: 7.4
2	18 inches	31 inches	loam	Silt-Clay Materials (more than 35 pct. passing No. 200), Silty Soils.	FINE-GRAINED SOILS, Silts and Clays (liquid limit less than 50%), silt.	Max: 14 Min: 4	Max: 9 Min: 7.9
3	31 inches	48 inches	cemented	Not reported	Not reported	Max: 0 Min: 0	Max: Min:
4	48 inches	64 inches	stratified gravelly sandy loam to loam	Granular materials (35 pct. or less passing No. 200), Silty, or Clayey Gravel and Sand.	Not reported	Max: 14 Min: 4	Max: 8.4 Min: 7.4

Soil Map ID: 4

Soil Component Name: Hesperia

Soil Surface Texture: fine sandy loam

Class B - Moderate infiltration rates. Deep and moderately deep, moderately well and well drained soils with moderately coarse Hydrologic Group:

textures.

Soil Drainage Class: Well drained

Hydric Status: Partially hydric

Corrosion Potential - Uncoated Steel: High

Depth to Bedrock Min: > 0 inches

Depth to Watertable Min: > 0 inches

Soil Layer Information								
Boundary		ındary Classification	fication	Saturated hydraulic				
Layer	Upper	Lower	Soil Texture Class	AASHTO Group	Unified Soil	conductivity micro m/sec	Soil Reaction (pH)	
1	0 inches	3 inches	fine sandy loam	Granular materials (35 pct. or less passing No. 200), Silty, or Clayey Gravel and Sand.	COARSE-GRAINED SOILS, Sands, Sands with fines, Silty Sand.	Max: 42 Min: 14	Max: 6.5 Min: 6.1	
2	3 inches	53 inches	fine sandy loam	Granular materials (35 pct. or less passing No. 200), Silty, or Clayey Gravel and Sand.	COARSE-GRAINED SOILS, Sands, Sands with fines, Silty Sand.	Max: 42 Min: 14	Max: 8.4 Min: 7.4	
3	53 inches	77 inches	sandy loam	Granular materials (35 pct. or less passing No. 200), Silty, or Clayey Gravel and Sand.	COARSE-GRAINED SOILS, Sands, Sands with fines, Silty Sand.	Max: 42 Min: 14	Max: 8.4 Min: 7.4	

LOCAL / REGIONAL WATER AGENCY RECORDS

EDR Local/Regional Water Agency records provide water well information to assist the environmental professional in assessing sources that may impact ground water flow direction, and in forming an opinion about the impact of contaminant migration on nearby drinking water wells.

WELL SEARCH DISTANCE INFORMATION

DATABASE SEARCH DISTANCE (miles)

Federal USGS 1.000

Federal FRDS PWS Nearest PWS within 0.001 miles

State Database 1.000

FEDERAL USGS WELL INFORMATION

MAP ID WELL ID FROM TP

A2 USGS40000155595 1/4 - 1/2 Mile South
B5 USGS40000155759 1/4 - 1/2 Mile ENE

FEDERAL USGS WELL INFORMATION

MAP ID	WELL ID	LOCATION FROM TP
	USGS40000155740	1/4 - 1/2 Mile East
D8	USGS40000155760	1/4 - 1/2 Mile Wes
D9	USGS40000155748	1/2 - 1 Mile West
E11	USGS40000155604	1/2 - 1 Mile SE
F12	USGS40000155811	1/2 - 1 Mile WNW
G13	USGS40000155531	1/2 - 1 Mile South
14	USGS40000155530	1/2 - 1 Mile South
H19	USGS40000155836	1/2 - 1 Mile ENE
I21	USGS40000155494	1/2 - 1 Mile SSE
23	USGS40000155810	1/2 - 1 Mile East
J24	USGS40000155812	1/2 - 1 Mile West
125	USGS40000155484	1/2 - 1 Mile SSE
K26	USGS40000155455	1/2 - 1 Mile South
L29	USGS40000155683	1/2 - 1 Mile East
M32	USGS40000155478	1/2 - 1 Mile SSE

FEDERAL FRDS PUBLIC WATER SUPPLY SYSTEM INFORMATION

		LOCATION
MAP ID	WELL ID	FROM TP

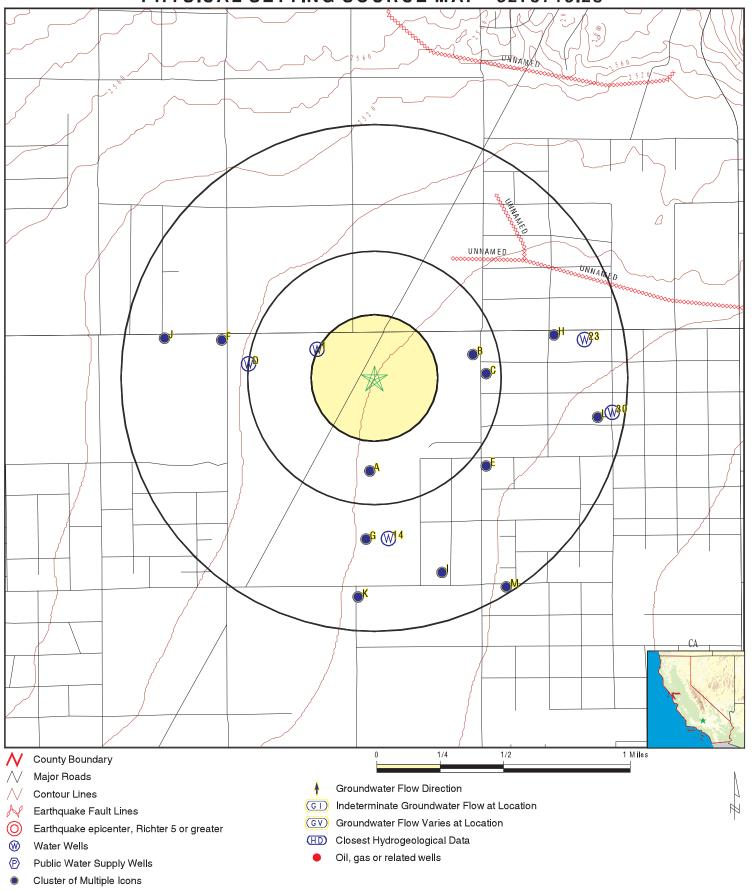
No PWS System Found

Note: PWS System location is not always the same as well location.

STATE DATABASE WELL INFORMATION

MAP ID	WELL ID	LOCATION FROM TP
	9251	1/4 - 1/2 Mile WNW
A3	CADW6000009345	1/4 - 1/2 Mile WWW 1/4 - 1/2 Mile South
B4		
	CADW6000016033	1/4 - 1/2 Mile ENE
C6	CADW60000027367	1/4 - 1/2 Mile East
E10	CADW60000014913	1/2 - 1 Mile SE
G15	CADW60000031975	1/2 - 1 Mile South
G16	CADW6000031976	1/2 - 1 Mile South
F17	CADW6000008525	1/2 - 1 Mile WNW
H18	CADW60000027366	1/2 - 1 Mile ENE
120	CADW6000009346	1/2 - 1 Mile SSE
J22	CADW60000014962	1/2 - 1 Mile West
L27	CADW60000035845	1/2 - 1 Mile East
K28	CADW60000031978	1/2 - 1 Mile South
30	12333	1/2 - 1 Mile East
M31	CADW60000029718	1/2 - 1 Mile SSE

PHYSICAL SETTING SOURCE MAP - 5273715.2s



SITE NAME: 6364855-ESAI

ADDRESS: Rosamond Switching Station Rosamond CA 93560

Rosamond CA 93560 LAT/LONG: 34.860839 / 118.316333 CLIENT: ODIC Environmental CONTACT: Frank Trinidad

CONTACT: Frank Trinidad INQUIRY #: 5273715.2s

DATE: April 27, 2018 12:59 pm

Map ID Direction Distance

Elevation Database EDR ID Number

WNW CA WELLS 9251

1/4 - 1/2 Mile Higher

Chemical:

Water System Information:

 Prime Station Code:
 09N/14W-24C01 S
 User ID:
 CYA

 FRDS Number:
 1500571002
 County:
 Kern

District Number: 12 Station Type: WELL/AMBNT/MUN/INTAKE

Water Type: Well/Groundwater Well Status: Active Untreated Source Lat/Long: 345145.0 1181910.0 Precision: 0.5 Mile (30 Seconds)

Source Name: WELL 02 - WEST

System Number: 1500571

System Name: ROSAMOND MUTUAL

Organization That Operates System: 10017 CHANEY AVE

DOWNY, CA 90240

Pop Served: 130 Connections: 44
Area Served: Not Reported

Sample Collected: 08-FEB-12 Findings: 13. UG/L

Chemical: ARSENIC

Sample Collected: 08-FEB-12 Findings: 10. MG/L Chemical: NITRATE (AS NO3)

Sample Collected: 09-MAY-12 Findings: 19. UG/L

Chemical: ARSENIC

Sample Collected: 13-SEP-12 Findings: 23. UG/L Chemical: ARSENIC

Sample Collected: 13-SEP-12 Findings: 12. MG/L

Chemical: NITRATE (AS NO3)

Sample Collected: 03-OCT-12 Findings: 33. UG/L Chemical: ARSENIC

Sample Collected: 03-JAN-13 Findings: 28. UG/L

Chemical: ARSENIC

Sample Collected: 15-APR-13 Findings: 26. UG/L Chemical: ARSENIC

Sample Collected: 25-SEP-13 Findings: 32. UG/L

Chemical: ARSENIC

Sample Collected: 07-OCT-13 Findings: 32. UG/L

Chemical: ARSENIC

Sample Collected: 29-JAN-14 Findings: 22. UG/L Chemical: ARSENIC

Sample Collected: 18-MAR-14 Findings: 8.2 MG/L

Chemical: NITRATE (AS NO3)

Sample Collected: 16-JUN-14 Findings: 17. UG/L

ARSENIC

Sample Collected: Chemical:	21-JUL-14 ARSENIC	Findings:	33. UG/L
Sample Collected: Chemical:	16-SEP-14 CHROMIUM, HEXAVALENT	Findings:	3.3 UG/L
Sample Collected: Chemical:	01-OCT-14 ARSENIC	Findings:	31. UG/L
Sample Collected: Chemical:	20-JAN-15 ARSENIC	Findings:	30. UG/L
Sample Collected: Chemical:	20-APR-15 ARSENIC	Findings:	32. UG/L
Sample Collected: Chemical:	01-JUL-15 ARSENIC	Findings:	29. UG/L
Sample Collected: Chemical:	20-OCT-15 ARSENIC	Findings:	30. UG/L
Sample Collected: Chemical:	17-DEC-15 NITRATE (AS NO3)	Findings:	10. MG/L
Sample Collected: Chemical:	05-JAN-16 ARSENIC	Findings:	31. UG/L
Sample Collected: Chemical:	05-APR-16 ARSENIC	Findings:	29. UG/L
Sample Collected: Chemical:	10-JUN-16 COLOR	Findings:	1. UNITS
Sample Collected: Chemical:	10-JUN-16 SPECIFIC CONDUCTANCE	Findings:	926. US
Sample Collected: Chemical:	10-JUN-16 PH, LABORATORY	Findings:	7.69
Sample Collected: Chemical:	10-JUN-16 ALKALINITY (TOTAL) AS CACO3	Findings:	130. MG/L
Sample Collected: Chemical:	10-JUN-16 BICARBONATE ALKALINITY	Findings:	160. MG/L
Sample Collected: Chemical:	10-JUN-16 NITRATE (AS N)	Findings:	2.2 MG/L
Sample Collected: Chemical:	10-JUN-16 HARDNESS (TOTAL) AS CACO3	Findings:	250. MG/L
Sample Collected: Chemical:	10-JUN-16 CALCIUM	Findings:	76. MG/L
Sample Collected: Chemical:	10-JUN-16 MAGNESIUM	Findings:	14. MG/L
Sample Collected: Chemical:	10-JUN-16 SODIUM	Findings:	100. MG/L
Sample Collected: Chemical:	10-JUN-16 POTASSIUM	Findings:	5.8 MG/L
Sample Collected: Chemical:	10-JUN-16 CHLORIDE	Findings:	99. MG/L

Sample Collected: Chemical:	10-JUN-16 SULFATE	Findings:	190. MG/L
Sample Collected: Chemical:	10-JUN-16 FLUORIDE (F) (NATURAL-SOURCE)	Findings:	2.8 MG/L
Sample Collected: Chemical:	10-JUN-16 ARSENIC	Findings:	32. UG/L
Sample Collected: Chemical:	10-JUN-16 URANIUM (PCI/L)	Findings:	8.4 PCI/L
Sample Collected: Chemical:	10-JUN-16 TOTAL DISSOLVED SOLIDS	Findings:	630. MG/L
Sample Collected: Chemical:	10-JUN-16 TURBIDITY, LABORATORY	Findings:	0.32 NTU
Sample Collected: Chemical:	10-JUN-16 GROSS ALPHA	Findings:	7.55 PCI/L
Sample Collected: Chemical:	10-JUN-16 GROSS ALPHA COUNTING ERROR	Findings:	0.479 PCI/L
Sample Collected: Chemical:	10-JUN-16 GROSS ALPHA MDA95	Findings:	2.11 PCI/L
Sample Collected: Chemical:	05-JUL-16 ARSENIC	Findings:	33. UG/L
Sample Collected: Chemical:	11-OCT-16 ARSENIC	Findings:	32. UG/L
Sample Collected: Chemical:	14-DEC-16 NITRATE (AS N)	Findings:	2.1 MG/L
Sample Collected: Chemical:	16-JAN-17 ARSENIC	Findings:	32. UG/L
Sample Collected: Chemical:	06-APR-17 ARSENIC	Findings:	28. UG/L

A2
South
1/4 - 1/2 Mile
Lower

FED USGS USGS40000155595

Org. Identifier: USGS-CA

Formal name: USGS California Water Science Center

Monloc Identifier: USGS-345120118185501 Monloc name: 009N014W24K001S

Monloc type: Well
Monloc desc: Not Reported

Huc code: 18090206 Drainagearea value: Not Reported Not Reported Contr b drainagearea: Not Reported Drainagearea Units: 34.8555332 Contr b drainagearea units: Not Reported Latitude: -118.3161897 24000 Longitude: Sourcemap scale: Horiz Acc measure: Horiz Acc measure units: seconds

Horiz Collection method: Interpolated from map

Horiz coord refsys: NAD83 Vert measure val: 2480.00 Vert measure units: feet Vertacc measure val: 10

Vert accmeasure units: feet

Vertcollection method: Interpolated from topographic map

Vert coord refsys: NGVD29 Countrycode: US

Aquifername: Basin and Range basin-fill aquifers

Formation type: Not Reported

Aquifer type: Not Reported

Construction date: Not Reported Welldepth: 215

Welldepth units: ft Wellholedepth: Not Reported

Wellholedepth units: Not Reported

Ground-water levels, Number of Measurements: 15

Feet below Feet to Feet below Feet to Date Surface Sealevel Date Surface Sealevel 1963-02-27 Note: The site was dry (no water level recorded). 1957-03-07 178.7 1956-03-08 172.7 1955-11-01 176.1 1955-03-15 161.2 1954-03-24 150.6 1953-11-25 154.5 1952-12-04 136.4 1951-12-19 132.8 1946-12-10 101.65 1950-12-13 126.4 1944-05-03 97.1 1943-12-07 97.9 1943-08-10 101.7 1941-11-22 93.1

A3 South CA WELLS CADW60000009345

1/4 - 1/2 Mile Lower

 Objectid:
 9345

 Latitude:
 34.8555

 Longitude:
 -118.3171

Site code: 348555N1183171W001 State well numbe: 09N14W24K001S

Local well name: "Well use id: 6

Well use descrip: Unknown
County id: 15
County name: Kern
Basin code: '6-44'

Basin desc: Antelope Valley

Dwr region id: 80238

Dwr region: Southern Region Office Site id: CADW60000009345

1/4 - 1/2 Mile Lower

 Objectid:
 16033

 Latitude:
 34.8622

 Longitude:
 -118.3095

 Site code:
 348622N1183095W001

 State well numbe:
 09N14W24A001S

Local well name:

Well use id:

Well use descrip:

County id:

County name:

Unknown

15

Kern

Basin code: '6-44'

Basin desc: Antelope Valley

Dwr region id: 80238

Dwr region: Southern Region Office Site id: CADW60000016033

ENE FED USGS USGS40000155759

1/4 - 1/2 Mile Lower

Org. Identifier: USGS-CA

Formal name: USGS California Water Science Center

Monloc Identifier: USGS-345143118183401 Monloc name: 009N014W24A001S

Monloc type: Well

Monloc desc: Original driller(DRC)os out of business.

Huc code: Not Reported Drainagearea value: Not Reported Not Reported Drainagearea Units: Contr b drainagearea: Not Reported Contr b drainagearea units: Not Reported 34.8621667 Latitude: Longitude: -118.3094722 Sourcemap scale: 24000 Horiz Acc measure: Horiz Acc measure units: seconds

Horiz Collection method: Global positioning system (GPS), uncorrected

Horiz coord refsys: NAD83 Vert measure val: 2470. Vert measure units: feet Vertacc measure val: 5

Vert accmeasure units: feet

Vertcollection method: Interpolated from topographic map

Vert coord refsys: NGVD29 Countrycode:

Aquifername: Basin and Range basin-fill aquifers

Formation type: Not Reported Aquifer type: Not Reported

Construction date: Not Reported Welldepth: Not Reported Welldepth units: Not Reported Wellholedepth: Not Reported

Wellholedepth units: Not Reported

Ground-water levels, Number of Measurements: 0

1/4 - 1/2 Mile Lower

 Objectid:
 27367

 Latitude:
 34.8611

 Longitude:
 -118.309

Site code: 348611N1183090W001 State well numbe: 09N13W19D001S

Local well name:

Well use id:

Well use descrip:

County id:

County name:

Basin code:

""

6

Unknown

15

Kern

6

Kern

Basin desc: Antelope Valley

Dwr region id: 80238

Dwr region: Southern Region Office Site id: CADW60000027367

US

Map ID Direction Distance

C7

Elevation Database EDR ID Number

East

FED USGS USGS40000155740

US

1/4 - 1/2 Mile Lower

Org. Identifier: USGS-CA

Formal name: USGS California Water Science Center

Monloc Identifier: USGS-345140118182601 Monloc name: 009N013W19D001S

Monloc type: Well

Monloc desc: Not Reported

18090206 Drainagearea value: Not Reported Huc code: Not Reported Contr b drainagearea: Not Reported Drainagearea Units: 34.8610886 Contr b drainagearea units: Not Reported Latitude: Longitude: -118.3081339 Sourcemap scale: 24000 Horiz Acc measure: Horiz Acc measure units: seconds

Horiz Collection method: Interpolated from map

Horiz coord refsys: NAD83 Vert measure val: 2464.80 Vert measure units: feet Vertacc measure val: 10

Vert accmeasure units: feet

Vertcollection method: Interpolated from topographic map

Vert coord refsys: NGVD29 Countrycode:

Aquifername: Basin and Range basin-fill aquifers

Formation type: Not Reported Aquifer type: Not Reported

Construction date: Not Reported Welldepth: Not Reported

Welldepth units: Not Reported Wellholedepth: 450

Wellholedepth units: ft

Ground-water levels, Number of Measurements: 1

Feet below Feet to
Date Surface Sealevel

1963-03-01 238.00

D8
West FED USGS USGS40000155760

1/4 - 1/2 Mile Higher

Org. Identifier: USGS-CA

Formal name: USGS California Water Science Center

Monloc Identifier: USGS-345143118192601 Monloc name: 009N014W24D002S

Monloc type: Well

Monloc desc: Not Reported

Huc code: 18090206 Drainagearea value: Not Reported Drainagearea Units: Not Reported Contr b drainagearea: Not Reported Contr b drainagearea units: Not Reported Latitude: 34.8619218 Longitude: -118.324801 Sourcemap scale: 24000 Horiz Acc measure: Horiz Acc measure units: seconds

Horiz Collection method: Interpolated from map

Horiz coord refsys: NAD83 Vert measure val: 2498.00 Vert measure units: feet Vertacc measure val: 10

Vert accmeasure units: feet

Vertcollection method: Interpolated from topographic map

Vert coord refsys: NGVD29 Countrycode: US

Aquifername: Basin and Range basin-fill aquifers

Formation type: Not Reported

Aquifer type: Not Reported

Construction date: Not Reported Welldepth: Not Reported

Welldepth units: Not Reported Wellholedepth: 200

Wellholedepth units: fi

Ground-water levels, Number of Measurements: 0

D9
West FED USGS USGS40000155748

1/2 - 1 Mile Higher

Org. Identifier: USGS-CA

Formal name: USGS California Water Science Center

Monloc Identifier: USGS-345141118192801 Monloc name: 009N014W24D001S

Monloc type: Well

Monloc desc: Not Reported

18090206 Huc code: Drainagearea value: Not Reported Drainagearea Units: Not Reported Contr b drainagearea: Not Reported Contr b drainagearea units: Not Reported 34.8613663 Latitude: Longitude: -118.3253567 Sourcemap scale: 24000 Horiz Acc measure: Horiz Acc measure units: seconds

Horiz Collection method: Interpolated from map

Horiz coord refsys: NAD83 Vert measure val: 2496.80 Vert measure units: feet Vertacc measure val: 10

Vert accmeasure units: feet

Vertcollection method: Interpolated from topographic map

Vert coord refsys: NGVD29 Countrycode:

Aquifername: Basin and Range basin-fill aquifers

Formation type: Not Reported Aquifer type: Not Reported

Construction date: Not Reported Welldepth: Not Reported

Welldepth units: Not Reported Wellholedepth: 500

Wellholedepth units: f

Ground-water levels, Number of Measurements: 0

1/2 - 1 Mile Lower

 Objectid:
 14913

 Latitude:
 34.8558

 Longitude:
 -118.309

Site code: 348558N1183090W001 State well numbe: 09N13W19M001S

Local well name:

Well use id:

Well use descrip:

County id:

County name:

Basin code:

""

6

Unknown

15

Kern

Kern

Basin code:

"6-44'

Basin desc: Antelope Valley

Dwr region id: 80238

Dwr region: Southern Region Office Site id: CADW60000014913

US

Map ID Direction Distance

Elevation Database EDR ID Number

E11 SE FED USGS USGS40000155604

1/2 - 1 Mile Lower

Org. Identifier: USGS-CA

Formal name: USGS California Water Science Center

Monloc Identifier: USGS-345121118182601 Monloc name: 009N013W19M001S

Monloc type: Well

Monloc desc: Not Reported

18090206 Drainagearea value: Not Reported Huc code: Not Reported Contr b drainagearea: Not Reported Drainagearea Units: 34.855811 Contr b drainagearea units: Not Reported Latitude: Longitude: -118.3081338 Sourcemap scale: 24000 Horiz Acc measure: Horiz Acc measure units: seconds

Horiz Collection method: Interpolated from map

Horiz coord refsys: NAD83 Vert measure val: 2460.70 Vert measure units: feet Vertacc measure val: 10

Vert accmeasure units: feet

Vertcollection method: Interpolated from topographic map

Vert coord refsys: NGVD29 Countrycode:

Aquifername: Basin and Range basin-fill aquifers

Formation type: Not Reported Aquifer type: Not Reported

Construction date: Not Reported Welldepth: Not Reported Welldepth units: Not Reported Wellholedepth: Not Reported

Wellholedepth units: Not Reported

Ground-water levels, Number of Measurements: 5

 1961-04-04
 208.5
 1960-10-26
 209.8

 1960-04-14
 200.1
 1959-11-16
 200.3

1958-11-26 195.0

F12
WNW
FED USGS USGS40000155811
1/2 - 1 Mile

Higher

Org. Identifier: USGS-CA

Formal name: USGS California Water Science Center

Monloc Identifier: USGS-345147118193201 Monloc name: 009N014W24D003S

Monloc type: Well

Monloc desc: Not Reported

Huc code:18090206Drainagearea value:Not ReportedDrainagearea Units:Not ReportedContr b drainagearea:Not ReportedContr b drainagearea units:Not ReportedLatitude:34.8630328Longitude:-118.3264678Sourcemap scale:24000

US

Horiz Acc measure: 1 Horiz Acc measure units: seconds

Horiz Collection method: Interpolated from map

Horiz coord refsys: NAD83 Vert measure val: 2500.00 Vert measure units: feet Vertacc measure val: 10

Vert accmeasure units: feet

Vertcollection method: Interpolated from topographic map

Vert coord refsys: NGVD29 Countrycode: US

Aquifername: Basin and Range basin-fill aquifers

Formation type: Not Reported Aquifer type: Not Reported

Construction date: 197004 Welldepth: 600

Welldepth units: ft Wellholedepth: Not Reported

Wellholedepth units: Not Reported

Ground-water levels, Number of Measurements: 19

Feet below Feet to Feet below Feet to Date Surface Sealevel Date Surface Sealevel 1993-04-22 Note: The measurement was discontinued. 1990-03-16 296.91 1989-03-22 296.81 1988-03-29 300.38 1987-02-25 304.24 1986-02-27 308.85 1985-03-28 315.95 1984-03-07 319.86 1983-05-09 326.51 1982-02-10 336.46 1981-04-14 348.82 1980-03-14 347.66 1979-02-22 349.22 1978-03-29 351.32 1977-03-08 359.41 1975-02-20 330.19 1976-02-10 348.41 1974-02-14 328.15 1973-02-15 218.26

G13 South FED USGS USGS40000155531

1/2 - 1 Mile Lower

Org. Identifier: USGS-CA

Formal name: USGS California Water Science Center

Monloc Identifier: USGS-345106118185701 Monloc name: 009N014W24Q001S

Monloc type: Well

Monloc desc: Not Reported

18090206 Not Reported Huc code: Drainagearea value: Not Reported Not Reported Drainagearea Units: Contr b drainagearea: Contr b drainagearea units: Not Reported Latitude: 34.8516445 -118.3167452 24000 Longitude: Sourcemap scale: Horiz Acc measure: Horiz Acc measure units: seconds

Horiz Collection method: Interpolated from map

Horiz coord refsys: NAD83 Vert measure val: 2477.50 Vert measure units: feet Vertacc measure val: 10

Vert accmeasure units: feet

Vertcollection method: Interpolated from topographic map

Vert coord refsys: NGVD29 Countrycode: US

Aquifername: Basin and Range basin-fill aquifers

Formation type: Not Reported

Not Reported Aquifer type:

Construction date: Not Reported Welldepth: Not Reported

Welldepth units: Not Reported Wellholedepth: 310

Wellholedepth units:

Ground-water levels, Number of Measurements: 26

Date	Feet below Surface	Feet to Sealevel	Date	Feet below Surface	Feet to Sealevel
1963-04-08	208.6		 1962-11-14	205.8	
1962-04-03	206.9		1961-10-19	207.9	
1961-04-04					
Note: The	site was dry (no water level recorded).			
1960-10-26					
Note: The	site was dry (no water level recorded).			
1960-03-08	204.6		1959-11-16	220.0	
1959-03-18	208.9		1958-11-26	196.9	
1958-03-12	187.6		1957-11-14	193.1	
1957-03-07	181.5		1956-11-27	162.5	
1952-12-04	125.2		1951-12-19	121.7	
1949-12-02	115.2		1948-12-01	109.7	
1947-12-09	104.6		1946-12-10	102.4	
1945-11-14	102.25		1945-03-12	97.7	
1944-05-03	97.98		1942-12-07	98.1	
1942-08-10	97.9		1941-11-22	93.5	

FED USGS USGS40000155530 South 1/2 - 1 Mile

Org. Identifier: **USGS-CA**

Lower

USGS California Water Science Center Formal name:

USGS-345106118185201 Monloc Identifier: Monloc name: 009N014W24L001S

Monloc type: Well

Monloc desc: Not Reported

18090206 Huc code: Drainagearea value: Not Reported Drainagearea Units: Not Reported Contr b drainagearea: Not Reported 34.8516445 Contr b drainagearea units: Not Reported Latitude: Longitude: -118.3153563 Sourcemap scale: 24000 Horiz Acc measure: 1 Horiz Acc measure units: seconds Horiz Collection method: Interpolated from map

NAD83 Horiz coord refsys: Vert measure val:

2480.30 Vert measure units: feet Vertacc measure val:

Vert accmeasure units: feet

Interpolated from topographic map Vertcollection method:

NGVD29 Countrycode: US Vert coord refsys:

Aquifername: Basin and Range basin-fill aquifers

Formation type: Not Reported Not Reported Aquifer type:

Welldepth: Construction date: 19530401 Not Reported

Wellholedepth: Welldepth units: Not Reported 520

Wellholedepth units:

Ground-water levels, Number of Measurements: 2

Feet below Feet to Feet below Feet to
Date Surface Sealevel Date Surface Sealevel

1963-02-27 234 1953-04 150

G15 South CA WELLS CADW60000031975

1/2 - 1 Mile Lower

 Objectid:
 31975

 Latitude:
 34.8516

 Longitude:
 -118.3163

Site code: 348516N1183163W001 State well numbe: 09N14W24L001S

Local well name:

Well use id: 6

Well use descrip: Unknown
County id: 15
County name: Kern
Basin code: '6-44'

Basin desc: Antelope Valley

Dwr region id: 80238

Dwr region: Southern Region Office
Site id: CADW60000031975

G16

South 1/2 - 1 Mile Higher

 Objectid:
 31976

 Latitude:
 34.8516

 Longitude:
 -118.3177

 Site code:
 348516N1183177W001

 State well numbe:
 09N14W24Q001S

Local well name:

Well use id: 6

Well use descrip: Unknown
County id: 15
County name: Kern
Basin code: '6-44'

Basin desc: Antelope Valley

Dwr region id: 80238

Dwr region: Southern Region Office Site id: CADW60000031976

F17

F17 WNW 1/2 - 1 Mile Higher

CA WELLS CADW60000008525

CA WELLS

CADW60000031976

 Objectid:
 8525

 Latitude:
 34.863

 Longitude:
 -118.3274

Site code: 348630N1183274W001 State well numbe: 09N14W24D003S

Local well name: "
Well use id: 6

Well use descrip: Unknown
County id: 15
County name: Kern
Basin code: '6-44'

Basin desc: Antelope Valley

Dwr region id: 80238

Dwr region: Southern Region Office Site id: CADW6000008525

H18 ENE CA WELLS CADW60000027366

1/2 - 1 Mile Lower

 Objectid:
 27366

 Latitude:
 34.8633

 Longitude:
 -118.3043

Site code: 348633N1183043W001 State well numbe: 09N13W19C001S

Local well name:

Well use id:

Well use descrip:

County id:

County name:

Basin code:

""

Unknown

15

Kern

Kern

Basin code:

"6-44'

Basin desc: Antelope Valley

Dwr region id: 80238

Dwr region: Southern Region Office Site id: CADW6000027366

ENE 1/2 - 1 Mile Lower

Org. Identifier: USGS-CA

Formal name: USGS California Water Science Center

Monloc Identifier: USGS-345148118180901 Monloc name: 009N013W19C001S

Monloc type: Well

Monloc desc: Not Reported

Huc code:18090206Drainagearea value:Not ReportedDrainagearea Units:Not ReportedContr b drainagearea:Not ReportedContr b drainagearea units:Not ReportedLatitude:34.8633107Longitude:-118.3034115Sourcemap scale:24000

Horiz Acc measure: 1 Horiz Acc measure units: seconds

Horiz Collection method: Interpolated from map

Horiz coord refsys: NAD83 Vert measure val: 2463.90 Vert measure units: feet Vertacc measure val: 10

Vert accmeasure units: feet

Vertcollection method: Interpolated from topographic map

Vert coord refsys: NGVD29 Countrycode: US

Aquifername: Basin and Range basin-fill aquifers

Formation type: Not Reported Aquifer type: Not Reported

Construction date: Not Reported Welldepth: Not Reported

Welldepth units: Not Reported Wellholedepth: 600

Wellholedepth units: ft

Ground-water levels, Number of Measurements: 1

Feet below Feet to
Date Surface Sealevel

1963-03-05 244.70

Note: The site was being pumped.

I20 SSE CA WELLS CADW6000009346

1/2 - 1 Mile Lower

 Objectid:
 9346

 Latitude:
 34.85

 Longitude:
 -118.3117

Site code: 348500N1183117W001 State well numbe: 09N14W24Z001S

Local well name: "
Well use id: 6

Well use descrip: Unknown
County id: 15
County name: Kern
Basin code: '6-44'

Basin desc: Antelope Valley

Dwr region id: 80238

Dwr region: Southern Region Office Site id: CADW6000009346

I21 SSE FED USGS USGS40000155494

SSE 1/2 - 1 Mile Lower

Org. Identifier: USGS-CA

Formal name: USGS California Water Science Center

Monloc Identifier: USGS-345100118183901 Monloc name: 009N014W24Z001S

Monloc type: Well

Monloc desc: Not Reported

Huc code:18090206Drainagearea value:Not ReportedDrainagearea Units:Not ReportedContr b drainagearea:Not ReportedContr b drainagearea units:Not ReportedLatitude:34.8499779Longitude:-118.311745Sourcemap scale:24000

TC5273715.2s Page A-24

Horiz Acc measure: 1 Horiz Acc measure units: seconds

Horiz Collection method: Interpolated from map

Horiz coord refsys: NAD83 Vert measure val: 2467.00 Vert measure units: feet Vertacc measure val: 10

Vert accmeasure units: feet

Vertcollection method: Interpolated from topographic map

Vert coord refsys: NGVD29 Countrycode: US

Aquifername: Basin and Range basin-fill aquifers

Formation type: Not Reported Aquifer type: Not Reported

Construction date: 19080101 Welldepth: Not Reported

Welldepth units: Not Reported Wellholedepth: 402

Wellholedepth units: ft

Ground-water levels, Number of Measurements: 1

Feet below Feet to Date Surface Sealevel

1908-01-01 73.00

J22
West CA WELLS CADW60000014962
1/2 - 1 Mile

Higher

 Objectid:
 14962

 Latitude:
 34.8631

 Longitude:
 -118.3309

Site code: 348631N1183309W001 State well numbe: 09N14W23A001S

Local well name: "
Well use id: 6

Well use descrip: Unknown
County id: 15
County name: Kern
Basin code: '6-44'

Basin desc: Antelope Valley

Dwr region id: 80238

Dwr region: Southern Region Office Site id: CADW60000014962

23 FED USGS USGS40000155810

1/2 - 1 Mile Lower

Org. Identifier: USGS-CA

Formal name: USGS California Water Science Center

Monloc Identifier: USGS-345147118180301 Monloc name: 009N013W19C002S

Monloc type: Well

Monloc desc: Not Reported

Huc code:18090206Drainagearea value:Not ReportedDrainagearea Units:Not ReportedContr b drainagearea:Not ReportedContr b drainagearea units:Not ReportedLatitude:34.8630329Longitude:-118.3017448Sourcemap scale:24000

Horiz Acc measure: 1 Horiz Acc measure units: seconds

Horiz Collection method: Interpolated from map

Horiz coord refsys: NAD83 Vert measure val: 2463.00 Vert measure units: feet Vertacc measure val: 10

Vert accmeasure units: feet

Vertcollection method: Interpolated from topographic map

Vert coord refsys: NGVD29 Countrycode:

Aquifername: Basin and Range basin-fill aquifers

Formation type: Not Reported Aquifer type: Not Reported

Construction date: Not Reported Welldepth: Not Reported

Welldepth units: Not Reported Wellholedepth: 131

Wellholedepth units: ft

Ground-water levels, Number of Measurements: 0

J24
West FED USGS USGS40000155812
1/2 - 1 Mile

US

US

1/2 - 1 M Higher

Org. Identifier: USGS-CA

Formal name: USGS California Water Science Center

Monloc Identifier: USGS-345147118195101
Monloc name: 009N014W23A001S

Monloc type: Well

Monloc desc: Not Reported

Not Reported Huc code: Drainagearea value: Not Reported Drainagearea Units: Not Reported Contr b drainagearea: Not Reported Contr b drainagearea units: Not Reported Latitude: 34.8631389 -118.3309167 24000 Longitude: Sourcemap scale: Horiz Acc measure: Horiz Acc measure units: seconds

Horiz Collection method: Global positioning system (GPS), uncorrected

Horiz coord refsys: NAD83 Vert measure val: 2507
Vert measure units: feet Vertacc measure val: 5

Vert accmeasure units: feet

Vertcollection method: Interpolated from topographic map

Vert coord refsys: NGVD29 Countrycode:

Aquifername: Basin and Range basin-fill aquifers

Formation type: Not Reported Aquifer type: Not Reported

Construction date: Not Reported Welldepth: 333

Welldepth units: ft Wellholedepth: Not Reported

Wellholedepth units: Not Reported

Ground-water levels, Number of Measurements: 0

l25 SSE FED USGS USGS40000155484

1/2 - 1 Mile Lower

Org. Identifier: USGS-CA

Formal name: USGS California Water Science Center

Monloc Identifier: USGS-345057118183801 Monloc name: 009N014W24R001S

Monloc type: Well

Monloc desc: Not Reported

Huc code:18090206Drainagearea value:Not ReportedDrainagearea Units:Not ReportedContr b drainagearea:Not ReportedContr b drainagearea units:Not ReportedLatitude:34.8491446Longitude:-118.3114672Sourcemap scale:24000

Horiz Acc measure: Horiz Acc measure units: seconds

Horiz Collection method: Interpolated from map

Horiz coord refsys: NAD83 Vert measure val: 2465.00 Vert measure units: feet Vertacc measure val: 10

Vert accmeasure units: feet

Vertcollection method: Interpolated from topographic map

Vert coord refsys: NGVD29 Countrycode: US

Aquifername: Basin and Range basin-fill aquifers

Not Reported Formation type: Not Reported Aquifer type:

Construction date: Not Reported Welldepth: Not Reported

Welldepth units: Not Reported Wellholedepth: 198

Wellholedepth units:

Ground-water levels, Number of Measurements: 0

K26 **FED USGS** USGS40000155455 South 1/2 - 1 Mile

Lower

Org. Identifier: **USGS-CA**

Formal name: USGS California Water Science Center

USGS-345054118185801 Monloc Identifier: Monloc name: 009N014W25B003S

Monloc type: Well

Monloc desc: Not Reported

18090206 Not Reported Huc code: Drainagearea value: Contr b drainagearea: Drainagearea Units: Not Reported Not Reported 34.8483113 Contr b drainagearea units: Not Reported Latitude: -118.317023 24000 Longitude: Sourcemap scale: Horiz Acc measure: Horiz Acc measure units: seconds

Horiz Collection method: Interpolated from map

Horiz coord refsys: NAD83 2475.50 Vert measure val: Vert measure units: feet Vertacc measure val: 10

Vert accmeasure units: feet

Vertcollection method: Interpolated from topographic map

NGVD29 Vert coord refsys: Countrycode:

Aquifername: Basin and Range basin-fill aquifers

Formation type: Not Reported Aquifer type: Not Reported

19621201 Welldepth: Not Reported Construction date:

Wellholedepth: Welldepth units: Not Reported 666

Wellholedepth units:

Ground-water levels, Number of Measurements: 1

Feet to Feet below Surface Sealevel

Date

1962-12-01 274.00

Lower

L27 CA WELLS CADW60000035845 East 1/2 - 1 Mile

TC5273715.2s Page A-27

US

 Objectid:
 35845

 Latitude:
 34.8586

 Longitude:
 -118.3013

Site code: 348586N1183013W001 State well numbe: 09N13W19F001S

Local well name: "
Well use id: 6

Well use descrip: Unknown
County id: 15
County name: Kern
Basin code: '6-44'

Basin desc: Antelope Valley

Dwr region id: 80238

Dwr region: Southern Region Office Site id: CADW60000035845

K28 South CA WELLS CADW60000031978

1/2 - 1 Mile Lower

 Objectid:
 31978

 Latitude:
 34.8483

 Longitude:
 -118.3179

 Site code:
 348483N1183179W001

 State well numbe:
 09N14W25B003S

Local well name:

Well use id:

Well use descrip:

County id:

County name:

Basin code:

""

6

Unknown

15

Kern

6

Kern

Basin desc: Antelope Valley

Dwr region id: 80238

Dwr region: Southern Region Office Site id: CADW60000031978

L29
East FED USGS USGS40000155683

East 1/2 - 1 Mile Lower

Org. Identifier: USGS-CA

Formal name: USGS California Water Science Center

Monloc Identifier: USGS-345131118175801 Monloc name: 009N013W19F001S

Monloc type: Well

Monloc desc: Not Reported

Huc code:18090206Drainagearea value:Not ReportedDrainagearea Units:Not ReportedContr b drainagearea:Not ReportedContr b drainagearea units:Not ReportedLatitude:34.8585887Longitude:-118.3003558Sourcemap scale:24000

Horiz Acc measure: 1 Horiz Acc measure units: seconds

Horiz Collection method: Interpolated from map

Horiz coord refsys: NAD83 Vert measure val: 2451.10 Vert measure units: feet Vertacc measure val: 10

Vert accmeasure units: feet

Vertcollection method: Interpolated from topographic map

Vert coord refsys: NGVD29 Countrycode: US

Aquifername: Basin and Range basin-fill aquifers

Formation type: Not Reported Aquifer type: Not Reported

Construction date: Not Reported Welldepth: Not Reported Welldepth units: Not Reported Wellholedepth: Not Reported

Wellholedepth units: Not Reported

Ground-water levels, Number of Measurements: 1

Feet below Feet to
Date Surface Sealevel

1963-03-05 235.54

30 East CA WELLS 12333

1/2 - 1 Mile Lower

Water System Information:

 Prime Station Code:
 1500421-002
 User ID:
 CYA

 FRDS Number:
 1500421002
 County:
 Kern

District Number: 12 Station Type: WELL/AMBNT
Water Type: Well/Groundwater Well Status: Active Untreated
Source Lat/Long: 345132.7 1181756.6 Precision: 0.5 Mile (30 Seconds)

Source Name: WELL 01 System Number: 1500421

System Name: FITZSIMMONS ENTERPRISES WATER

Organization That Operates System:

P.O. BOX 674

ROSAMOND, CA 93560

Pop Served: 69 Connections: 21

Area Served: Not Reported

M31
SSE CA WELLS CADW60000029718

1/2 - 1 Mile Lower

 Objectid:
 29718

 Latitude:
 34.8489

 Longitude:
 -118.3076

Site code: 348489N1183076W001 State well numbe: 09N13W30D001S

Local well name:

Well use id: 6

Well use descrip:
County id:
County name:
Unknown
15
Kern

TC5273715.2s Page A-29

Basin code: '6-44'

Basin desc: Antelope Valley

Dwr region id: 80238

Dwr region: Southern Region Office Site id: CADW60000029718

M32 SSE FED USGS USGS40000155478

1/2 - 1 Mile Lower

Org. Identifier: USGS-CA

Formal name: USGS California Water Science Center

Monloc Identifier: USGS-345056118182101 Monloc name: 009N013W30D001S

Monloc type: Well

Monloc desc: Not Reported

18090206 Huc code: Drainagearea value: Not Reported Drainagearea Units: Not Reported Contr b drainagearea: Not Reported Contr b drainagearea units: Not Reported Latitude: 34.8488669 Longitude: -118.3067448 Sourcemap scale: 24000 Horiz Acc measure: Horiz Acc measure units: seconds

Horiz Collection method: Interpolated from map

Horiz coord refsys: NAD83 Vert measure val: 2458.00 Vert measure units: feet Vertacc measure val: 10

Vert accmeasure units: feet

Vertcollection method: Interpolated from topographic map

Vert coord refsys: NGVD29 Countrycode: US

Aquifername: Basin and Range basin-fill aquifers

Formation type: Not Reported Aquifer type: Not Reported

Construction date: 19080101 Welldepth: 62 Welldepth units: ft Wellholedepth: 62.5

Wellholedepth units: ft

Ground-water levels, Number of Measurements: 1

Feet below Feet to

Date Surface Sealevel

1908-01-01 58.00

AREA RADON INFORMATION

State Database: CA Radon

Radon Test Results

Zipcode	Num Tests	> 4 pCi/L
93560	12	1

Federal EPA Radon Zone for KERN County: 2

Note: Zone 1 indoor average level > 4 pCi/L.

: Zone 2 indoor average level >= 2 pCi/L and <= 4 pCi/L.

: Zone 3 indoor average level < 2 pCi/L.

Federal Area Radon Information for Zip Code: 93560

Number of sites tested: 2

Area Average Activity % <4 pCi/L % 4-20 pCi/L % >20 pCi/L 0.250 pCi/L Living Area - 1st Floor 100% 0% 0% Living Area - 2nd Floor Not Reported Not Reported Not Reported Not Reported Not Reported Basement Not Reported Not Reported Not Reported

PHYSICAL SETTING SOURCE RECORDS SEARCHED

TOPOGRAPHIC INFORMATION

USGS 7.5' Digital Elevation Model (DEM)

Source: United States Geologic Survey

EDR acquired the USGS 7.5' Digital Elevation Model in 2002 and updated it in 2006. The 7.5 minute DEM corresponds to the USGS 1:24,000- and 1:25,000-scale topographic quadrangle maps. The DEM provides elevation data with consistent elevation units and projection.

Current USGS 7.5 Minute Topographic Map Source: U.S. Geological Survey

HYDROLOGIC INFORMATION

Flood Zone Data: This data was obtained from the Federal Emergency Management Agency (FEMA). It depicts 100-year and 500-year flood zones as defined by FEMA. It includes the National Flood Hazard Layer (NFHL) which incorporates Flood Insurance Rate Map (FIRM) data and Q3 data from FEMA in areas not covered by NFHL.

Source: FEMA

Telephone: 877-336-2627

Date of Government Version: 2003, 2015

NWI: National Wetlands Inventory. This data, available in select counties across the country, was obtained by EDR in 2002, 2005 and 2010 from the U.S. Fish and Wildlife Service.

State Wetlands Data: Wetland Inventory Source: Department of Fish & Game

Telephone: 916-445-0411

HYDROGEOLOGIC INFORMATION

AQUIFLOW^R Information System

Source: EDR proprietary database of groundwater flow information

EDR has developed the AQUIFLOW Information System (AIS) to provide data on the general direction of groundwater flow at specific points. EDR has reviewed reports submitted to regulatory authorities at select sites and has extracted the date of the report, hydrogeologically determined groundwater flow direction and depth to water table information.

GEOLOGIC INFORMATION

Geologic Age and Rock Stratigraphic Unit

Source: P.G. Schruben, R.E. Arndt and W.J. Bawiec, Geology of the Conterminous U.S. at 1:2,500,000 Scale - A digital representation of the 1974 P.B. King and H.M. Be kman Map, USGS Digital Data Series DDS - 11 (1994).

STATSGO: State Soil Geographic Database

Source: Department of Agriculture, Natural Resources Conservation Service (NRCS)

The U.S. Department of Agriculture's (USDA) Natural Resources Conservation Service (NRCS) leads the national Conservation Soil Survey (NCSS) and is responsible for collecting, storing, maintaining and distributing soil survey information for privately owned lands in the United States. A soil map in a soil survey is a representation of soil patterns in a landscape. Soil maps for STATSGO are compiled by generalizing more detailed (SSURGO) soil survey maps.

SSURGO: Soil Survey Geographic Database

Source: Department of Agriculture, Natural Resources Conservation Service (NRCS)

Telephone: 800-672-5559

SSURGO is the most detailed level of mapping done by the Natural Resources Conservation Service, mapping scales generally range from 1:12,000 to 1:63,360. Field mapping methods using national standards are used to construct the soil maps in the Soil Survey Geographic (SSURGO) database. SSURGO digitizing duplicates the original soil survey maps. This level of mapping is designed for use by landowners, townships and county natural resource planning and management.

PHYSICAL SETTING SOURCE RECORDS SEARCHED

LOCAL / REGIONAL WATER AGENCY RECORDS

FEDERAL WATER WELLS

PWS: Public Water Systems

Source: EPA/Office of Drinking Water

Telephone: 202-564-3750

Public Water System data from the Federal Reporting Data System. A PWS is any water system which provides water to at least 25 people for at least 60 days annually. PWSs provide water from wells, rivers and other sources.

PWS ENF: Public Water Systems Violation and Enforcement Data

Source: EPA/Office of Drinking Water

Telephone: 202-564-3750

Violation and Enforcement data for Public Water Systems from the Safe Drinking Water Information System (SDWIS) after August 1995. Prior to August 1995, the data came from the Federal Reporting Data System (FRDS).

USGS Water Wells: USGS National Water Inventory System (NWIS)

This database contains descriptive information on sites where the USGS collects or has collected data on surface water and/or groundwater. The groundwater data includes information on wells, springs, and other sources of groundwater.

STATE RECORDS

Water Well Database

Source: Department of Water Resources

Telephone: 916-651-9648

California Drinking Water Quality Database Source: Department of Public Health

Telephone: 916-324-2319

The database includes all drinking water compliance and special studies monitoring for the state of California since 1984. It consists of over 3,200,000 individual analyses along with well and water system information.

OTHER STATE DATABASE INFORMATION

California Oil and Gas Well Locations Source: Department of Conservation

Telephone: 916-323-1779

Oil and Gas well locations in the state.

RADON

State Database: CA Radon

Source: Department of Health Services

Telephone: 916-324-2208 Radon Database for California

Area Radon Information

Source: USGS

Telephone: 703-356-4020

The National Radon Database has been developed by the U.S. Environmental Protection Agency

(USEPA) and is a compilation of the EPA/State Residential Radon Survey and the National Residential Radon Survey. The study covers the years 1986 - 1992. Where necessary data has been supplemented by information collected at

private sources such as universities and research institutions.

EPA Radon Zones

Source: EPA

Telephone: 703-356-4020

Sections 307 & 309 of IRAA directed EPA to list and identify areas of U.S. with the potential for elevated indoor

radon levels.

PHYSICAL SETTING SOURCE RECORDS SEARCHED

OTHER

Airport Landing Facilities: Private and public use landing facilities

Source: Federal Aviation Administration, 800-457-6656

Epicenters: World earthquake epicenters, Richter 5 or greater

Source: Department of Commerce, National Oceanic and Atmospheric Administration

California Earthquake Fault Lines: The fault lines displayed on EDR's Topographic map are digitized quaternary fault lines, prepared in 1975 by the United State Geological Survey. Additional information (also from 1975) regarding activity at specific fault lines comes from California's Preliminary Fault Activity Map prepared by the California Division of Mines and Geology.

STREET AND ADDRESS INFORMATION

© 2015 TomTom North America, Inc. All rights reserved. This material is proprietary and the subject of copyright protection and other intellectual property rights owned by or licensed to Tele Atlas North America, Inc. The use of this material is subject to the terms of a license agreement. You will be held liable for any unauthorized copying or disclosure of this material.

APPENDIX D

HISTORICAL RECORD SEARCH
(HISTORICAL SANBORN FIRE INSURANCE MAPS / AERIAL PHOTOS / TOPO MAPS / HISTORICAL CITY DIRECTORIES / OTHER HISTORICAL RECORDS)

6364855-ESAI Rosamond Switching Station Rosamond, CA 93560

Inquiry Number: 5273715.3

April 27, 2018

Certified Sanborn® Map Report



Certified Sanborn® Map Report

04/27/18

Site Name: Client Name:

6364855-ESAI ODIC Environmental
Rosamond Switching Station 3255 Wilshire Blvd
Rosamond, CA 93560 Los Angeles, CA 90010
EDR Inquiry # 5273715.3 Contact: Frank Trinidad



The Sanborn Library has been searched by EDR and maps covering the target property location as provided by ODIC Environmental were identified for the years listed below. The Sanborn Library is the largest, most complete collection of fire insurance maps. The collection includes maps from Sanborn, Bromley, Perris & Browne, Hopkins, Barlow, and others. Only Environmental Data Resources Inc. (EDR) is authorized to grant rights for commercial reproduction of maps by the Sanborn Library LLC, the copyright holder for the collection. Results can be authenticated by visiting www.edrnet.com/sanborn.

The Sanborn Library is continually enhanced with newly identified map archives. This report accesses all maps in the collection as of the day this report was generated.

Certified Sanborn Results:

Certification # FF0E-4655-84E0

PO# 042618

Project 6364855-ESAI

UNMAPPED PROPERTY

This report certifies that the complete holdings of the Sanborn Library, LLC collection have been searched based on client supplied target property information, and fire insurance maps covering the target property were not found.



Sanborn® Library search results

Certification #: FF0E-4655-84E0

The Sanborn Library includes more than 1.2 million fire insurance maps from Sanborn, Bromley, Perris & Browne, Hopkins, Barlow and others which track historical property usage in approximately 12,000 American cities and towns. Collections searched:

✓ Library of Congress

University Publications of America

▼ EDR Private Collection

The Sanborn Library LLC Since 1866™

Limited Permission To Make Copies

ODIC Environmental (the client) is permitted to make up to FIVE photocopies of this Sanborn Map transmittal and each fire insurance map accompanying this report solely for the limited use of its customer. No one other than the client is authorized to make copies. Upon request made directly to an EDR Account Executive, the client may be permitted to make a limited number of additional photocopies. This permission is conditioned upon compliance by the client, its customer and their agents with EDR's copyright policy; a copy of which is available upon request.

Disclaimer - Copyright and Trademark Notice

This Report contains certain information obtained from a variety of public and other sources reasonably available to Environmental Data Resources, Inc. It cannot be concluded from this Report that coverage information for the target and surrounding properties does not exist from other sources. NO WARRANTY EXPRESSED OR IMPLIED, IS MADE WHATSOEVER IN CONNECTION WITH THIS REPORT. ENVIRONMENTAL DATA RESOURCES, INC. SPECIFICALLY DISCLAIMS THE MAKING OF ANY SUCH WARRANTIES, INCLUDING WITHOUT LIMITATION, MERCHANTABILITY OR FITNESS FOR A PARTICULAR USE OR PURPOSE. ALL RISK IS ASSUMED BY THE USER. IN NO EVENT SHALL ENVIRONMENTAL DATA RESOURCES, INC. BE LIABLE TO ANYONE, WHETHER ARISING OUT OF ERRORS OR OMISSIONS, NEGLIGENCE, ACCIDENT OR ANY OTHER CAUSE, FOR ANY LOSS OF DAMAGE, INCLUDING, WITHOUT LIMITATION, SPECIAL, INCIDENTAL, CONSEQUENTIAL, OR EXEMPLARY DAMAGES. ANY LIABILITY ON THE PART OF ENVIRONMENTAL DATA RESOURCES, INC. IS STRICTLY LIMITED TO A REFUND OF THE AMOUNT PAID FOR THIS REPORT. Purchaser accepts this Report "AS IS". Any analyses, estimates, ratings, environmental risk levels or risk codes provided in this Report are provided for illustrative purposes only, and are not intended to provide, nor should they be interpreted as providing any facts regarding, or predic ion or forecast of, any environmental risk for any property. Only a Phase I Environmental Site Assessment performed by an environmental professional can provide information regarding the environmental risk for any property. Additionally, the information provided in this Report is not to be construed as legal advice.

Copyright 2018 by Environmental Data Resources, Inc. All rights reserved. Reproduction in any media or format, in whole or in part, of any report or map of Environmental Data Resources, Inc., or its affiliates, is prohibited without prior written permission.

EDR and its logos (including Sanborn and Sanborn Map) are trademarks of Environmental Data Resources, Inc. or its affiliates. All other trademarks used herein are the property of their respective owners.

page 2

6364855-ESAI

Rosamond Switching Station Rosamond, CA 93560

Inquiry Number: 5273715.9

April 30, 2018

The EDR Aerial Photo Decade Package



EDR Aerial Photo Decade Package

04/30/18

Site Name: Client Name:

6364855-ESAI ODIC Environmental
Rosamond Switching Station 3255 Wilshire Blvd
Rosamond, CA 93560 Los Angeles, CA 90010
EDR Inquiry # 5273715.9 Contact: Frank Trinidad



Environmental Data Resources, Inc. (EDR) Aerial Photo Decade Package is a screening tool designed to assist environmental professionals in evaluating potential liability on a target property resulting from past activities. EDR's professional researchers provide digitally reproduced historical aerial photographs, and when available, provide one photo per decade.

Search Results:

<u>Year</u>	<u>Scale</u>	<u>Details</u>	Source
2014	1"=500'	Flight Year: 2014	USDA/NAIP
2010	1"=500'	Flight Year: 2010	USDA/NAIP
2006	1"=500'	Flight Year: 2006	USDA/NAIP
1995	1"=500'	Acquisition Date: October 04, 1995	USGS/DOQQ
1990	1"=500'	Flight Date: September 07, 1990	USDA
1987	1"=500'	Flight Date: July 25, 1987	USDA
1977	1"=500'	Flight Date: January 01, 1977	USGS
1973	1"=500'	Flight Date: May 01, 1973	USDA
1968	1"=500'	Flight Date: March 26, 1968	USGS
1963	1"=500'	Flight Date: January 01, 1963	USGS
1956	1"=500'	Flight Date: January 01, 1956	USGS
1948	1"=500'	Flight Date: November 20, 1948	USDA

When delivered electronically by EDR, the aerial photo images included with this report are for ONE TIME USE ONLY. Further reproduction of these aerial photo images is prohibited without permission from EDR. For more information contact your EDR Account Executive.

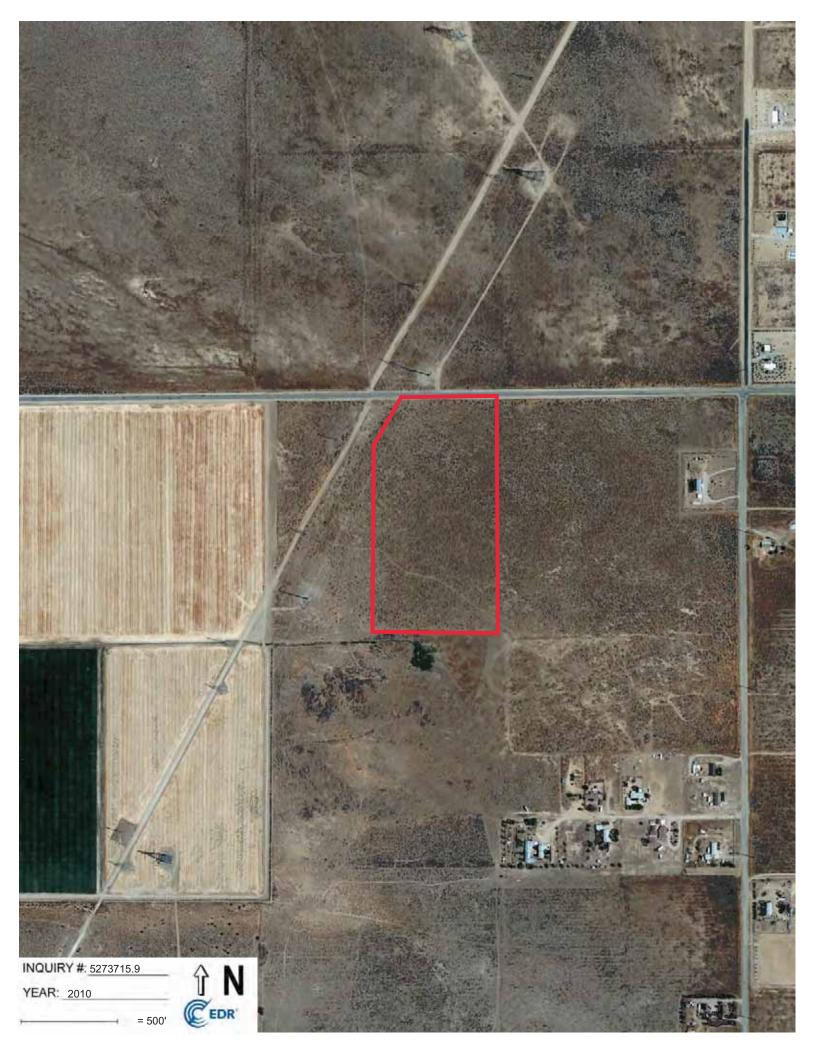
Disclaimer - Copyright and Trademark Notice

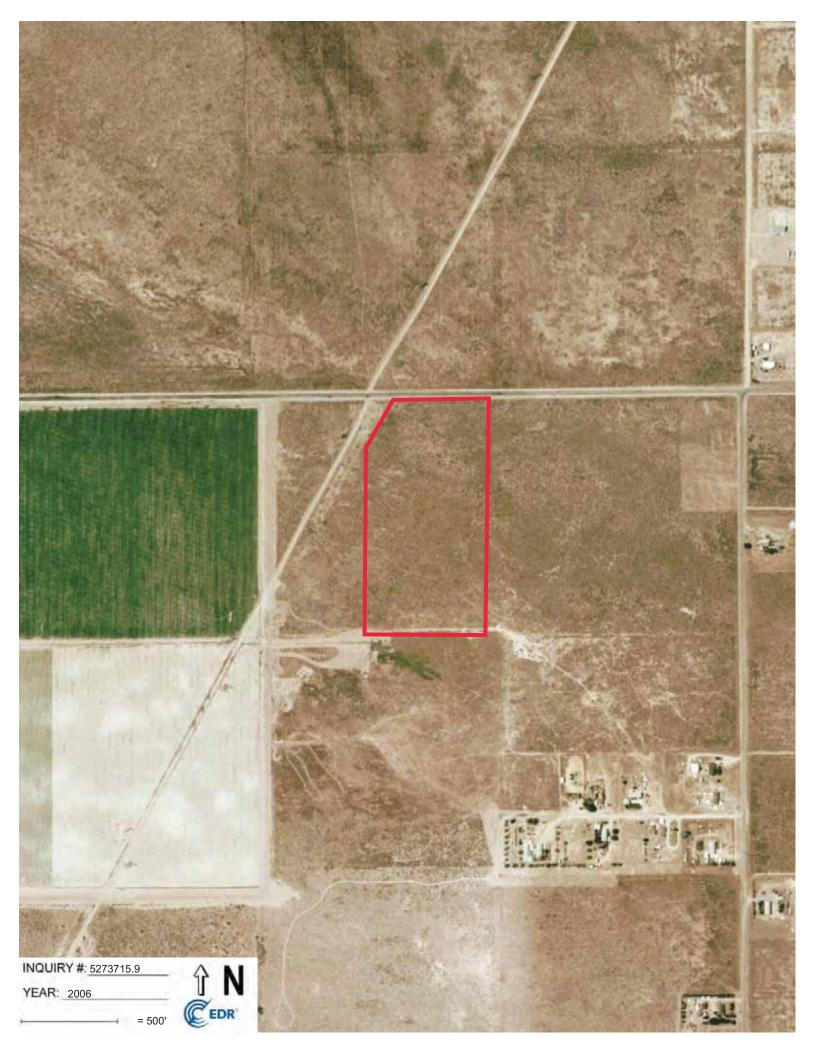
This Report contains certain information obtained from a variety of public and other sources reasonably available to Environmental Data Resources, Inc. It cannot be concluded from this Report that coverage information for the target and surrounding properties does not exist from other sources. NO WARRANTY EXPRESSED OR IMPLIED, IS MADE WHATSOEVER IN CONNECTION WITH THIS REPORT. ENVIRONMENTAL DATA RESOURCES, INC. SPECIFICALLY DISCLAIMS THE MAKING OF ANY SUCH WARRANTIES, INCLUDING WITHOUT LIMITATION, MERCHANTABILITY OR FITNESS FOR A PARTICULAR USE OR PURPOSE. ALL RISK IS ASSUMED BY THE USER. IN NO EVENT SHALL ENVIRONMENTAL DATA RESOURCES, INC. BE LIABLE TO ANYONE, WHETHER ARISING OUT OF ERRORS OR OMISSIONS, NEGLIGENCE, ACCIDENT OR ANY OTHER CAUSE, FOR ANY LOSS OF DAMAGE, INCLUDING, WITHOUT LIMITATION, SPECIAL, INCIDENTAL, CONSEQUENTIAL, OR EXEMPLARY DAMAGES. ANY LIABILITY ON THE PART OF ENVIRONMENTAL DATA RESOURCES, INC. IS STRICTLY LIMITED TO A REFUND OF THE AMOUNT PAID FOR THIS REPORT. Purchaser accepts this Report "AS IS". Any analyses, estimates, ratings, environmental risk levels or risk codes provided in this Report are provided for illustrative purposes only, and are not intended to provide, nor should they be interpreted as providing any facts regarding, or prediction or forecast of, any environmental risk for any property. Only a Phase I Environmental Site Assessment performed by an environmental professional can provide information regarding the environmental risk for any property. Additionally, the information provided in this Report is not to be construed as legal advice.

Copyright 2018 by Environmental Data Resources, Inc. All rights reserved. Reproduction in any media or format, in whole or in part, of any report or map of Environmental Data Resources, Inc., or its affiliates, is prohibited without prior written permission.

EDR and its logos (including Sanborn and Sanborn Map) are trademarks of Environmental Data Resources, Inc. or its affiliates. All other trademarks used herein are the property of their respective owners.





























6364855-ESAI Rosamond Switching Station Rosamond, CA 93560

Inquiry Number: 5273715.4

April 27, 2018

EDR Historical Topo Map Report

with QuadMatch™



EDR Historical Topo Map Report

04/27/18

Site Name: Client Name:

6364855-ESAI Rosamond Switching Station Rosamond, CA 93560 EDR Inquiry # 5273715.4 ODIC Environmental 3255 Wilshire Blvd Los Angeles, CA 90010 Contact: Frank Trinidad



EDR Topographic Map Library has been searched by EDR and maps covering the target property location as provided by ODIC Environmental were identified for the years listed below. EDR's Historical Topo Map Report is designed to assist professionals in evaluating potential liability on a target property resulting from past activities. EDRs Historical Topo Map Report includes a search of a collection of public and private color historical topographic maps, dating back to the late 1800s.

Search Res	ults:	Coordinates:	
P.O.#	042618	Latitude:	34.860839 34° 51' 39" North
Project:	6364855-ESAI	Longitude:	-118.316333 -118° 18' 59" West
		UTM Zone:	Zone 11 North
		UTM X Meters:	379675.73
		UTM Y Meters:	3858400.93
		Elevation:	2480.00' above sea level

Maps Provided:

1915

Disclaimer - Copyright and Trademark Notice

This Report contains certain information obtained from a variety of public and other sources reasonably available to Environmental Data Resources, Inc. It cannot be concluded from this Report that coverage information for the target and surrounding properties does not exist from other sources. NO WARRANTY EXPRESSED OR IMPLIED, IS MADE WHATSOEVER IN CONNECTION WITH THIS REPORT. ENVIRONMENTAL DATA RESOURCES, INC. SPECIFICALLY DISCLAIMS THE MAKING OF ANY SUCH WARRANTIES, INCLUDING WITHOUT LIMITATION, MERCHANTABILITY OR FITNESS FOR A PARTICULAR USE OR PURPOSE. ALL RISK IS ASSUMED BY THE USER. IN NO EVENT SHALL ENVIRONMENTAL DATA RESOURCES, INC. BE LIABLE TO ANYONE, WHETHER ARISING OUT OF ERRORS OR OMISSIONS, NEGLIGENCE, ACCIDENT OR ANY OTHER CAUSE, FOR ANY LOSS OF DAMAGE, INCLUDING, WITHOUT LIMITATION, SPECIAL, INCIDENTAL, CONSEQUENTIAL, OR EXEMPLARY DAMAGES. ANY LIABILITY ON THE PART OF ENVIRONMENTAL DATA RESOURCES, INC. IS STRICTLY LIMITED TO A REFUND OF THE AMOUNT PAID FOR THIS REPORT. Purchaser accepts this Report "AS IS". Any analyses, estimates, ratings, environmental risk levels or risk codes provided in this Report are provided for illustrative purposes only, and are not intended to provide, nor should they be interpreted as providing any facts regarding, or prediction or forecast of, any environmental risk for any property. Only a Phase I Environmental Site Assessment performed by an environmental professional can provide information regarding the environmental risk for any property. Additionally, the information provided in this Report is not to be construed as legal advice.

Copyright 2018 by Environmental Data Resources, Inc. All rights reserved. Reproduction in any media or format, in whole or in part, of any report or map of Environmental Data Resources, Inc., or its affiliates, is prohibited without prior written permission.

EDR and its logos (including Sanborn and Sanborn Map) are trademarks of Environmental Data Resources, Inc. or its affiliates. All other trademarks used herein are he property of their respective owners.

Topo Sheet Key

This EDR Topo Map Report is based upon the following USGS topographic map sheets.

2012 Source Sheets



Little Buttes 2012 7.5-minute, 24000



Willow Springs 2012 7.5-minute, 24000

1974 Source Sheets



Willow Springs 1974 7.5-minute, 24000 Aerial Photo Revised 1963



Little Buttes 1974 7.5-minute, 24000 Aerial Photo Revised 1974

1965 Source Sheets



Willow Springs 1965 7.5-minute, 24000 Aerial Photo Revised 1963



Little Buttes 1965 7.5-minute, 24000 Aerial Photo Revised 1963

1947 Source Sheets



WILLOW SPRINGS 1947 15-minute, 50000

Topo Sheet Key

This EDR Topo Map Report is based upon the following USGS topographic map sheets.

1943 Source Sheets



Willow Springs 1943 15-minute, 62500 Aerial Photo Revised 1943

1917 Source Sheets



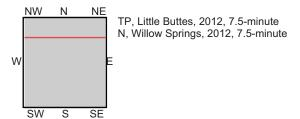
Elizabeth Lake 1917 30-minute, 125000

1915 Source Sheets



Elizabeth Lake 1915 30-minute, 96000

This report includes information from the following map sheet(s).



0 Miles 0.25 0.5 1

SITE NAME: 6364855-ESAI

ADDRESS: Rosamond Switching Station

Rosamond, CA 93560

CLIENT: ODIC Environmental

1.5

W

SW

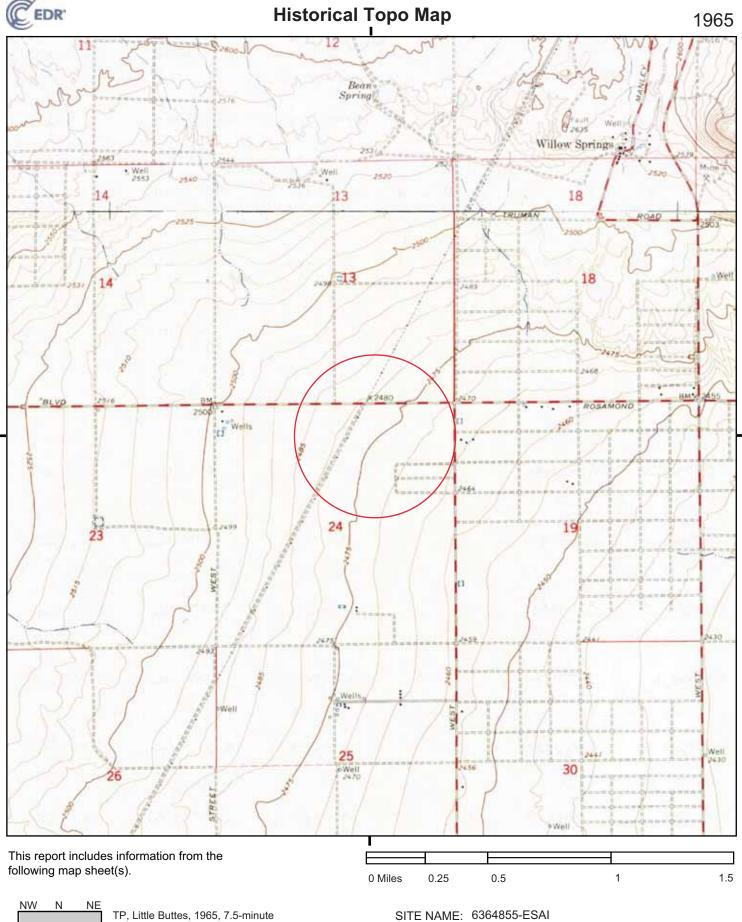
S

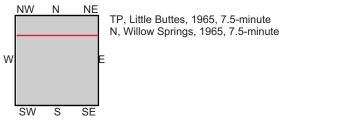
SE

Rosamond, CA 93560

ODIC Environmental

CLIENT:

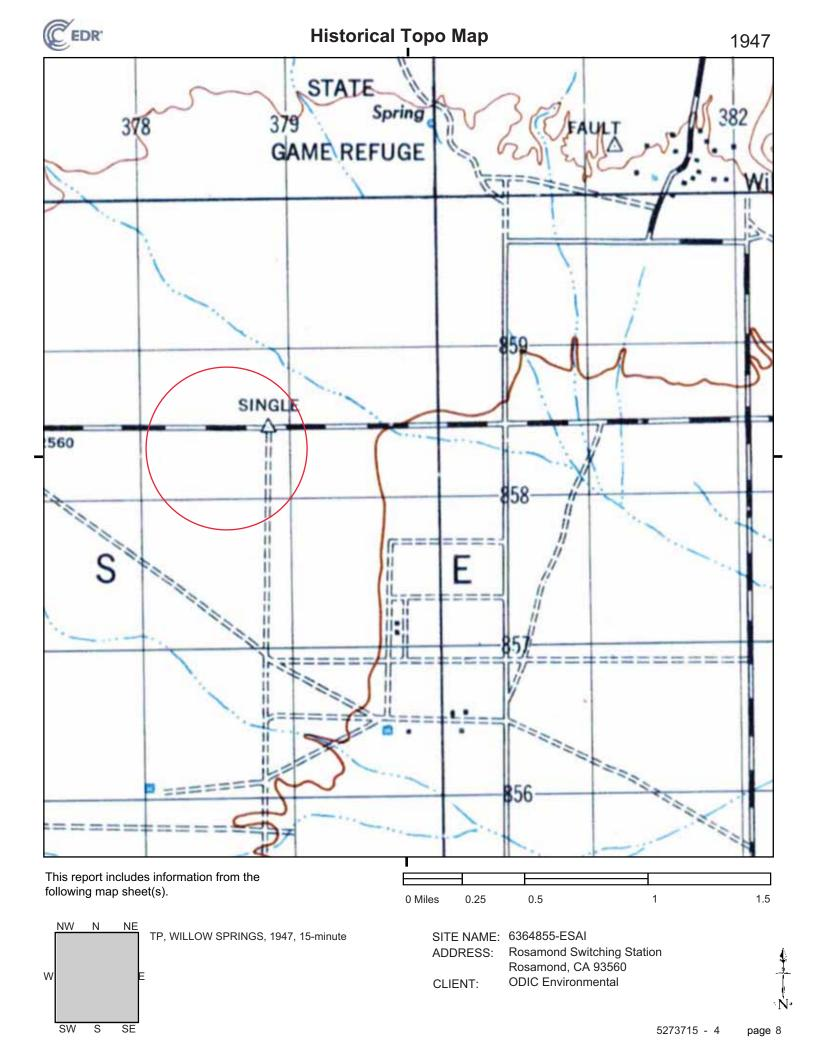


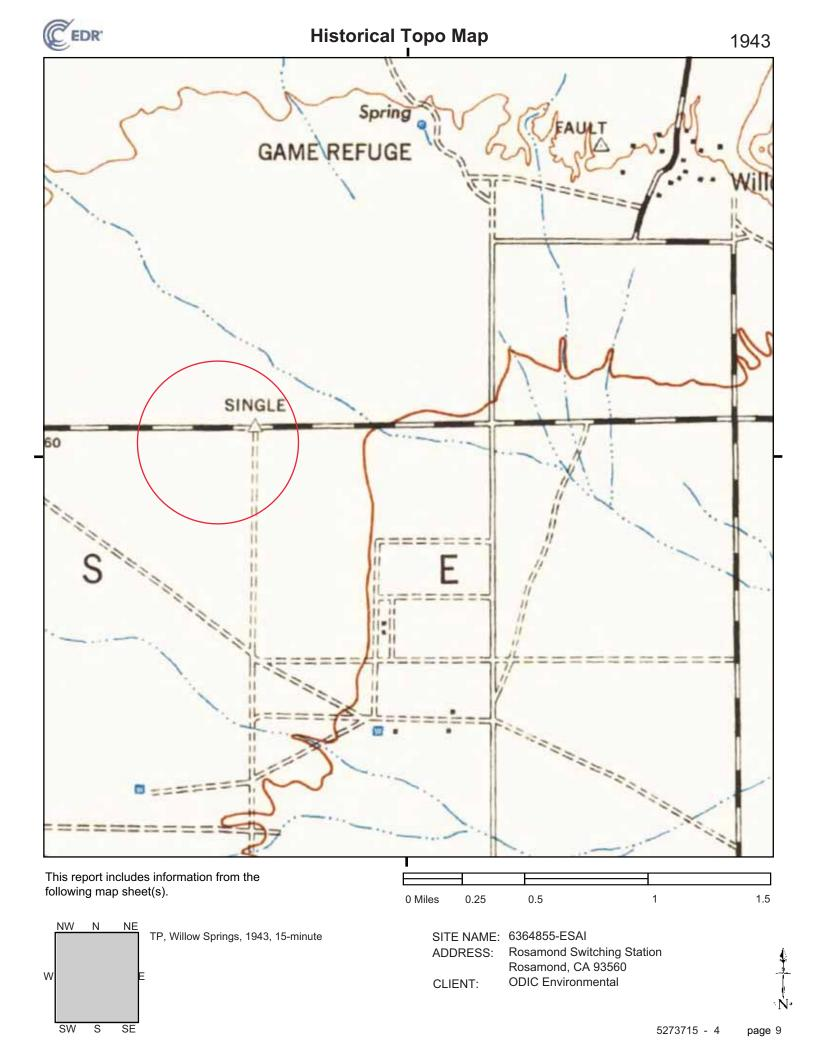


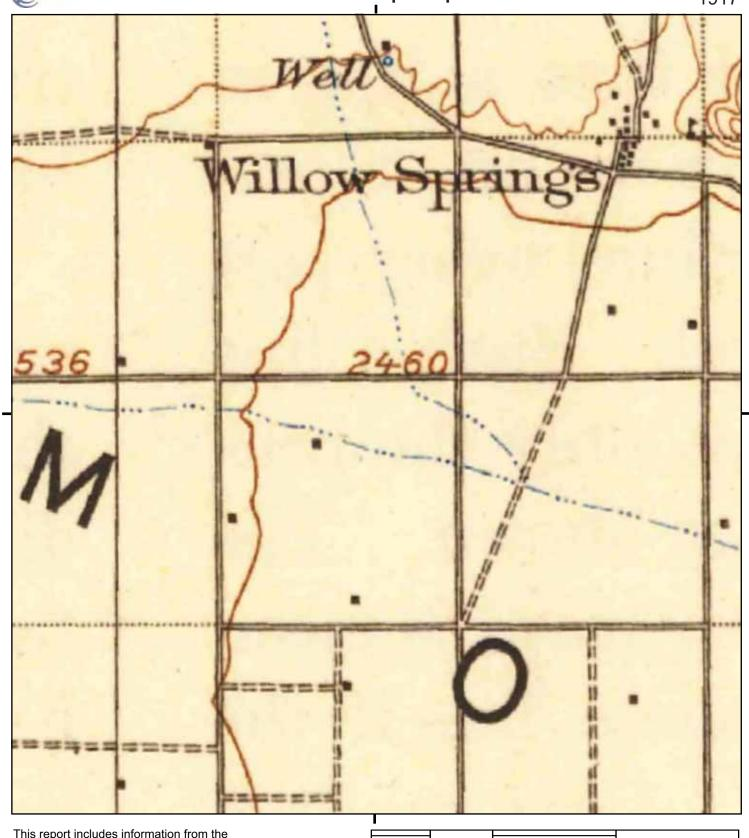
Rosamond Switching Station ADDRESS:

Rosamond, CA 93560

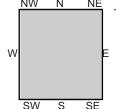
ODIC Environmental CLIENT:







This report includes information from the following map sheet(s).



TP, Elizabeth Lake, 1917, 30-minute

SITE NAME: 6364855-ESAI

0.25

0 Miles

ADDRESS: Rosamond Switching Station

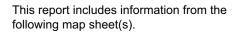
Rosamond, CA 93560

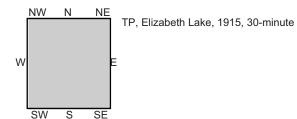
CLIENT: ODIC Environmental

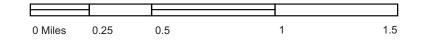
0.5

page 10

1.5







SITE NAME: 6364855-ESAI

ADDRESS: Rosamond Switching Station

Rosamond, CA 93560

CLIENT: ODIC Environmental



6364855-ESAI

Rosamond Switching Station Rosamond, CA 93560

Inquiry Number: 5273715.5

May 02, 2018

The EDR-City Directory Abstract



TABLE OF CONTENTS

SECTION

Executive Summary

Findings

City Directory Images

Thank you for your business.Please contact EDR at 1-800-352-0050 with any questions or comments.

Disclaimer - Copyright and Trademark Notice

This Report contains certain information obtained from a variety of public and other sources reasonably available to Environmental Data Resources, Inc. It cannot be concluded from this Report that coverage information for the target and surrounding properties does not exist from other sources. NO WARRANTY EXPRESSED OR IMPLIED, IS MADE WHATSOEVER IN CONNECTION WITH THIS REPORT. ENVIRONMENTAL DATA RESOURCES, INC. SPECIFICALLY DISCLAIMS THE MAKING OF ANY SUCH WARRANTIES, INCLUDING WITHOUT LIMITATION, MERCHANTABILITY OR FITNESS FOR A PARTICULAR USE OR PURPOSE. ALL RISK IS ASSUMED BY THE USER. IN NO EVENT SHALL ENVIRONMENTAL DATA RESOURCES, INC. BE LIABLE TO ANYONE, WHETHER ARISING OUT OF ERRORS OR OMISSIONS, NEGLIGENCE, ACCIDENT OR ANY OTHER CAUSE, FOR ANY LOSS OR DAMAGE, INCLUDING. WITHOUT LIMITATION, SPECIAL, INCIDENTAL, CONSEQUENTIAL, OR EXEMPLARY DAMAGES. ANY LIABILITY ON THE PART OF ENVIRONMENTAL DATA RESOURCES, INC. IS STRICTLY LIMITED TO A REFUND OF THE AMOUNT PAID FOR THIS REPORT. Purchaser accepts this Report "AS IS". Any analyses, estimates, ratings, environmental risk levels or risk codes provided in this Report are provided for illustrative purposes only, and are not intended to provide, nor should they be interpreted as providing any facts regarding, or prediction orforecast of, any environmental risk for any property. Only a Phase I Environmental Site Assessment performed by an environmental professional can provide information regarding the environmental risk for any property. Additionally, the information provided in this Report is not to be construed as legal advice.

Copyright 2017 by Environmental Data Resources, Inc. All rights reserved. Reproduction in any media or format, in whole or in part, of any report or map of Environmental Data Resources, Inc. or its affiliates is prohibited without prior written permission.

EDR and its logos (including Sanborn and Sanborn Map) are trademarks of Environmental Data Resources, Inc. or its affiliates. All other trademarks used herein are the property of their respective owners.

EXECUTIVE SUMMARY

DESCRIPTION

Environmental Data Resources, Inc.'s (EDR) City Directory Abstract is a screening tool designed to assist environmental professionals in evaluating potential liability on a target property resulting from past activities. EDR's City Directory Abstract includes a search and abstract of available city directory data. For each address, the directory lists the name of the corresponding occupant at five year intervals.

RECORD SOURCES

EDR's Digital Archive combines historical directory listings from sources such as Cole Information and Dun & Bradstreet. These standard sources of property information complement and enhance each other to provide a more comprehensive report.

EDR is licensed to reproduce certain City Directory works by the copyright holders of those works. The purchaser of this EDR City Directory Report may include it in report(s) delivered to a customer. Reproduction of City Directories without permission of the publisher or licensed vendor may be a violation of copyright.



RESEARCH SUMMARY

The following research sources were consulted in the preparation of this report. An "X" indicates where information was identified in the source and provided in this report.

<u>Year</u>	<u>Source</u>	<u>TP</u>	<u>Adjoining</u>	Text Abstract	Source Image
2010	Haines Criss-Cross Directory	Χ	Χ	X	-
2005	Haines Criss-Cross Directory	Χ	X	X	-
2001	Haines Criss-Cross Directory	Χ	X	X	-
1995	Haines Criss-Cross Directory	Χ	X	X	-
1990	Haines Criss-Cross Directory	Χ	X	Χ	-
1985	Haines Criss-Cross Directory	Χ	-	X	-
1980	Haines Criss-Cross Directory	Χ	-	X	-
1975	Haines Criss-Cross Directory	Χ	-	Χ	-

FINDINGS

TARGET PROPERTY INFORMATION

ADDRESS

Rosamond Switching Station Rosamond, CA 93560

FINDINGS DETAIL

Target Property research detail.

Rosamond Switching Station

Rosamond Switching Station

<u>Year</u>	<u>Uses</u>	<u>Source</u>
2010	NA	Haines Criss-Cross Directory
2005	NA	Haines Criss-Cross Directory
2001	NA	Haines Criss-Cross Directory
1995	NA	Haines Criss-Cross Directory
1990	NA	Haines Criss-Cross Directory
1985	NA	Haines Criss-Cross Directory
1980	NA	Haines Criss-Cross Directory
1975	NA	Haines Criss-Cross Directory

FINDINGS

ADJOINING PROPERTY DETAIL

The following Adjoining Property addresses were researched for this report. Detailed findings are provided for each address.

LESLIE AVE

10153 LESLIE AVE

<u>Year</u>	<u>Uses</u>	<u>Source</u>
2010	Residential	Haines Criss-Cross Directory
2005	No Return	Haines Criss-Cross Directory
2001	Residential	Haines Criss-Cross Directory
1995	Residential	Haines Criss-Cross Directory

W ROSAMOND BLVD

11137 W ROSAMOND BLVD

<u>Year</u>	<u>Uses</u>	<u>Source</u>
2010	Residential	Haines Criss-Cross Directory
2005	Residential	Haines Criss-Cross Directory
2001	Residential	Haines Criss-Cross Directory
1990	J O B Line Construction	Haines Criss-Cross Directory

5273715-5 Page 3

FINDINGS

STREET NOT IDENTIFIED IN RESEARCH SOURCE

The following Streets were researched for this report, and the Streets were not identified in the research source.

<u>Street Researched</u> <u>Street Not Identified in Research Source</u>

LESLIE AVE 1985, 1980, 1975

ADJOINING PROPERTY: ADDRESSES NOT IDENTIFIED IN RESEARCH SOURCE

The following Adjoining Property addresses were researched for this report, and the addresses were not identified in research source.

<u>Address Researched</u> <u>Address Not Identified in Research Source</u>

10153 LESLIE AVE 1990

11137 W ROSAMOND BLVD 1995, 1985, 1980, 1975

2929 100TH ST W 2010, 2005, 2001, 1995, 1990, 1985, 1980, 1975

APPENDIX E PUBLIC AGENCY RECORDS / OTHER DOCUMENTS



my FirstAm® Property Profile

, , CA

Property Infor	mation		
Owner(s):	Pilla A & M 2009 Family Trust	Mailing Address:	21591 Kanakoa Ln, Huntington Beach, CA 92646
Owner Phone:	Unknown	Property Address:	, , CA
Vesting Type:	N/A	Alt. APN:	
County:	Kern	APN:	359-051-06-00
Map Coord:		Census Tract:	
Lot#:		Block:	
Subdivision:		Tract:	
Legal:	Section 24 , Township 9 , Range 14 , Qu	arter	

Property Characteristics			
Use:	Vacant Land (Nec)	Year Built / Eff. : /	Sq. Ft. :
Zoning:	E(2 1/2) R	Lot Size Ac / Sq Ft: 12.43 / 541450	# of Units:

Sale and Loan Information			
Sale / Rec Date:	*\$/Sq. Ft.:	2nd Mtg.:	
Sale Price:	1st Loan:	Prior Sale Amt:	
Doc No.:	Loan Type:	Prior Sale Date:	
Doc Type:	Transfer Date:	Prior Doc No.:	
Seller:	Lender:	Prior Doc Type:	

*\$/Sq.Ft. is a calculation of Sale Price divided by Sq.Feet.

Tax Information			
Imp Value:		Exemption Type:	
Land Value:	\$27,801	Tax Year / Area: 2017 / 119-004	
Total Value:	\$27,801	Tax Value:	
Total Tax Amt:	\$349.82	Improved:	

Property Profile , , CA 4/26/2018 Page 1 (of 2)



my FirstAm® Property Profile

, , CA

Property Infor	mation		
Owner(s):	Abrahimnajad Zina	Mailing Address:	910 S Holt Ave #302, Los Angeles, CA 90035
Owner Phone:	Unknown	Property Address:	, , CA
Vesting Type:	N/A	Alt. APN:	
County:	Kern	APN:	359-051-22-00
Map Coord:		Census Tract:	
Lot#:		Block:	
Subdivision:		Tract:	
Legal:	Section 24 , Township 9 , Range 14 , Qua	rter	

Property Characteristics			
Use:	Vacant Land (Nec)	Year Built / Eff. : /	Sq. Ft. :
Zoning:	E(2 1/2) R	Lot Size Ac / Sq Ft: 19.36 / 843321	# of Units:

Sale and Loan	Information		
Sale / Rec Date:	09/19/2008 / 11/19/2008	*\$/Sq. Ft.:	2nd Mtg.:
Sale Price:	\$67,000	1st Loan:	Prior Sale Amt:
Doc No.:	180370	Loan Type:	Prior Sale Date:
Doc Type:	Deed	Transfer Date: 11/19/2008	Prior Doc No.:
Seller:	Soumekh, Michael & Rachael	Lender:	Prior Doc Type:

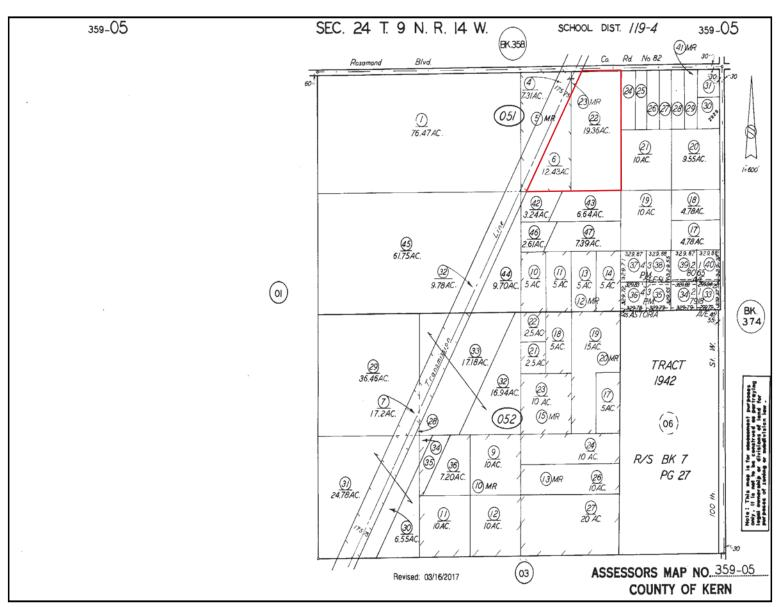
*\$/Sq.Ft. is a calculation of Sale Price divided by Sq.Feet.

Tax Information				
Imp Value:		Exemption Type:		
Land Value:	\$38,720	Tax Year / Area: 2017 / 119-004		
Total Value:	\$38,720	Tax Value:		
Total Tax Amt:	\$487.21	Improved:		

Property Profile , , CA 4/26/2018 Page 1 (of 2)



my FirstAm® Tax Map , , CA



Limitation of Liability for Informational Report

IMPORTANT – READ CAREFULLY: THIS REPORT IS NOT AN INSURED PRODUCT OR SERVICE OR A REPRESENTATION OF THE CONDITION OF TITLE TO REAL PROPERTY. IT IS NOT AN ABSTRACT, LEGAL OPINION, OPINION OF TITLE, TITLE INSURANCE COMMITMENT OR PRELIMINARY REPORT, OR ANY FORM OF TITLE INSURANCE OR GUARANTY. THIS REPORT IS ISSUED EXCLUSIVELY FOR THE BENEFIT OF THE APPLICANT THEREFOR, AND MAY NOT BE USED OR RELIED UPON BY ANY OTHER PERSON. THIS REPORT MAY NOT BE REPRODUCED IN ANY MANNER WITHOUT FIRST AMERICAN'S PRIOR WRITTEN CONSENT. FIRST AMERICAN DOES NOT REPRESENT OR WARRANT THAT THE INFORMATION HEREIN IS COMPLETE OR FREE FROM ERROR, AND THE INFORMATION HEREIN IS PROVIDED WITHOUT ANY WARRANTIES OF ANY KIND, AS-IS, AND WITH ALL FAULTS. AS A MATERIAL PART OF THE CONSIDERATION GIVEN IN EXCHANGE FOR THE ISSUANCE OF THIS REPORT, RECIPIENT AGREES THAT FIRST AMERICAN'S SOLE LIABILITY FOR ANY LOSS OR DAMAGE CAUSED BY AN ERROR OR OMISSION DUE TO INACCURATE INFORMATION OR NEGLIGENCE IN PREPARING THIS REPORT SHALL BE LIMITED TO THE FEE CHARGED FOR THE REPORT. RECIPIENT ACCEPTS THIS REPORT WITH THIS LIMITATION AND AGREES THAT FIRST AMERICAN WOULD NOT HAVE ISSUED THIS REPORT BUT FOR THE LIMITATION OF LIABILITY DESCRIBED ABOVE. FIRST AMERICAN MAKES NO REPRESENTATION OR WARRANTY AS TO THE LEGALITY OR PROPRIETY OF RECIPIENT'S USE OF THE INFORMATION HEREIN.

Tax Map , , CA 4/26/2018 Page 1 (of 1)

APPENDIX F QUALIFICATION OF ENVIRONMENTAL PROFESSIONAL



Tel: 888-ODICENV (634-2368) Fax: 213-380-0505 Environmental Consulting & Real Estate Due Diligence 3255 Wilshire Blvd. Suite 1510 Los Angeles, CA 90010

SUMMARY OF QUALIFICATIONS

HYUNG KIM, PE

PRINCIPAL ENVIRONMENTAL CONSULTANT / MANAGING DIRECTOR

EDUCATION YEARS EXPERIENCE

B.S., Chemical Engineering

M.S., Civil/Environmental Engineering

TOTAL
WITH CURRENT F RM

15+
11

CURRENT PROFESSIONAL DESIGNATION/REGISTRATION

Registered Environmental Property Assessor #624247

Professional Civil Engineer #75083

General Engineering Contractor "A" #

Hazardous Substance Removal Contractor "HAZ"

QSD & QSP #20568

LEED-AP, USGBCI

Certified Environmental Manager #2057

OTHER PROFESSIONAL QUALIFICATIONS (Publications, Organizations, Training, Awards, Affiliations, etc.)

Member of AICHE (American Institute of Chemical Engineers)

Institute of Hazardous Material Management, CHMM Master Level #012554

Cal OSHA Hazwoper Training Certificate

Uniform Fire Code Training for CUPA Inspectors

CUPA Hazardous Waste Inspector Training 8 Hours

UST Inspector Training, CUPA, 8 Hours

Princeton Groundwater, Groundwater Pollution and Hydrology, Certificate of Completion, 2004

Professional Civil Engineering Service - Certificate of completion, 2007

Vapor Intrusion and Health Risk Assessment - Professional Training, 2009

Storm-water Pollution Prevention Training – Professional Training, 2009

AREAS OF EXPERTISE

- Environmental Site Assessment and Consulting (Phase I ESA and Transaction Screen Assessment)
- Regulatory Agency Compliance and Permitting
- Phase II Subsurface Investigation and Pollution Characterization
- Underground Storage Tank/Clarifier Abandonment & Regulatory Closure
- Asbestos/Lead/IAQ/Mold Assessment & Abatement
- Architectural/Engineering Due Diligence
- Energy Consulting
- Portfolio Management

SUMMARY OF EXPERIENCE

Possessing over 15+ years of industry experience, Mr. Kim manages all aspects of environmental assessment and consulting/engineering operations. With a strong educational and professional background in hazardous waste management, environmental regulatory compliance and engineering/assessment planning, he plays a pivotal role in the overall operations of environmental project management. Mr. Kim has also successfully represented the company to financial and & real estate institutions as a technical marketing Director.

As a Principal Engineer, Mr. Kim is responsible for in-house QA/QC management in remedial action design, contamination assessment, hazardous material management and real estate due diligence assessment. Mr. Kim also oversees and trains most of the in-house technical staff and directs environmental planning, abatement, engineering, assessment, and remediation projects with assistance from E.P., P.E, P.G., P.H.G, I.H., CAC, and other environmental certified professionals.



Tel: 888-ODICENV (634-2368) Fax: 213-380-0505 Environmental Consulting & Real Estate Due Diligence 3255 Wilshire Blvd. Suite 1510 Los Angeles, CA 90010

SUMMARY OF QUALIFICATIONS

MIKE MILLER, EP

SENIOR ENVIRONMENTAL CONSULTANT / PROJECT MANAGER

EDUCATION	YEARS EXPERIENCE	
B.S., Biology, University of Southern California	TOTAL	WITH CURRENT FIRM
M.S., Biology, SUNY Buffalo	28+	11

CURRENT PROFESSIONAL DESIGNATION/REGISTRATION

Environmental Professional §312.10, 40CFR312

OTHER PROFESSIONAL QUALIFICATIONS (Publications, Organizations, Training, Awards, Affiliations, etc.)

California Secondary Education Teaching Credential, 1987

Certificate: Environmental Auditing, University of California-Irvine, 1989

Certificate: Toxic & Hazardous Materials Management, UCLA, 1990

Certificate: OSHA 40-Hr Hazardous Waste Operations & Emergency Response, 1991

Certificate: AHERA Asbestos Building Inspector / Management Planner, 1988

Certificate: AHERA Asbestos Contractor Supervisor, 1995

Certificate: Indoor Air Quality Manager, American Indoor Air Quality Council, 2002

Certificate: Microbial Remediation Supervisor, American Indoor Air Quality Council, 2002

Certificate: Construction Stormwater Pollution Prevention, 2009

Certificate: Property Condition Assessment, 2012

Registered Environmental Assessor, REA #02651

Registered Environmental Professional, REP #2797

Member: American Indoor Air Quality Council

AREAS OF EXPERTISE

- Project management
- Environmental Site Assessment and Consulting (Phase I ESA and Transaction Screen Assessment)
- Regulatory Agency Compliance and Permitting
- Phase II Subsurface Investigation

- Environmental Loss Consulting
- Environmental Risk Evaluation
- Liability Risk Management and Risk Reduction
- Mold/Water Intrusion Management Consulting Services

SUMMARY OF EXPERIENCE

Possessing over 28 years of industry experience, Mr. Miller has prepared and reviewed thousands of Transaction Screen Assessments, Phase I Environmental Site Assessments, and Phase II Subsurface Investigation Assessments. With an extensive background in environmental risk assessment, chemistry, biology, physics, and statistical analysis, Mr. Miller has, in the past, provided diverse environmental consulting and risk assessment services to American International Group (AIG), one of the ten largest companies in the U.S. Other relevant experience includes evaluating environmental liability, general liability, product liability, and fleet liability loss exposures. He also oversaw account portfolios comprised of a broad spectrum of manufacturing facilities, HUDMAP, land developers, pharmaceutical firms, property management firms, and contractors. In his current role as a Senior Environmental Professional, Mr. Miller conducts and reviews environmental site assessment reports, conducts QA/QC, generates recommendations regarding liability risk management and risk reduction, provides mold/water intrusion management consulting services, and develops and implements presentations and training programs.



Tel: 888-ODICENV (634-2368)

Fax: 213-380-0505

Environmental Consulting & Real Estate Due Diligence 3255 Wilshire Blvd. Suite 1510 Los Angeles, CA 90010

SUMMARY OF QUALIFICATIONS

MARY OSBORNE, EP

SENIOR ENVIRONMENTAL CONSULTANT / PROJECT MANAGER

EDUCATION	YEARS EXPERIENCE	
	TOTAL	WITH CURRENT FIRM
B.S., Biological Oceanography	25+	11

CURRENT PROFESSIONAL DESIGNATION/REGISTRATION

Environmental Professional §312.10, 40CFR312

OTHER PROFESSIONAL QUALIFICATIONS (Publications, Organizations, Training, Awards, Affiliations, etc.)

Nevada Certified Environmental Manager #2185 OSHA 40-Hour Health and Safety Training

AREAS OF EXPERTISE

- Environmental Site Assessment and Consulting (Phase I ESA and Transaction Screen Assessment)
- Regulatory Agency Compliance and Permitting
- Phase II Subsurface Investigation
- RCRA and non-RCRA Treatment, Storage, and Disposal Facility (TSDF) auditing
- Multi-media (hazardous waste, hazardous materials, wastewater, stormwater, etc.) compliance audits and regulatory compliance assessments
- Portfolio Management

SUMMARY OF EXPERIENCE

Possessing over 25+ years of industry experience, Ms. Osborne has prepared and collectively reviewed thousands of Transaction Screen Assessments, Phase I Environmental Site Assessments, and Phase II Subsurface Investigation Assessments. With an extensive background in regulatory compliance, permitting, site assessment, and auditing, Ms. Osborne has completed hundreds of environmental compliance audits for RCRA and non-RCRA generator and TSDF facilities; and assisted with environmental permitting and regulatory requirements for industry, including air quality permits, wastewater discharge permits, and hazardous materials handling and storage. Other relevant project experience pertains to the management and performance of Property Condition Assessments (PCAs), merger and acquisition audits for industrial and commercial facilities, and environmental due diligence portfolio management.